# COUNTY OF SANTA CRUZ PLANNING COMMISSION AGENDA

Planning Department – 701 Ocean Street – Santa Cruz, CA – (831) 454-2580



MEETING DATE: WEDNESDAY, APRIL 28, 2021 @ 9:30 A.M.

LOCATION: \*THIS IS A VIRTUAL PUBLIC HEARING\*

THERE WILL BE NO PHYSICAL LOCATION AVAILABLE FOR THIS HEARING, BUT ACCESS TO THE HEARING AND AN OPPORTUNITY TO COMMENT WILL BE PROVIDED. PLEASE FOLLOW THE INSTRUCTIONS THAT WILL BE POSTED ON THE PLANNING DEPARTMENT'S WEB PAGE AT WWW.SCCOPLANNING.COM.

FOR QUESTIONS REGARDING THE REMOTE HEARING PROCESS, PLEASE CONTACT MICHAEL LAM, ADMINISTRATIVE SUPPORT, AT 831-454-3371 OR MICHAEL.LAM@SANTACRUZCOUNTY.US

The meeting starts at 9:30 a.m. with the first item and proceeds through the items in consecutive order unless otherwise noted. Staff reports on permit applications are available for review or purchase one week before the hearing by calling (831) 454-3371 or free on the web at www.sccoplanning.com under the Agendas link. All items are subject to continuance. No notices of continued or rescheduled hearing dates are mailed. Please contact the project planner for further information on specific applications.

- 1. Roll Call: Commissioner Lazenby (Chair), Commissioner Gordin (Vice Chair), Commissioner Shaffer Freitas, Commissioner Shepherd, Commissioner Dann
- 2. Additions and Corrections to Agenda
- 3. Declaration of Ex Parte Communications
- **4. Oral Communications** Planning Commission will hear brief (2-minute maximum) statements regarding items not on this agenda.

#### **Scheduled Items**

## 5. Approval of Minutes

To approve the minutes of the April 14, 2021 Planning Commission meeting as submitted by the Planning Department.

6. Public hearing to review and provide recommendation to the Board of Supervisors on proposed updates to the Park Dedication and Public Access Requirements section of County Code as part of updates to the County policies related to park land dedication or in-lieu fees and an associated CEQA Notice of Exemption. The recommended updates are intended to make these policies consistent with Sections 66477 and 66000 – 66008 of the California Government Code and County General Plan/Local Coastal Program policies related to park acreage provision including Objectives 7.2, 7.3, and 7.4. Amendments to Sections 13.030.050, 15.01 and 15.05 are coastal implementing and will require Coastal Commission certification after County adoption.

SUPERVISORIAL DISTRICT: County-Wide

PROJECT PLANNER: Will Fourt, (831) 454-7910

EMAIL: Will.Fourt@santacruzcounty.us

## Regular Agenda Items

- 7. Planning Director's Report
- 8. Report on Upcoming Meeting Dates and Agendas
- 9. County Counsel's Report

## **Appeal Information**

Denial or approval of any permit by the Planning Commission is appealable to the Board of Supervisors. The appeal must be filed with the required appeal fee within 14 calendar days of action by the Planning Commission. To file an appeal you must write a letter to the Board of Supervisors and include the appeal fee. For more information on appeals, please contact the project planner.

**Note regarding Public hearing items:** If any person challenges an action taken on the foregoing matter(s) in court, they may be limited to raising only those issues raised at the public hearing described in this notice or in written correspondence delivered to the Planning Commission at or prior to the public hearing.

The County of Santa Cruz does not discriminate on the basis of disability, and no person shall, by reason of a disability, be denied the benefits of its services, programs, or activities. If you are a person with a disability, including a communication disability, and you require special assistance in order to participate in the Planning Commission meeting, please contact the ADA Coordinator at 454-3137 (TTD/ TTY call 711) at least 72 hours in advance of the meeting to discuss your accessibility needs. People with disabilities may request a copy of the agenda in an alternative format.



## County of Santa Cruz

## **DEPARTMENT OF PARKS, OPEN SPACE & CULTURAL SERVICES**

979 17<sup>TH</sup> AVENUE, SANTA CRUZ, CA 95062 (831) 454-7901 FAX: (831) 454-7940 TDD: (831) 454-7978

JEFF GAFFNEY DIRECTOR

Planning Commission County of Santa Cruz 701 Ocean Street Santa Cruz CA 95060

Meeting Date: April 28, 2021

Agenda Item: #6

Subject: Public hearing to review and provide recommendation to Board of Supervisors regarding: proposed updates to the Park Dedication and Public Access Requirements section of County Code as part of updates to the County policies related to park land dedication or in-lieu fees and an associated CEQA Notice of Exemption. The recommended updates are intended to make these policies consistent with Sections 66477 and 66000 – 66008 of the California Government Code and County General Plan/Local Coastal Program policies related to park acreage provision including Objectives 7.2, 7.3, and 7.4. Amendments to Sections 13.030.050, 15.01 and 15.05 are coastal implementing and will require Coastal Commission certification after County adoption.

## **Recommended Action(s):**

- Conduct a public hearing to review proposed Local Coastal Program amendments to County Code, with associated CEQA Notice of Exemption, that would:
  - Move the existing Trail and Coastal Access Dedication section from the Park Dedication and Public Access Requirements Chapter 15.01, with minor changes, to a new standalone Chapter 15.05,
  - b. Amend remaining portions of Chapter 15.01 for consistency with state law and the County General Plan, and
  - c. Amend Section 13.03.050 to add the new Chapter 15.05 to the Local Coastal Program implementing ordinances.
- Adopt the attached resolution (Exhibit A) recommending that the Board of Supervisors:
  - a. Direct staff to file the California Environmental Quality Act (CEQA) Notice of Exemption (Exhibit B) with the Clerk of the Board;

- Adopt the ordinance (Exhibit C) making Local Coastal Program amendments to County Code regarding the Park Dedication and Public Access Requirements; and
- c. Direct staff to submit the Local Coastal Plan amendments to the California Coastal Commission for certification.

## **Executive Summary**

The Parks Department recommends updates to the Park Dedication and Public Access Requirements section of County Code as part of updates to the County policies related to park land dedication or in-lieu fees. The recommended updates are intended to make these policies consistent with Sections 66477 and 66000 – 66008 of the California Government Code and County General Plan/Local Coastal Program policies related to park acreage provision including Objectives 7.2, 7.3, and 7.4.

## **Background: Planning Commission Action**

The County has required dedication of new parkland and/or payment of park in-lieu fees for new residential development since 1973, similar to other jurisdictions throughout California. These Park Dedication Fees are intended to allow the County Park system to grow proportionally to the increase in demand for park facilities created by new development. Park Dedication Fee requirements are codified in County Code Chapter 15.01 and are an implementing ordinance for the County's Local Coastal Program. Chapter 15.01 also includes policies related to trail and beach access dedication, which are not part of the park dedication policies.

The County Parks Department recommends updates to the County's park dedication and in-lieu fees to better and more equitably provide additional park amenities along with new development.

On February 8, 2021, the County Parks and Recreation Commission reviewed and approved recommendations to the Board of Supervisors related to the park dedication and park impact fee policies, including the updates included in Exhibit C. The updates in Exhibit C include some additional minor edits from the version recommended by the Parks and Recreation Commission, for consistency with other County policies, described in the Analysis section.

The proposed amendments include the portions being reviewed by the Planning Commission and subject of the proposed Planning Commission Resolution in Exhibit A, which are among other updates that do not require Planning Commission review. The updates included in Exhibit A for Planning Commission review are only those that relate to updates to the County's Local Coastal Program only, as County Code Section 13.03.080 requires the Planning Commission to hold a hearing for updates to the Local Coastal Program (LCP).

## **Background: Additional Context**

The following information provides background to the overall park dedication and impact fee updates that was presented to the Parks and Recreation Commission on February 8, 2021, and will be presented to the Board of Supervisors with the Resolution included in Exhibit C along with related proposed amendments to the Unified Fee Schedule. This information provides context but is not directly germane to the action the Planning Commission in adopting the resolution included in Exhibit A.

There are two sections of California Code related to parkland dedication or in-lieu fees and park and recreation development impact fees:

- 1. The Quimby Act (Section 66477 of the California Government Code) requires residential projects that require approval of a tentative map or parcel map to either dedicate land, pay a fee in lieu of dedication, or both. The fees may be used to develop new or rehabilitate existing neighborhood or community parks or recreational facilities within the neighborhood that serves the project.
- 2. The Mitigation Fee Act (Section 66000 66008 of the California Government Code) permits local jurisdictions to adopt parks and recreation development impact fees on new development to fund the associated, additional costs of providing parks and recreation capital facilities.

The County's current Park Dedication Fee program is based on the provisions of the Quimby Act. Parkland dedication in-lieu fees are based on the cost of acquiring new parkland and developing park facilities, based on the market value of comparable land sales and park facility construction costs. As the market conditions fluctuate and the cost of acquiring parkland and construction change over the years, fees should be updated periodically to reflect this increase in costs. The structure and rates of the current Park Dedication Fees were last updated on June 25, 1998, by Board adoption of Resolution 301-98 revising the Unified Fee Schedule.

Park Dedication Fees are currently applied per residential bedroom in original developments and later additions, with a separate fee per bedroom for multi-family units and single-family units. Current fees, and a comparison to neighboring jurisdictions, are shown in the table below.

	Fees	Fee for average single family home (3 bedrooms or 2,375 sq ft)	Year fee last updated
Santa Cruz County	Zone 1: \$1,000 per single-family bedroom, \$750 per multi-family bedroom; Zone 2: \$800 per single-family bedroom, \$600 per multi-family bedroom; Zone 3: \$578 per single-family bedroom, \$434 per multi-family bedroom	\$2,400	1998
City of Santa Cruz	\$3.00 per square foot of each unit.	\$7,125	1994
City of Watsonville	\$1,500 per bedroom for 1-2 bedroom unit; \$1,667 per bedroom for 3-bedroom unit; \$1,875 per bedroom for 4-bedroom unit; \$0.50 per square foot for commercial and industrial	\$5,001	2008
City of Scotts Valley	R-MT-5 (mountain) - \$10,978/unit R-R-2.5 (rural) - \$10,978/ unit R-1-40(estate) - \$10,978/ unit R-1-20 (low density) - \$10,978/ unit R-1-10 (sf, detached) - \$10,978/ unit R-1-10 (sf, attached) - \$8,494/ unit R-M-6/R-M-8 (MF) - \$8,547/ unit R-H MF - \$5,487/ unit Mobile Homes and 2nd DU - \$5,706/ unit	\$10,794	2020
City of Capitola	No fee	-	-

Currently, fees are collected, accounted and disbursed within each of nineteen Park Dedication Districts, which cover the entire unincorporated County and include the County's fifteen Planning Areas, plus the four independent recreation and park districts in the County. There are also three fee "zones," which are groups of Park Dedication Districts which had similar land values at the time they began being used in 1982.

Park Dedication Fees are used to develop new or rehabilitate existing park and recreation facilities to serve new development and growth in the County. The Capital Improvement Program 2020-2021 identifies \$94,270,400 in unfunded identified parks projects that could serve increased population and park demand resulting in growth from new development.

As the County grows, the provision of adequate parks and green space in the community is crucial as parks provide a variety of community benefits. Parks provide opportunities for people of all ages to come together across economic and cultural divides, enjoy cultural offerings, and experience the outdoors. Parks support greater mental and physical health by providing community activities, relief from stress, and opportunities to be physically active. Parks and open space can also support functional ecosystems, biodiversity, and environmental health. In this community our parks, beaches, open spaces, arts and cultural offerings and recreational opportunities are an important part of the local economy and why people love to live, visit, and do business in Santa Cruz County.

Parks and recreational opportunities are an important contributor to quality of life, or what makes a particular community a "great place to live." According to the Gallup-Healthways Well-Being Index, Santa Cruz County was the community with the highest overall well-being in California, and the second highest in the Country in 2015-2016. Two of the five criteria for this study directly relate to the provision of public parks and programs and access to outdoors community spaces. Quality of life is a primary motivator for why people want to live, work and visit a particular place.

## **Analysis: Planning Commission Action**

The updates included in Exhibit A seek to address the following issues.

## Park Acreage Standard

The County's General Plan and Local Coast Program (General Plan) include policies to provide a variety of parks types, including neighborhood, community, rural and regional parks/recreation facilities. The General Plan includes specific standards for neighborhood, community and rural park classifications, , including a standard of providing5-6 acres of parkland per 1,000 people in all parts of the unincorporated County in a combination of neighborhood, rural and community parks. County General Plan/Local Coastal Program policies related to park acreage provision include the following:

- Objective 7.2 Neighborhood Parks: "To provide neighborhood parks, at a standard of 3 net usable acres per 1000 population... in the urban portion of the County"
- Objective 7.3 Community Parks and Recreation facilities: "To provide community recreation facilities as a standard of 2-3 net usable acres per 1,000 population... in the urban areas"
- Objective 7.4 Rural Recreation: "To provide recreational facilities at a standard of 5-6 net usable acres per 1,000 persons... for extended rural areas"

The recommended update is based on the standard of providing 5 acres per 1,000 new service population, which is the minimum standard for both urban and rural parts of the County based on General Plan/Local Coastal Program Objectives 7.2, 7.3, 7.4.

Currently, County Code Section 15.01.070 establishes a previous standard of 3 acres per 1,000 people, which is not consistent with the current General Plan. Revisions to this section of Code to make it consistent with the General Plan and to establish a standard of providing 5 acres of parkland per 1,000 service population.

Parkland Dedication In-Lieu Fees and Parks and Recreation Development Impact Fees
The current Park Dedication Fee ordinance is for both acquisition of parkland and for
development of new park facilities on parkland. In compliance with both the Mitigation
Fee Act, and the Quimby Act, the recommended fee update includes two separate
types of fees:

- 1. In-Lieu Fees: for residential subdivision projects that do not dedicate parkland, fees are in lieu of dedicating parkland under the Quimby Act.
- Impact Fees: for residential and non-residential development projects, impact fees are to fund associated additional costs of providing additional parks and recreation facilities under the Mitigation Fee Act.

The ordinance updates in Exhibit C include the clarification of the in-lieu fees, codified in the proposed amendments to Chapter 15.01 and consistent with the Quimby Act, as distinct from park impact fees. Park impact fees are also proposed be added to County Code in a separate chapter 15.03, but are not subject to review by the Planning Commission as the County's impact fees are not an implementing ordinance of the Local Coastal Program, and so are not part of the Planning Commission's proposed Resolution included in Exhibit A. The proposed amendments to the Unified Fee Schedule will also include distinct and separate fees to implement Chapter 15.01 (Parkland In-Lieu Fees) and to implement Chapter 15.03 (Park Impact Fees). The proposed Unified Fee Schedule amendments are not subject to Planning Commission review and are not included in the proposed Resolution in Exhibit A.

For consistency and clarity, the proposed changes to Chapter 15.01 apply only to sections related to parkland dedication and in-lieu fees. Other portions of existing Chapter 15.01 are related to Trail and Coastal Access Dedication, Standards, and Review. These sections are proposed to be moved to new Chapter 15.05, which includes minor edits to make these sections consistently read as a stand-alone chapter and to be consistent with coastal policies, as proposed by California Coastal Commission staff.

## Subsequent Edits Since Parks Commission Approval

The following minor edits to the proposed ordinance amendments, included in Exhibit C, are the only changes from the ordinance update that was recommended for approval by the Parks Commission. These minor edits are included to improve consistency with other County policies based on review by County Planning staff and staff from the California Coastal Commission:

- An amendment to section 13.03.050 is included to recognize new 15.05 as an implementing ordinance of the LCP.
- The LCP amendment section (15.01.030) is included in Chapter 15.01 since it is

an implementing ordinance of the LCP.

- The LCP Conformance section (existing 15.01.050, proposed 15.01.040) is included in Chapter 15.01.
- A "definitions" section has been added to 15.05 (proposed 15.05.020) consistent with existing 15.01.040.
- An LCP conformance section has been added to Chapter 15.05 (proposed 15.05.040) to be consistent with existing 15.01.050.
- The term "beach access" has been changed to "coastal access" throughout proposed 15.05 to be more consistent with the intent of the policies of this chapter, the LCP, and the Coastal Act.
- The minimum shoreline access easement width specified in proposed 15.05.060.A.1.a is changed from 5 feet to 10 feet, because a 5-foot width easement is not adequate to provide trail access in any circumstances with current development standards.

Additionally, the following minor changes relate to proposed Chapter 15.03, which is not an LCP-implementing ordinance, and these changes are not part of the Planning Commission's review or recommendation:

- Exemptions to impact fees for affordable housing are expanded to include deedrestricted units in mixed projects (15.03.050 A).
- Clarification to how exemptions apply to impact fees for projects with issued building permits is added (15.03.050 D).
- A hardship clause is added for timing of payment for impact fees (15.030.080 B).

## **Analysis: Additional Context**

The following sections provide additional information related to the overall park dedication and impact fee updates that was presented to the Parks and Recreation Commission on February 8, 2020, and will be presented to the Board of Supervisors with the Resolution included in Exhibit C, along with proposed amendments to the Unified Fee Schedule and the proposed addition of Chapter 15.03 related to Park Impact Fees. These additional updates include measures to address the following additional issues, which are not directly related to the updates included in the Resolution proposed for Planning Commission adoption in Exhibit A.

#### Fees by District and Zone

The County Parks system works as a network of parks that are used by all residents, workers and visitors in the County. According to a park user intercept survey (see attached Fee Study) 87 percent of park visitors surveyed lived, worked or were staying somewhere in Santa Cruz County. However, 69 percent did not live, work or stay in the same Park Dedication District as the park they were visiting. Survey data demonstrate that each County Park serves more than the Park Dedication District where it is located, and park visitors frequent parks throughout the County.

Page 8

Grouping fees by nineteen districts results in less efficient and effective use of park impact fee revenues for parks projects than would result if revenues were combined for the entire unincorporated County, excluding the four recreation districts. Currently, fee balances in each district often remain small enough that they are not sufficient to fund a new park or improvement. There may not be an opportunity to fund a new park in a given district. A park in another district may benefit that district but funds are restricted unnecessarily and cannot be used to the benefit of that district.

County General Plan/LCP Objective 7.1B calls for an equitable distribution of park facilities throughout the County, and this issue is a primary objective of the Parks Department. The existing policy of grouping fees into 19 distinct districts works against this objective in practice, because grouping fees this way makes the balance too small in most districts to be applied to an effective park project, and so opportunities to fund park facilities in the areas most in need of park facilities are inhibited by this practice. Additionally, designation of these funds to the application of a specific park project requires board approval. Whether or not they are grouped by Park Dedication District, the Board has the authority to designate these funds to specific park projects and will consider the equitable distribution of funds. The proposed ordinance amendments also require annual reports to the Board of Supervisors on income and expenditures of both parkland dedication in-lieu fees and park impact fees.

Further, having differing fee amounts set by zone creates an inequitable application of park fees. Currently, Park Dedication Fees for each district are calculated according to which "zone" the District belongs. Districts and zones were established by the Board of Supervisors in the Unified Fee Schedule. They have been grouped by different boundaries over the years, are administrative and established for accounting purposes only, and are not a requirement of the underlying County Ordinance or enabling State statute. In practice, the differing fees in differing "zones" reflect differences in land values that are related to average parcel size when they were created in 1982. Areas that had larger parcels had lower per square foot land values than areas with smaller parcels. These areas may have higher home values and at the same time have lower Park Dedication Fees, which has created inequity in how fees are applied. For example, the current Park Dedication fees for the Aptos Hills is \$578 per bedroom for single family, while in Pajaro Valley it is \$1,000 per bedroom. At the same time, parts of the Aptos Hills District have a median income of \$161,875, while parts of the Pajaro Valley District have a median income of \$57,553.1 Further, since the park system works as a countywide network across districts, the impact fee system should reflect the average costs associated with acquiring and developing parkland throughout the unincorporated county, rather than where the residence is located.

For these reasons, restricting Park Dedication Fees to be disbursed only within the same Park Dedication District is unnecessarily limiting the ability of the Parks Department to invest in the parks that most need it and to respond to opportunities for

<sup>1</sup> California State Parks, Community FactFinder Report, accessed at https://www.parksforcalifornia.org/communities on January 7, 2021.

expanding park facilities in all areas throughout the unincorporated County. The recommended fee update includes one fee schedule that would be applied throughout the unincorporated County, and would be collected, accounted or disbursed throughout the unincorporated County, excluding the four recreation districts. Fees within each of the four recreation districts will continue to be collected by the County and disbursed to that recreation district.

## Fees for Visitor, Commercial and Industrial Development

Currently, Park Dedication Fees are charged to new residential and hotel development at the same rate, but are not collected on new commercial, retail, office, industrial or R&D development. According to the park user intercept survey completed by staff (see Appendix B to attached Exhibit E), people who work in Santa Cruz County use the County Parks system a similar amount as residents (1.1 times as much), and people staying in visitor accommodation use the County Parks 3.8 times as much as residents. As such, new development that increases the number of employees in the County, or the number of visitors staying in the County, will increase the demand for County Parks facilities. For this reason, the recommended ordinance revision includes changes to allow fees for nonresidential development, and the recommended fee update includes separate fees for commercial and office, industrial and R&D, and hotel development. Park Impact Fees for nonresidential development are based on average square foot per employee estimates per the calculations outlined in the Parkland Dedication In-Lieu Fee and Parks and Recreation Development Impact Fee Study (Fee Study).

## Affordable Housing and Accessory Dwelling Unit Exceptions

Currently, park impact fees are not charged on deed-restricted affordable housing projects, to incentivize the development of much-needed affordable housing. The revised ordinance expands the affordable housing exception to include exemptions for deed-restricted affordable units that are part of mixed development projects, to further incentivize the provision of affordable housing units in mixed projects. Additionally, accessory dwelling units smaller than 750 square feet will continue to be exempt from park impact fees.

#### Fees by Square Foot

Currently, in-lieu fees are calculated per new additional bedroom for residential structures. However, the County's Housing Advisory Commission (HAC) made the recommendation on May 2, 2018 that impact fee structures be modified to charge by square foot rather than per bedroom. The County's Child Care Fee is applied by square foot rather than by bedroom or unit. This is consistent with the State HCD recommendation in order to provide incentives for building smaller units to improve market affordability. Appling fees by square foot would also increase equity because development of smaller homes would result in lower fees than development of larger homes. For these reasons, the impact fees in the recommended fee update are calculated by square footage rather than by unit or bedroom.

## Accounting Consolidation and Loans

After the creation of one Park Dedication Fund for the unincorporated County, park impact fees collected in the unincorporated County, excluding the four recreation districts, would all be deposited into that one Fund. Existing fund balances in each of the 15 Park Dedication Funds by district will be combined into the one countywide Park Dedication Fund. Funds already designated for a particular Parks project by the Board of Supervisors will remain designated to that project.

Because of the misalignment between overall park system needs and the division of capital project acquisition and development funds into 15 separate funds, funds in one district fund have occasionally been loaned to another district fund, in order to complete a certain project. Currently, there are two loans outstanding.

In fiscal year 2006/07, \$150,000 was loaned from Skyline Park Dedication Fund to San Lorenzo Valley Park Dedication Fund for Highland Park Improvements. As part of the transition to one Park Dedication Fund in the unincorporated County, the existing loan between park dedication districts will be forgiven with no net change to the combined park dedication fund balance.

The other outstanding loan is also related to the San Lorenzo Valley Park Dedication Fund for the purchase of Quail Hollow Ranch County Park. In 1987, the County bought two regional parks, Quail Hollow Ranch and Polo Grounds, with bond funds. Each Park Dedication Fund was assigned a portion of the bond debt to pay back, based on the number of residential units per Park Dedication District. The bond debt has been paid. However, the San Lorenzo Valley Park Dedication Fund was unable to meet this debt obligation and began borrowing from the CERTS Reserve Fund to pay it. This created a debt owed by the San Lorenzo Valley Park Dedication Fund to the CERTS Reserve Fund. In 2015/16, the Board directed that General Fund monies be used to repay the debt to the CERTS Reserve Fund, with the result that the debt of the San Lorenzo Valley Park Dedication Fund is now owed to the General Fund. The current principal debt amount will be \$4,448,904 as of June 30, 2021. Annual repayment amounts have fluctuated, dependent on the amount of park impact fees collected in San Lorenzo Valley Park Dedication District each year. The existing loan from the General Fund to the San Lorenzo Valley Park Dedication fund will be repaid through a repayment plan. using park dedication fee revenue, over the next 20 years, resulting in an annual payment of \$22,445.20 to the General Fund.

#### Fee Rates

The maximum supported fees in the Park Dedication In-Lieu Fee and Parks and Recreation Development Impact Fee Study (Fee Study) represent the fees that would be adequate to provide the current park service standard with the current costs of acquiring and developing park land. However, these maximum supported fees are substantially higher than the current fees, which have not been increased since 1998, and would be a large increase if adopted in a single year. For example, the maximum fee supported fee according to the Fee Study for a new three-bedroom residence of average size of 2,375 sq ft would be \$9.05 per square foot or a total of \$21,493.75,

while the current fee if located in Zone 1 would be \$3,000. This would be an increase \$18,493.75 or over seven times the existing rates.

To avoid a large fee increase, the proposed new fees are a more incremental increase of approximately 25 percent above the equivalent of the existing fees, on average. Non-residential fees are proposed to be set at no more than 25 percent of the maximum recommended fee in the Fee Study. Fees have been added for projects that do dedicate parkland, based on the cost of developing parkland, at the same percentage of the maximum fee as projects that do not dedicate parkland. The fee zones have been eliminated and the proposed fees are by square foot rather than bedroom. For these reasons, the proposed fees cannot be directly compared to existing fees in all cases and may represent more or less of an increase in some situations and a decrease in some situations.

The Park In-Lieu and Impact fee schedule must also be updated regularly to match inflation and resulting rising costs of acquiring parkland and developing park facilities. Since fees have not been updated since 1998, when inflation is taken into account, they are essentially lower now than they were in 1998 when they were last updated. As the cost of both land and park construction is likely to continue to increase, the Park fee schedule in the Unified Fee Schedule should also be increased annually based on the calculated construction cost index, such as the Engineering News Record. Furthermore, land acquisition costs, which are an important component of the total fee, and actual facility construction costs should be reviewed by the County at least every five years.

#### **Environmental Review**

Amendments to the County's park dedication ordinance are exempt from the California Environmental Quality Act (CEQA) review per two categorical exemptions: 15307 and 15308. First, 15307 exempts actions by regulatory agencies for protection of natural resources. Second, 15308 exempts actions by regulatory agencies for protection of the environment. The proposed amendments involve updates to ensure adequate provision park land and park amenities, which together with several other County policies, will serve to protect both natural resources and the environment.

## **Local Coastal Program Consistency**

The proposed amendments will require a Local Coastal Program Amendment because SCCC existing Chapter 15.01, the proposed Chapter 15.05, and existing Section 13.03.050 are implementing ordinances of the Santa Cruz County Local Coastal Program. The amendments will therefore require review and certification by the Coastal Commission as an Local Coastal Program Amendment subsequent to approval by the Board of Supervisors. The proposed amendments will not result in any loss of coastal access or coastal visitor accommodations, nor will they result in any negative impacts to public viewsheds within the Coastal Zone. The amendments eliminate inconsistencies with the General Plan/Local Coastal Program programs and objectives and the current County Code sections as outlined in the Analysis section.

## **Strategic Plan**

The proposed amendments advance the following strategic plan elements:

- 2B Community Development
- 4A Outdoor Experience
- 5B Community Vitality
- 6C County Infrastructure
- 6D Continuous Improvement

## **Exhibits:**

- A) Proposed Resolution
- B) CEQA Notice of Exemption
- C) Proposed Ordinance clean
- D) Proposed Ordinance strikethrough/underline
- E) Parkland Dedication In-Lieu Fee and Parks and Recreation Development Impact Fee Study

## BEFORE THE PLANNING COMMISSION OF THE COUNTY OF SANTA CRUZ, STATE OF CALIFORNIA

RESOLUTION NO.	
KESOLUTION NO.	

On the motion of Commissioner duly seconded by Commissioner the following Resolution is adopted:

A RESOLUTION OF THE PLANNING COMMISSION OF THE COUNTY OF SANTA CRUZ RECOMMENDING ADOPTION OF PROPOSED AMENDMENTS AND ADDITIONS TO THE SANTA CRUZ COUNTY CODE REGARDING PARKLAND DEDICATION, INLIEU FEES, AND TRAIL AND COASTAL ACCESS DEDICATION, DETERMINING THAT SAID AMENDMENTS AND ADDITIONS ARE CONSISTENT WITH THE GENERAL PLAN AND LOCAL COASTAL PROGRAM, AND RECOMMENDING THAT A NOTICE OF EXEMPTION BE FILED AND THAT STAFF SUBMIT THE LOCAL COASTAL PROGRAM AMENDMENTS TO THE CALIFORNIA COASTAL COMMISSION FOR CERTIFICATION

WHEREAS, the County of Santa Cruz ("County") has maintained a parkland dedication ordinance since 1973; and

WHEREAS, in 1965, the California State Legislature passed legislation to introduce Government Code Section 66477 (the Quimby Act), permitting jurisdictions to impose a requirement on developers to dedicate land and/or pay a fee in lieu of dedication for neighborhood or community park improvements; and

WHEREAS, in 1987, the Legislature introduced Government Code Sections 66000–66008, permitting jurisdictions to adopt parks and recreation development impact fees on new development to fund the associated, additional costs of providing parks and recreation capital facilities; and

WHEREAS, the County proposes to amend Santa Cruz County Code ("SCCC" or "County Code") Chapter 15.01 and Section 13.03.050 and add Chapters 15.03 and 15.05 to bring the County Code into compliance with Government Code Sections 66477 and 66000–66008, update the County's park dedication and in-lieu fees, and adopt parks and recreation development impact fees; and

WHEREAS, SCCC Chapter 15.01, Section 13.03.050, and the proposed new Chapter 15.05 are Local Coastal Program implementing ordinances; and

WHEREAS, the Planning Commission has reviewed the County's proposed County Code amendments and additions and finds that they are necessary to maintain compliance with state law, they are consistent with all elements of the County's General Plan and Local Coastal Program, and they comply with the California Coastal Act; and

WHEREAS, the adoption of these amendments and additions is not a "project" within the meaning of the California Environmental Quality Act ("CEQA") because it involves organizational or administrative activities of the County that will not result in direct or indirect physical changes in the environment under CEQA Guidelines section 15378(b)(5). Further, insofar as the proposed changes to the County Code are amendments to the Local Coastal Program Implementation Plan, the application of the proposed amendments in the coastal zone is statutorily exempt from CEQA review pursuant to CEQA Guidelines Section 15265 and the California Public Resources Code Section 21089.9;

NOW, THEREFORE, BE IT RESOLVED that the Planning Commission of the County of Santa Cruz hereby finds and determines that the foregoing recitals are adopted as findings as though set forth within the body of this resolution.

BE IT FURTHER RESOLVED that the Planning Commission recommends that proposed amendments to Santa Cruz County Code Chapter 15.01 and Section 13.03.050 and the addition of Chapter 15.05, as presented on this date, be adopted by the Board of Supervisors.

BE IT FURTHER RESOLVED that the Planning Commission determines that the proposed amendments and additions to the Santa Cruz County Code are consistent with the County General Plan and Local Coastal Program.

BE IT FURTHER RESOLVED that the Planning Commission recommends that the Board of Supervisors confirm that a Notice of Exemption is appropriate under the California Environmental Quality Act and direct staff to file a Notice of Exemption with the Clerk of the Board.

BE IT FURTHER RESOLVED that the Planning Commission recommends that the Board of Supervisors direct staff to submit the Local Coastal Program amendments to the California Coastal Commission for certification.

		ing Commission of the County of Santa Cruz, 2021 by the following vote:
AYES:	COMMISSIONERS:	
NOES:	COMMISSIONERS:	
ABSENT:	COMMISSIONERS:	
ABSTAIN:	COMMISSIONERS:	
Chairperson		
ATTEST:		
S	Secretary	
APPROVED A	AS TO FORM:	
ASSISTANT C	OUNTY COUNSEL	
Planni	y Counsel ng Department Department	



## County of Santa Cruz

#### PLANNING DEPARTMENT

701 OCEAN STREET, 4<sup>TH</sup> FLOOR, SANTA CRUZ, CA 95060 (831) 454-2580 FAX: (831) 454-2131 TDD: (831) 454-2123

#### KATHLEEN MOLLOY, PLANNING DIRECTOR

www.sccoplanning.com

## NOTICE OF EXEMPTION

**To:** Clerk of the Board Attn: Stephanie Cabrera 701 Ocean Street, Room 500 Santa Cruz, CA 95060

Project Name: Updates to County Code Sections Related to Parkland Dedication, In-Lieu Fees, Park

Impact Fees, and Trail and Coastal Access Dedication

Project Location: Countywide

Assessor Parcel No.: N/A

Project Applicant: County of Santa Cruz Parks Department

Project Description: The County is updating the Park Dedication and Public Access Requirements section of

County Code, including amendments to Chapters 15.01 and Section 13.3.050 and the additions of Chapters 15.03 and 15.05, to make these policies consistent with Sections 66477 and 66000–66008 of the California Government Code and County General Plan/Local Coastal Program policies related to park acreage provision including Objectives

7.2, 7.3, and 7.4.

Agency

**Approving Project:** County of Santa Cruz Board of Supervisors

County Contact: Will Fourt Telephone No. 831-454-7910

Date Completed: April 21, 2021

This is to advise that the County of Santa Cruz <u>Board of Supervisors</u> has approved the above described project on \_\_\_\_\_ (date) and found the project to be exempt from CEQA under the

following criteria:

Exempt status: (check one)

X	The proposed	l activity is no	t a project under	· CEQA Guidel	ines Section 15378.
---	--------------	------------------	-------------------	---------------	---------------------

- The proposed activity is not subject to CEQA as specified under CEQA Guidelines Section 15060 (c).
- The proposed activity is exempt from CEQA as specified under CEQA Guidelines Section 15061(b)(3).
- Ministerial Project involving only the use of fixed standards or objective measurements without personal iudament.

Statutory Exemption other than a Ministerial Project (CEQA Guidelines Section 15260 to 15285).

Specify type:

□ Categorical Exemption

#### Reasons why the project is exempt:

The proposed action involves amendments and additions to County Code to increase adequacy and equity in the provision of parkland and park amenities throughout the County. The adoption of these amendments and additions is not a "project" within the meaning of the California Environmental Quality Act ("CEQA") because it involves organizational or administrative activities of the County that will not result in direct or indirect physical changes in the environment under CEQA Guidelines section 15378(b)(5). Further, insofar as the proposed changes to the County Code are amendments to the Local Coastal Program Implementation Plan, the application of the proposed amendments in the coastal zone is statutorily exempt from CEQA review pursuant to CEQA Guidelines Section 15265 and the California Public Resources Code Section 21089.9.

Signature:	Date:	Title: Environmental Coordinator

ORDINANCE NO.
---------------

ORDINANCE AMENDING SECTION 13.030.050 AND CHAPTER 15.01, AND CREATING CHAPTERS 15.03 AND 15.05 IN THE SANTA CRUZ COUNTY CODE TO REVISE THE METHODS FOR CALCULATING PARK LAND DEDICATION OR IN-LIEU FEES, CREATE PARKS AND RECREATION IMPACT FEES, AND ADJUST REPORTING AND TRUST ADMINISTRATION REQUIREMENTS

The Board of Supervisors of Santa Cruz County hereby finds and declares the following:

WHEREAS, the Board has determined that it is appropriate to amend Section 13.03.050 and Chapter 15.01 of the County Code and to add Chapters 15.03 and 15.05 to revise the methods for calculating park land dedication or in-lieu fees, create parks and recreation impact fees, adjust reporting and trust administration requirements, and make miscellaneous changes to the organization and wording of Chapter 15.01;

NOW THEREFORE the Board of Supervisors of the County of Santa Cruz ordains as follows:

#### **SECTION I**

Sections 13.03.050 of the Santa Cruz County Code is hereby amended to read as follows:

#### 13.03.050 Local Coastal Program adoption.

- (A) Program Adoption. The Planning Department shall prepare, the Planning Commission shall review, develop and recommend, and the Board of Supervisors shall adopt a Local Coastal Program for the Coastal Zone of the County in fulfillment of the requirements of the California Coastal Act (California Public Resources Code Section 30000 et seq.).
- (B) Program Components. The Santa Cruz County Local Coastal Program shall consist of the following components:
  - (1) The land use plan consisting of the policy text and the adopted land use, resource, constraint and shoreline access maps and charts. The land use plan, including all adopted tables, maps and definitions, shall be adopted as an element of the County General Plan and become an integral part thereof pursuant to Chapter 13.01 SCCC. The land use plan policies and maps shall take precedence over any previously adopted for the Coastal Zone portion of the County.
  - (2) The implementing ordinances consisting of the following County Code chapters:

```
Chapter 7.38 SCCC Sewage Disposal
```

Chapter 7.70 SCCC Water Wells

Chapter 7.73 SCCC Individual Water Systems

Chapter 7.78 SCCC Preservation of Monterey Bay and Coastal Water

Quality: Regulation of Wastewater Discharge

Chapter 12.01 SCCC Building Permit Regulations

Chapter 12.06 SCCC Demolition or Conversion of Residential Structures

Chapter 13.01 SCCC General Plan Administration

Chapter 13.02 SCCC Specific Plan Administration

Chapter 13.03 SCCC Local Coastal Program Administration

Chapter 13.10 SCCC Zoning Regulations

Chapter 13.11 SCCC Site, Architectural and Landscape Design Review

Chapter 13.14 SCCC Rural Residential Density Determinations

```
Chapter 13.20 SCCC Coastal Zone Regulations
Chapter 13.36 SCCC Development Agreement
Chapter 14.02 SCCC Condominium and Townhouse Conversion Regulations
Chapter 15.01 SCCC Park Dedication and Public Access Requirements
Chapter 15.05 SCCC Trail and Coastal Access Dedication, Standards and
                    Review
Chapter <u>15.10</u> SCCC Roadway and Roadside Improvements
Chapter <u>16.10</u> SCCC Geologic Hazards
Chapter 16.20 SCCC Grading Regulations
Chapter 16.22 SCCC Erosion Control
Chapter 16.30 SCCC Riparian Corridor and Wetlands Protection
Chapter 16.32 SCCC Sensitive Habitat Protection
Chapter 16.34 SCCC Significant Trees Protection
Chapter <u>16.40</u> SCCC Native American Cultural Sites
Chapter 16.44 SCCC Paleontological Resource Protection
Chapter 16.50 SCCC Agricultural Land Preservation and Protection
Chapter 16.52 SCCC Timber Harvesting Regulations
Chapter 16.54 SCCC Mining Regulations
```

(3) Any specific plan affecting portions of the Coastal Zone as may be adopted by the County. [Ord. 4844 § 1, 2006; Ord. 4416 § 1, 1996; Ord. 4406 § 1, 1996; Ord. 4167 § 1, 1991; Ord. 4133 § 5, 1991; Ord. 4078 § 1, 1990; Ord. 3998 § 1, 1989; Ord. 3921 § 1, 1988; Ord. 3790 § 1, 1986;

Ord. 3631 § 1, 1985; Ord. 3325 § 1, 1982].

Chapter 18.10 SCCC Permit and Approval Procedures

Chapter 17.02 SCCC Urban Services Line and Rural Services Line

Chapter 17.04 SCCC Annual Population Growth Goal for Santa Cruz County

## **SECTION II**

Sections 15.01.010, 15.01.020, 15.01.030 15.01.040, 15.01.050, 15.01.060, 15.01.070, 15.01.080, 15.01.090, 15.01.100, and 15.01.110 of the Santa Cruz County Code are hereby amended and Sections 15.01.120, 15.01.130, 15.01.140, and 15.01.150 are added to read as follows:

## **CHAPTER 15.01**

## PARK LAND DEDICATION OR FEES IN LIEU THEREOF

Sections	
15.01.010	Purpose and Findings
15.01.020	Definitions
15.01.030	Amendment
15.01.040	Conformance with General Plan and Local Coastal Program
15.01.050	General Requirements
15.01.060	Formula for Dedication of Land
15.01.070	Park Dedication Standards
15.01.080	Park Site Review Process
15.01.090	Fees In Lieu of Land Dedication
15.01.100	Formula for Calculation of Fees in lieu of Land Dedication
15.01.110	Procedure for Land Dedication or In Lieu Fee Determination
15.01.120	Schedule for Land Dedication and Payment of In-Lieu Fee
15.01.130	Use of In-Lieu Fees
15.01.140	Exemptions
15.01.150	Change of Site

## 15.01.010 Purpose and Findings.

- (A) The purpose of this chapter is to implement the park and recreation policies of the General Plan and Local Coastal Program by providing for the orderly development of local park and recreation facilities to serve the residential communities of the County.
- (B) This chapter is adopted pursuant to the authority granted by Section 66477 of the Government Code of the State of California. The park and recreational facilities for which dedication of land and/or payment of a fee is required by this chapter are in accordance with the "Parks, Recreation and Public Facilities" element of the general plan of the county.
- (C) This chapter provides an important element in the County programs to provide neighborhood and community parks conveniently located and accessible to serve local urbanized neighborhoods and centers of rural settlement.

(Ord. No.
-----------

#### 15.01.020 **Definitions**

All terms used in this chapter shall be defined in the General Plan and Local Coastal Program.

(Ord.	NIA	١
(Olu.	INO.	,

#### 15.01.030 Amendment.

Any revision to this chapter which applies to the Coastal Zone shall be reviewed by the Executive Director of the California Coastal Commission to determine whether it constitutes an amendment to the Local Coastal Program.

When an ordinance revision constitutes an amendment to the Local Coastal Program, such revision shall be processed pursuant to the hearing and notification provisions of Chapter 13.03 SCCC and shall be subject to approval by the California Coastal Commission. [Ord. 3482 § 1, 1983; Ord. 3338 § 1, 1982].

### 15.01.040 Conformance with General Plan and Local Coastal Program.

The park, recreation, and public access facilities hereby required shall conform to the Santa Cruz County General Plan including its various elements, and the Local Coastal Program Land Use Plan, as adopted and amended at the time of decision on dedication or fees. [Ord. 3482]

§ 1, 1983; Ord. 3338 § 1, 1982; Ord. 3186 § 1, 1982; Ord. 3183 § 1, 1981; Ord. 3064, 1981; Ord. 2822, 1979; Ord. 2800, 1979; Ord. 2673, 1979; Ord. 2600, 1978; Ord. 2506, 1977; Ord. 2341, 1976; Ord. 1853, 1973].

#### 15.01.050 General Requirements

- (A) As a condition of approval of a tentative subdivision map, the subdivider shall be required to dedicate land, pay a fee in-lieu thereof, or both for community, neighborhood and rural park or recreational purposes at the time and according to the standards and formula contained in this chapter. The requirement shall be determined by the Planning Director or the board of supervisors, as appropriate.
- (B) The Santa Cruz County General Plan and Local Coastal Program establishes the following standards for functional parkland:
  - In urban areas: 3 acres of Neighborhood Parks and 2 to 3 acres of Community Parks per 1,000 residents;
  - In rural areas: 5 to 6 acres of Rural Park Land per 1,000 residents
- (C) Government code Section 66477 limits the ability of the county in approving a subdivision map to requiring dedication of land, payment of in-lieu fees, or a combination of both, to the amount necessary to provide three (3) acres of parkland per one thousand persons unless existing park area within the county exceeds that standard in which case a higher standard not to exceed five acres per on thousand persons bay be applied. Functional parkland within the County of Santa Cruz exceeds five acres per one thousand persons. Accordingly, the formula for dedication of land and the calculation of in-lieu fees set forth in this chapter shall be based on the standard of providing five acres of community/neighborhood parkland in urban areas and five acres of parkland in rural areas.

Ord. No.	'd. No. )
----------	-----------

#### 15.01.060 Formula for Dedication of Land.

(A) Where a park or recreation facility has been designated in or is consistent with policies and standards in the parks and recreation element of the General Plan of the County, and is to be located in whole or in part within the proposed subdivision to serve the immediate and future needs of the residents of the subdivision, the subdivider shall dedicate land for neighborhood/community parks in urban areas or rural parks in rural areas that is sufficient in size and topography to meet that purpose. (B) The amount of land per dwelling unit to be provided shall be determined pursuant to the following standards and formula:

$$A = 5 \times N/1,000$$

Where "A" is the park area required to be dedicated in acres and "N" is the average number of persons per household or unit according to the most recent available federal census or a census taken pursuant to Chapter 17 (commencing with Section 40200) of par 2 of Division 3 of Title 4." (California Government Code Section 66477).

As an example, based on the 2016 American Community Survey 1-year Estimates, the average household size per residential unit in the County is 2.48. Therefore, the dedication requirement is .0124 acres or 540 square feet of parkland per dwelling unit.

- (C) For purposes of this section, the number of proposed dwelling units shall be determined as follows: In areas zoned for one dwelling unit per lot or parcel, the number of dwelling units shall equal the number of parcels indicated on the tentative map. When all or part of the subdivision is located in an area zoned for multiple dwelling units per parcel, the number of dwelling units in the area so zoned shall equal the maximum number of dwelling units allowed under that zone.
- (D) For residential condominium projects, the number of dwelling units shall equal the number of condominium units indicated on the tentative map.
- (E) For planned Development Projects, the number of dwelling units shall equal the number of dwelling units indicated on the approved final development plan. The term "new dwelling unit" does not include dwelling units lawfully in place prior to the date on which the tentative map is approved.
- (F) Planned developments and real estate developments (as defined in Business and Professions Code Sections 11003 and 11003.1 and any successor provisions of the Business and Professions Code) which contain common open space areas usable for active recreation purposes may receive park dedication credit to the extent that this land exceeds the normal common open space requirements for such Development Projects, the land meets the County's standards for usable public community, neighborhood or rural parkland as determined in the sole discretion of the Parks Director, and if it is determined that such credit is in the best interests of the County.

#### 15.01.070 Park Dedication Standards

- (A) Lands to be dedicated as parkland shall be suitable, as determined in the sole discretion of the Parks Director in regard to location, topography, environmental characteristics and development potential as related to the intended use.
- (B) Lands to be dedicated as parkland shall be requirements in addition to, and not in lieu of, any setback or open space area required by the Zone District regulations.
- (C) Up to 25 percent of the land dedication requirement may be met by dedication of land within the 100-year floodplain if the County determines that (1) the site is appropriate as a park site under the provisions of SCCC 15.01.080, (2) that the land is suitable for park use, and (3) no permanent structures are required to be constructed thereon to use the land for its intended parkland purpose, excepting those described in subdivision (D) herein.
- (D) The dedicated land shall be delivered to the County as an improved parcel conforming to the off-site improvements required for the subdivision. Offsite improvements essential to the acceptance of land for dedication may include but are not limited to:
  - 1. Full street improvements and utility connections including, but not limited to street paving, traffic control devices, street trees, street lighting, curb, gutter and sidewalk to land which is dedicated pursuant to the provisions of this chapter;
  - 2. Necessary fencing
  - 3. Extension of utility lines;
  - 4. Drainage improvements;
  - The provision of other minimal improvements which the County's Board of Supervisors determines to be essential to the acceptance of land for surrounding residential purposes.
  - 6. All land offered for parkland dedication shall have access to at least one improved public street. This requirement may be waived by the County if the County determines that public street access is unnecessary for the maintenance of the park area or use thereof by the public.

(E) Offers to dedicate land are irrevocable pursuant to Government Code Section 7050.
Ord. No)

#### 15.01.080 Park Site Review Process

(A) The staff of the Parks, Open Space and Cultural Services Department shall prepare a Park Site Review Report as required by this subsection, whenever an application for one or more

of the following permits or approvals is submitted in accordance with Chapter <u>18.10</u> of this Code for a parcel located within the "D" Combining District, and whenever the Parks Director, or a member of the Board of Supervisors acting pursuant to SCCC 13.10.418(A), determines that the parcel should be evaluated:

- 1. A building permit for a new single-family dwelling or a new second unit;
- 2. A coastal development permit for a new single-family dwelling or a new second unit;
- 3. A land division permit;
- 4. A commercial development permit;
- 5. A policy amendment; or
- 6. Any other development permit processed at Level V or greater.
- (B) The Parks and Recreation Commission and Board of Supervisors shall review the Park Site Review Report to determine County policy regarding dedication and/or purchase of all or part of the site, payment of in-lieu fees, improvement of the site by the Applicant, or a combination of these.
- (C) Park Site Review Factors. The Park Site Review Report shall analyze all of the following factors in regard to evaluating the suitability of a particular site for parkland purposes.
  - 1. The topography, soils, drainage, access, location, and general utility of the land in the development and land available for dedication;
  - Whether the lands offered for dedication will substantially comply with the General Plan and the Local Coastal Program Land Use Plan, or identify suitable alternative park sites in the area;
  - 3. The size and shape of the development and land available for dedication;
  - 4. Whether dedications by owners of parcels contiguous to the parkland to be dedicated or acquired, or that are contiguous with existing public lands, may be coordinated in order to accomplish grouping of land that can maximize public benefit;
  - 5. The area or local recreation or access facilities to be privately owned and maintained by the future residents of the development;
  - 6. Proximity of the site to existing population centers;
  - 7. The existing infrastructure and utilities on site, past and current structures on site, site history and potential hazards and potential remediation needed on the site:
  - 8. The activities, programs and projects of other agencies that relate to the use of the site for park purposes;
  - 9. Development needs or the nature of improvements required to make the site appropriate for park use or to develop to its full potential for park use.
  - 10. Other factors specific to the site and surroundings that affect its suitability for park use;
  - 11. Written recommendations from the Parks and Recreation Commission after review of the Park Site Review Report;

Ord. No.
----------

#### 15.01.090 Fees in Lieu of Land Dedication.

- (A) A fee in lieu of land dedication shall be required when:
  - 1. Dedication is impossible, impractical or undesirable as determined by both the Planning Director and Parks Director, or the County Board of Supervisors, as appropriate; or
  - 2. When the proposed subdivision contains fifty parcels of land or less.
- (B) The determination by the County as to whether land shall be dedicated, or whether a fee shall be charged, or a combination of the two, shall be final.

Ord.	No.	)

#### 15.01.100 Formula for Calculation of Fees in lieu of Land Dedication.

- (A) General Formula. If either the Planning Director and Parks Director, or the Board of Supervisors determines that the dedication of land is not appropriate, the subdivider shall, in lieu of dedicating land, pay a fee equal to the estimated cost to the County of acquiring parkland with off-site improvements. The fee amount shall be the amount published in the County's general fee schedule at the time of final map or parcel map approval.
- (B) Alternative Formula. If the subdivider objects to the County's fee schedule, the subdivider may request the County to obtain an appraisal by a qualified real estate appraiser of the fair market value of the land which the subdivider would otherwise be required to be dedicated according to Section 15.01.060 plus a twenty percent factor to provide for off-site improvements. The appraiser will be an MAI appraiser mutually agreed upon by the county and the subdivider. All costs required to obtain such appraisal shall be borne by the subdivider.

The fee computation shall be based on the fair market value of buildable land within the subdivision. For purposes of this chapter, buildable land is defined as typical subdivision acreage, with a slope of less than fifteen percent, and located in other than an area on which building is excluded because of flooding, easements, or other restrictions. For purposes of determining fair market value pursuant to this subsection, the appraiser shall consider, among other things:

- 1. conditions of approval of the tentative map;
- 2. the general plan and zoning requirements for the area;
- 3. the location and site characteristics of the property; and
- 4. off-site and on-site improvements facilitating use of the property.

Ord. No.	Ì
----------	---

#### 15.01.110 Procedure for Land Dedication or In Lieu Fee Determination

- (A) At the time of the approval or conditional approval of the tentative map, the approving body shall determine, after a report and recommendation from the Planning Director, whether land, or in-lieu fees or a combination of land and fees, shall be dedicated and/or paid by the subdivider, as applicable.
- (B) The report and recommendation from the Planning Director shall be supported by the recommendation from the Parks Director.
- (C) The approving body may approve, modify, or disapprove the recommendation of the Planning Director, provided however, any modification of the proposed recommended condition not previously considered by the Planning Director shall first be referred back to the Planning Director for a report and further recommendation. The Planning Director shall report back to the approving body within thirty days. After receipt and consideration of the report, or after thirty days have passed in the event no report is received, the approving body may adopt the condition.
- (D) The recommendation of the Planning Director shall include the following:
  - 1. the amount of land required; or
  - 2. that a fee be charged in lieu of land; or
  - 3. that a combination of land and a fee be required; and
  - 4. the location of the parkland and, where appropriate, the siting and conceptual design of the park facilities appurtenant thereto, to be dedicated or used in lieu of fees; and
  - 5. the approximate time when the development of the park or recreation facility shall commence.

Ord.	No.	,	١
O . G.			,

#### 15.01.0120 Schedule for Land Dedication and Payment of In-Lieu Fee.

At the time of the recording of the Final Map or Parcel Map, the subdivider shall dedicate the land and/or pay the fees as determined by the County. At the discretion of the County, fees may be required to be paid prior to issuance of any building permit for any structure in the subdivision instead of at the time of recording of the Final Map or Parcel Map.

Ord.	No.	)

#### 15.01.130 Use of In-Lieu Fees.

- (A) Fees determined pursuant to Subsection 15.01.100 of this Chapter shall be paid to the County and shall be deposited into the County Parks Subdivision Park Dedication Fund or its successor, except for areas within a Recreation District where fees shall be deposited into the Subdivision Park Dedication Fund for that Recreation District or their successors. Money in these funds, including accrued interest, shall be expended solely for acquisition or development of park land or improvements related thereto. Collected fees shall be appropriated or paid for a specific project to serve residents of the subdivision in a budgetary year within five years upon receipt of payment or within five years after the issuance of building permits on one-half of the lots created by the subdivision, whichever date occurs later.
- (B) If such fees are not committed, these fees shall be distributed and paid to the then recorded owners of the subdivision in the same proportion that the size of their lots bears to the total area of all lots in the subdivision.

(C)	The Parks Director shall report to the Board of Supervisors at least annually on income,
	expenditures and status of the County Parks Subdivision Park Dedication Fund.

Ord No. )
-----------

## 15.01.140 **Exemptions**

The provisions of this Chapter do not apply to non-residential subdivisions, and do not apply to condominium projects or stock cooperatives which consist of the subdivision of airspace in an existing apartment building which is more than five years old when no new dwelling units are added.

(Ord.	No	)
-------	----	---

## 15.01.150 Change of Site

If, during the ensuing time between dedication of a parcel land for park purposes and commencement of first stage development, circumstances arise which indicate that another site would be more suitable for local park or recreational purposes serving the subdivision and the neighborhood (such as receipt of a gift of additional park land or a change in school location), that parcel of land may be sold upon the approval of the Board of Supervisors with the resultant funds being used for purchase of the more suitable site.

10	)rd	No.	)
1	лu.	INO.	,

#### **SECTION III**

Sections 15.03.010, 15.03.020, 15.03.030, 15.03.040, 15.03.050, 15.03.060, 15.03.070, 15.03.080, 15.03.090, and 15.03.100 of the Santa Cruz County Code are hereby added to read as follows:

# CHAPTER 15.03 PARKS AND RECREATION DEVELOPMENT IMPACT FEES

Sections	
15.03.010	Findings and purpose.
15.03.020	Scope.
15.03.030	Definitions.
15.03.040	Requirement of fees or exactions for permits.
15.03.050	Exemptions.
15.03.060	Purpose and use of fees and exactions.
15.03.070	Amounts and standards for fees and exactions.
15.03.080	Timing of payment.
15.03.090	Trust administration.
15.03.100	Refunds.

#### 15.03.010 Findings and purpose.

The Board of Supervisors of the County of Santa Cruz hereby finds and declares as follows:

- (A) This chapter is adopted under the police power of the County of Santa Cruz and pursuant to the authority of Article XI, Sections 5 and 7 of the California Constitution, Chapter 5 of Division 1 of the Government Code ("Mitigation Fee Act"), commencing with Section 66000, collectively and separately.
- (B) California Government Code Section 66000 et seq. allows local governments to impose impact fees on New Development in order to recover the cost of improvements that are needed to serve that New Development.

- (C) The Parks, Recreation, and Public Facilities Element of the County General Plan and Local Coastal Program includes objectives, policies, and programs requiring the establishment a system of regional, community, neighborhood and rural parks, open spaces, trails, and coastal access facilities to serve residents, employees and visitors to Santa Cruz County.
- (D) The County's General Plan and Local Coastal Program Land Use Plan include policies which require that development proceed in a manner consistent with the provision of adequate services.
- (E) In compliance with Government Code Sections 66001 (a)(1) and (a)(2), the Board of Supervisors hereby identifies that the purpose of the parks and recreation development impact fee is to mitigate the demand for additional park and recreation facilities in the County generated by new development and to implement the park and recreation policies of the County General Plan and Local Coastal Program. The intent of this chapter is not to raise general revenues. Instead, the intent is to secure funds to meet the demand for new parks and recreational facilities created by New Development, new residents, employees and visitors.
- (F) The County desires to establish a parks and recreation development impact fee schedule that will ensure that all new private development pays its fair share cost to enable the County to continue to provide its current level of park service and cover the marginal cost of acquiring land for parks and constructing recreation facilities that are needed to serve the demand generated by New Development.
- (G) In accordance with Section 66001, subdivision a, paragraph 2 of the Mitigation Fee Act, the fees collected pursuant to this ordinance shall be used to acquire land for parks and to construct capital improvements, such as playing fields, trails, and other recreational facilities throughout the County, and shall be used to fund administrative costs associated with the parks and recreation development impact fee program.
- (H) Pursuant to the Mitigation Fee Act, a technical report "Parks and Recreation Development Impact Fee Study" has been prepared and approved by the Board of Supervisors in support of establishing parks and recreation development impact fees to mitigate the additional demand for additional park land and recreation capital facilities.
  - In compliance with Government Code Sections 66001, the Board of Supervisors hereby determines that there is a reasonable relationship between the fee's use and the type of Development Project upon which the fee is imposed, as follows: The fee shall be imposed upon residential and nonresidential Development Projects because New Development adds new residents, new employees and accommodates new visitors. And, it has been demonstrated through a park intercept study conducted by the County that County parks serve a broad population, including residents of the County, people who work in the County, and visitors to the County.

- (I) In accordance with Section 66001, subdivision a, paragraph 4 of the Mitigation Fee Act, the Parks and Recreation Development Impact Fee Study demonstrates that there is a reasonable relationship between the amount of the Park and Recreation Development Impact Fees and the cost of park facilities attributable to the development upon which the fee is proposed.
- (J) A developer voluntarily choosing to create New Development will increase the demand for additional parkland and recreational facilities throughout the County. County policies require that New Development mitigate the resulting adverse impact on the park system, in the form of increased demand for park and recreation facilities generated by cumulative development as a condition of project approval. New Development benefits by virtue of the value of new park and recreation facilities and increased recreation opportunities to persons residing in, employed at, doing business or visiting in such New Development, and hence County policy requires such New Development to pay its fair share of the costs through an assessment of fees or exactions reasonably related to the increased demand for new parkland and recreational facilities use that development is likely to create over its useful life.
- (K) Park and recreation fees are necessary to enable New Development to pay for the increasing costs of the County's system of neighborhood, community, rural and regional parks, open spaces, trails and coastal access facilities on a marginal cost basis. The fees established by this chapter are consistent with the County General Plan and Local Coastal Program, and Government Code Sections 65913 through 65913.8 and 66000 through 66009, including those provisions thereof which involve the housing needs described in the Housing Element of the County General Plan.

Ord.	)	١.
Olu.	,	١.

#### 15.03.020 Scope.

This Chapter establishes parks and recreation development impact fees to expand the County's system of parks and recreation facilities through an assessment on new Development Projects authorized through the approval of building permits for commercial and residential development in the unincorporated portions of the County of Santa Cruz.

This Chapter further provides for the establishment of five separate parks and recreation trust funds ("Mitigation Fee Act Park Dedication Funds") to receive the collected revenue and authorizes the Board of Supervisors to establish by resolution the amount of the fees to be assessed, subject to periodic review and adjustment. This Chapter shall apply to all private development excluding exemptions identified in subsection 15.03.050.

-	Ord.	1	ı
- 1	Olu.		ŀ

#### 15.03.030 **Definitions.**

For the purposes of this Chapter, the following words and phrases shall have the meanings set forth below:

"Accessory Dwelling Unit" means an attached or detached residential dwelling unit which provides complete independent living facilities for one or more persons, as defined under Section 13.10.700.

"Affordable Housing" shall mean housing with recorded affordability covenants that restrict the occupancy of the homes to Very Low, Low, and Moderate Income Households, and limit the price/rent of the housing.

"Applicant" means any person or other legal entity which allies to the County for approval of a Development Project.

"Development Project" means a proposal for the development, or use of land, as defined in the Mitigation Fee Act, requiring the granting of an entitlement, whether residential, nonresidential or both, within the land use jurisdiction of the County of Santa Cruz. A Development Project includes (without limitation) a minor land division, subdivision, building permit, commercial or residential development permit, permit for a phased project, permit for conversion of an existing use to a different use, and permit for expansion of a use.

"Fee" means a park and recreation development impact fee imposed by the County in accordance with this chapter.

"Livable Square Footage" shall mean habitable floor area as defined by County Planning Department and under Section 13.10.700

"Mitigation Fee Act Park Dedication Fund" means one of the trust funds to which park and recreation development impact Fees collected from Development Projects will be deposited. There is one specific Mitigation Fee Act Park Dedication Fund for each Recreation District, and one County Parks Mitigation Fee Act Park Dedication Fund for Development Projects located outside of any of the four Recreation Districts or incorporated cities.

"New Development" shall mean any private Development Project that creates net additional square footage. With respect to residential development, "New Development" shall mean the creation of net additional Livable Square Footage, which excludes the square footage of garages. With respect to non-residential development, "New Development" shall mean any private development that creates net additional gross building area, excluding garage square footage.

"Recreation District" shall mean any one of four independent park and recreation districts within
Santa Cruz County including the Boulder Creek Recreation District, the Alba Recreation District
the Opal Cliffs Recreation District and the La Selva Beach Recreation District.

IC	Ord	. 1	ĺ.
	<i>-</i>		в

## 15.03.040 Requirement of Fees or exactions for permits.

- (A) General. Unless otherwise exempted, each Applicant for County approval of a Development Project shall pay a parks and recreation development impact Fee or exaction (including, without limitation, payment of a Fee, or arrangement of an approximately equivalent exaction) in the manner and amount determined from time to time by resolution of the Board of Supervisors.
- (B) The obligation to pay impact Fees pursuant to this chapter shall not replace an Applicant's obligation to mitigate the Development Project's impacts in accordance with other requirements of state or local law.
- (C) New Residential Dwelling Units or Parcels. The Fee or exaction for a new residential dwelling unit or parcel shall be imposed on a per-Livable Square-Foot basis as established for the appropriate category of use in the currently applicable unified fee schedule.
- (D) New Residential Additions. The Fee or exaction for a residential addition which will create additional Livable Square Footage shall be charged on the addition only for each additional –Livable Square-Foot based on the Fee as established for the appropriate category of use in the currently applicable unified fee schedule.
- (E) New Nonresidential Development. The Fee or exaction for a new non-residential development shall be imposed on a per-square-foot of gross building area basis as established for the appropriate category of use in the currently applicable unified fee schedule.
- (F) New Nonresidential Additions. The Fee or exaction for nonresidential additions shall be imposed on the addition only for each additional square foot of new nonresidential space based on the Fee for the appropriate category of use in the currently applicable unified fee schedule.

$^{\prime}$		١.
1()	ra	١ ١
(O	ıu.	,

# 15.03.050 **Exemptions.**

The following exemptions from the requirements for Fees and exactions imposed pursuant to SCCC 15.03.040 shall apply:

- (A) Affordable Housing rental units that are deed restricted to ensure the units are affordable to and occupied by households whose incomes are at or below 80% of the Area Median Income (as established by HUD and adopted in the Santa Cruz County Affordable Housing Guidelines). The term of affordability must be no less than 55 years to ensure compliance with affordability requirements.
- (B) The repair, remodel, modification, reconstruction or replacement of a residential or nonresidential building substantially equivalent to the preexisting building, provided that no additional square footage is added.
- (C) Public Projects. Projects undertaken by a public agency except projects undertaken by a private developer on public property, and except property not used exclusively for a governmental purpose.
- (D) Projects for which issuance of a Building Permit was complete prior to the effective date of the ordinance codified in this section.
- (E) Temporary Mobile Home Occupancy. The temporary occupancy of a mobile home not situated in a mobile home park.
- (F) Approved projects that have a Development Agreement or Vesting Tentative Map, unless the provisions of the documents allow the application of such Fees. A credit will be given against this Fee for the actual cost of public parks included in a development.
- (G) Accessory Dwelling Units with less than 750 square of Livable Square Footage.

(Old. )
---------

#### 15.03.060 Purpose and use of Fees and exactions.

(A) In compliance with Government Code Sections 66001 (a)(1) and (a)(2), the Board of Supervisors hereby identifies the purpose of the Fee and the use to which the Fee is to be put, as follows: All park and recreation Fees or exactions imposed as mitigation measures pursuant to this Chapter shall be used for the purpose of expanding the park and recreation facilities in the County of Santa Cruz in order to mitigate the demand generated by New Development.

- (B) Parks and recreation development impact Fees and exactions collected under this Chapter shall be used to fund the acquisition of land and construction of improvements for neighborhood, community, rural and regional parks, open spaces, trails, and coastal access facilities in order to mitigate the marginal demand created by New Development.
- (C) In compliance with Government Code Sections 66001(a)(3) and (a)(4), the Board of Supervisors hereby determines that there is a reasonable relationship between the Fee's use and the type of Development Project upon which the Fee is imposed, and between the need for park and recreation facilities and the type of Development Project upon which the Fee is imposed, as follows: The Fee shall be imposed upon residential and nonresidential Development Projects because New Development adds new residents, new employees and accommodates new visitors. And, it has been demonstrated through a park intercept study conducted by the County that County parks serve a broad service population, including residents of the County, people who work in the County, and visitors to the County.

#### 15.03.070 Amount and standards for Fees and exactions.

- (A) Amount of Monetary Fee.
  - 1. In compliance with Government Code Section 66001 (b), the Board of Supervisors hereby determines that there shall be a reasonable relationship between the amount of any Fee or exaction imposed as a mitigation measure pursuant to this chapter and the cost of additional park and recreation facilities reasonably attributable to the development on which the Fee is imposed. This shall be accomplished by determining the costs of acquiring parkland and developing facilities projected to be needed as a result of development authorized under the County General Plan and Local Coastal Program.
  - 2. The specific amount of monetary Fees or exactions for park and recreation facilities shall be established annually by resolution of the Board of Supervisors and made a part of the County's unified fee schedule.
  - 3. The applicable Fee shall be the Fee published in the County's master fee schedule at the time that the Applicant submits a building permit application.
  - 4. The Fee shall be adjusted annually for inflation using the Engineering News-Record Construction Cost Index or its equivalent.
  - 5. Every five years, the Board of Supervisors shall review the park and recreation improvement Fees to determine whether the Fee amounts are reasonably related to the

- impacts of New Developments and whether augmentation of County's park system is still needed.
- 6. Every five years, the Board of Supervisors shall review and adjust the parks and recreation development impact Fees to represent changes in the estimated cost of augmenting the park system to be financed by such Fees, and the reasonable relationship between the park and recreation needs and the impacts of the various types of development for which application is pending or projected under the County General Plan and Local Coastal Program and for which the park and recreation Fees and exactions are imposed.
- (B) Alternative Exaction and Credits.

Upon approval by the Board of Supervisors, a Development Project may satisfy the requirement for the payment of the parks and recreation development impact Fee by agreeing to dedicate land for parks, participate in the construction or establishment of park and recreation facilities, or a combination thereof. Such participation shall, by type and cost, bear a reasonable relationship to the Fee required, as determined by the Parks Director. Construction cost indices, prevailing wage rates, and the best available index of costs of equipment and supplies shall be utilized to determine the level of participation needed to satisfy the Fee otherwise required.

$\sim$	rd.	١.
/ (     )	ra	١
$\cdot$	ıu.	

#### 15.03.080 Timing of payment

- (A) The parks and recreation development impact Fees owed by New Development shall be paid in full prior to the issuance of the building permit required for that unit of development.
- (B) In specific situations of economic hardship, as determined by the Planning Director, the Planning Director may allow deferment of payment of parks and recreation development impact fees until project construction. Fees must be paid in full prior to final building inspection.

Γ	Ord	1	
	Oiu		١.

# 15.03.090 Trust administration.

(A) Fees or exactions collected as mitigation measures pursuant to this chapter, along with any interest earned thereon, shall be held in five (5) separate Mitigation Fee Act Park Dedication Funds, corresponding to five different geographic areas within the county. The trust funds will be maintained by the County Auditor-Controller in trust for park and recreation purposes. Funds collected in each of the four (4) Recreation Districts will be

- administered by the County Auditor-Controller and transferred to each recreation and park district upon request.
- (B) Funds in the County Parks Mitigation Fee Act Park Dedication Fund shall be administered by the Department of Parks, Open Space, and Cultural Services, with the approval of the Board of Supervisors, and shall be administered in compliance with Government Code Section 66006.
- (C) Every five years, the Board of Supervisors shall identify the augmentation of the park and recreation system which may be funded by the Fees or exactions collected. Funds in the Countywide Park and Recreation Trust Fund may be expended only for those purposes identified and expressly authorized by the Board of Supervisors, acting in its discretionary capacity. All expenditures from the trust fund shall be deemed to have been made from the Fees and/or exactions collected earliest in time. The five year report shall include the purpose to which the Fee is to be put; demonstrate a reasonable relationship between the Fee and the purpose for which it is charged; identify all sources and amounts of funding anticipated to complete target eligible improvements; designate the approximate dates on which the additional funds sufficient for completing the target eligible improvements are expected to be deposited into the account.
- (D) The Department of Parks, Open Space, and Cultural Services shall make an annual report to the Board of Supervisors within 180 days after the last day of the fiscal year which will include at a minimum:
  - a. A description of the type of the Fee and the amount of the Fee
  - b. The beginning and ending balance of the fund
  - c. The amount of Fees collected and interest earned
  - d. Identification of the improvements constructed
  - e. The Fees expended to construct the improvement
  - f. The percentage of total costs funded by the Fee
  - g. The approximate date by which any construction of public improvement will commence if the County determines that there is sufficient funds to complete an incomplete public improvement
  - h. A description of each interfund transfer or loan made from the account

Such annual report shall also analyze whether any Fee or portion thereof remains unexpended or uncommitted five or more years after the deposit thereof and if such Fee or portion thereof does so remain, the annual report shall identify the purpose to which the Fee is to be put and demonstrate a reasonable relationship between the Fee and the purpose for which it was charged. The Board of Supervisors shall annually review such report and make findings as to its accuracy. Additionally, the Board of Supervisors shall annually, as part of its budget process, or

otherwise, budget	or appropriate all Fees collected for various park and recreation capital facility
expenditures, which	h shall cause such Fees to be deemed committed.
[Ord.	).

# 15.03.100 Refunds.

- (A) If a development approval is vacated or voided effective as of the date of its approval, and not if it is revoked, and if the County has collected park and recreation impact Fees or exactions therefor, upon the request of the Applicant, the Board of Supervisors shall order the Fees or exactions returned to the Applicant, exclusive of land dedication.
- (B) Fees or exactions collected pursuant to this chapter which remain unexpended or uncommitted five or more years after their deposit may be refundable pursuant to Government Code Section 66001(e), with interest accrued.

[Ord	.1

#### **SECTION IV**

Sections 15.05.010, 15.05.020, 15.05.030, 15.05.040, 15.05.050, 15.05.060, and 15.05.070 of the Santa Cruz County Code are hereby added to read as follows:

#### **CHAPTER 15.05**

# TRAIL AND COASTAL ACCESS DEDICATION, STANDARDS AND REVIEW

Sections	
15.05.010	Purpose
15.05.020	Definitions
15.05.030	Amendment
15.05.040	Conformance with General Plan and Local Coastal Program
15.05.050	Trail and Coastal Access Dedication
15.05.060	Trail and Coastal Access Standards
15.05.070	Trail and Coastal Access Review Process

#### 15.05.010 Purpose

The purpose of this chapter is to implement the trail and coastal access dedication, standards and review policies of the General Plan and Local Coastal Program Land Use Plan by providing for the orderly development of trail and coastal access facilities to serve the residential communities of the County. It is the intent of the County to assure the continued availability of adequate trail and coastal access facilities concurrent with the anticipated population increases and the reduction in other forms of open space lands in the urban and rural areas of the County.

This chapter provides an important element in the County programs to provide trails and coastal access facilities conveniently located and accessible to serve local urbanized neighborhoods and centers of rural settlement; to establish a Countywide system of hiking and equestrian trails to provide access to various parks, recreation areas, riparian corridors, beaches, and open space areas; to provide for public access and use of the coastal beach and bluff areas; and to protect existing accessways and trails that have been used by the public. [Ord. 3482 § 1, 1983; Ord. 3338 § 1, 1982].

#### 15.05.020 Definitions.

All terms used in this chapter shall be as defined in the General Plan and Local Coastal Program Land Use Plan glossaries. [Ord. 3482 § 1, 1983; Ord. 3338 § 1, 1982].

#### 15.05.030 Amendment

Any revision to this chapter which applies to the Coastal Zone shall be reviewed by the Executive Director of the California Coastal Commission to determine whether it constitutes an amendment to the Local Coastal Program.

When an ordinance revision constitutes an amendment to the Local Coastal Program, such revision shall be processed pursuant to the hearing and notification provisions of Chapter 13.03 SCCC and shall be subject to approval by the California Coastal Commission. [Ord. 3482 § 1, 1983; Ord. 3338 § 1, 1982].

# 15.05.040 Conformance with General Plan and Local Coastal Program.

The trail and coastal access facilities hereby required shall conform to the Santa Cruz County General Plan including its various elements, and the Local Coastal Program Land Use Plan, as adopted and amended at the time of decision on dedication or fees. [Ord. 3482 § 1, 1983; Ord. 3338 § 1, 1982; Ord. 3186 § 1, 1982; Ord. 3183 § 1, 1981; Ord. 3064, 1981; Ord. 2822, 1979; Ord. 2800, 1979; Ord. 2673, 1979; Ord. 2600, 1978; Ord. 2506, 1977; Ord. 2341, 1976; Ord. 1853, 1973].

#### 15.05.050 Trail and Coastal Access Dedication

- (A) Trail and Coastal Access Dedication. As a condition of approval for any permit for a residential, commercial, or industrial project, an owner shall be required to dedicate an easement for trail or coastal access if necessary to implement the General Plan or the Local Coastal Program Land Use Plan, and only if the requirement for dedication complies with California Government Code Sections 65909(a) and 66475.4(b), and 66478.1 et seq. for land divisions. [Ord. 4836 § 119, 2006;\* Ord. 4396 § 3, 1995; Ord. 4346 § 64, 1994; Ord. 4318 § 1, 1994; Ord. 3684 § 1, 1985; Ord. 3482 § 1, 1983; Ord. 3338 § 1, 1982; Ord. 3186 § 1, 1982; Ord. 3183 § 1, 1981; Ord. 3064, 1981; Ord. 2822, 1979; Ord. 2800, 1979; Ord. 2673, 1979; Ord. 2600, 1978; Ord. 2506, 1977; Ord. 2341, 1976; Ord. 1853, 1973].
  - \* Code reviser's note: Ord. 4836 had two sections numbered "119."

#### 15.05.060 Trail and Coastal Access Standards

## (A) Trails.

- 1. Where dedication is required for public access, the following minimum requirements shall apply:
  - a. Shoreline access easements shall be a minimum of ten feet wide.
  - b. Easements along proposed trail corridors or adopted trail corridors, or for blufftop lateral access, shall be a minimum of 10 feet wide.
- 2. The County may require a wider easement if necessary to accommodate the intended type and level of use.
- 3. Trail easements may be located within open space areas required by the zone district regulations. Where a trail easement is required on developable land, this land shall be used in calculating the number of dwelling units allowed. Trail easement dedication requirements shall be in addition to any parkland dedication requirements.

# (B) Lateral Access.

- Coastal lateral access easements shall include the entire sandy beach area, and shall include the area up to the first line of terrestrial vegetation or up to the base of the bluffs, or if a seawall is present, up to the base of the seawall.
- 2. Coastal lateral access easements shall be in addition to any other dedication or setbacks or open space areas required by the zone district regulations and shall not be used in calculating the dwelling units allowed. [Ord. 4496-C § 78, 1998; Ord. 3684 § 2, 1985; Ord. 3482 § 1, 1983; Ord. 3338 § 1, 1982; Ord. 3186 § 1, 1982; Ord. 3064, 1981; Ord. 2822, 1979; Ord. 2800, 1979; Ord. 2673, 1979; Ord. 2600, 1978; Ord. 2506, 1977; Ord. 2341, 1976; Ord. 1853, 1973].

#### 15.05.070 Trail and Coastal Access Review Process

(A) Public Access Review. Dedication of an easement for public access shall be required if adverse environmental impacts and use conflicts can be mitigated, as determined by the decision-making body, and if one of the following situations exists:

- The parcel is designated as primary public shoreline access or as a location appropriate for neighborhood shoreline access in the Local Coastal Program Land Use Plan as adopted and amended at the time of the decision on dedication.
- Dedication is required to protect established access which has been in long and continuous use by members of the public. Such use shall be determined by the decisionmaking body based upon public testimony.
- 3. The parcel is located within the Urban Services Line, and:
  - a. It is between the first public roadway and the shoreline, and there is no dedicated public access to the shoreline within 650 feet; or
  - b. It is inland of the first public road and residents have been using the property to gain access to the shoreline. Such use shall be determined by the decision-making body based on public testimony.
- 4. The parcel is located outside the urban services line, is between the first public road and the shoreline, and either (a) there is no dedicated public access to the shoreline within one-half mile; or (b) there is no other dedicated public access and the beach is less than one-half mile long.
- 5. The parcel is located within a designated trail corridor on the Local Coastal Program land use maps, or along an adopted trail route.
- If the parcel is located on the shoreline, dedication of an easement for lateral beach or blufftop access shall also be required. [Ord. 4772 § 4, 2004; Ord. 3596 § 1, 1984; Ord. 3482 § 1, 1983; Ord. 3338 § 1, 1982; Ord. 3186 § 1, 1982; Ord. 3183 § 1, 1981; Ord. 3064, 1981; Ord. 2822, 1979; Ord. 2800, 1979; Ord. 2673, 1979; Ord. 2600, 1978; Ord. 2506, 1977; Ord. 2341, 1976; Ord. 1853, 1973].

ORDINANCE NO.	
---------------	--

ORDINANCE AMENDING SECTION 13.030.050 AND CHAPTER 15.01, AND CREATING CHAPTERS 15.03 AND 15.05 IN THE SANTA CRUZ COUNTY CODE TO REVISE THE METHODS FOR CALCULATING PARK LAND DEDICATION OR IN-LIEU FEES, CREATE PARKS AND RECREATION IMPACT FEES, AND ADJUST REPORTING AND TRUST ADMINISTRATION REQUIREMENTS

The Board of Supervisors of Santa Cruz County hereby finds and declares the following:

WHEREAS, the Board has determined that it is appropriate to amend Section 13.03.050 and Chapter 15.01 of the County Code and to add Chapters 15.03 and 15.05 to revise the methods for calculating park land dedication or in-lieu fees, create parks and recreation impact fees, adjust reporting and trust administration requirements, and make miscellaneous changes to the organization and wording of Chapter 15.01;

NOW THEREFORE the Board of Supervisors of the County of Santa Cruz ordains as follows:

#### **SECTION I**

Sections 13.03.050 of the Santa Cruz County Code is hereby amended to read as follows:

#### 13.03.050 Local Coastal Program adoption.

- (A) Program Adoption. The Planning Department shall prepare, the Planning Commission shall review, develop and recommend, and the Board of Supervisors shall adopt a Local Coastal Program for the Coastal Zone of the County in fulfillment of the requirements of the California Coastal Act (California Public Resources Code Section 30000 et seq.).
- (B) Program Components. The Santa Cruz County Local Coastal Program shall consist of the following components:
  - (1) The land use plan consisting of the policy text and the adopted land use, resource, constraint and shoreline access maps and charts. The land use plan, including all adopted tables, maps and definitions, shall be adopted as an element of the County General Plan and become an integral part thereof pursuant to Chapter 13.01 SCCC. The land use plan policies and maps shall take precedence over any previously adopted for the Coastal Zone portion of the County.
  - (2) The implementing ordinances consisting of the following County Code chapters:

```
Chapter 7.38 SCCC Sewage Disposal
```

Chapter 7.70 SCCC Water Wells

Chapter 7.73 SCCC Individual Water Systems

Chapter 7.78 SCCC Preservation of Monterey Bay and Coastal Water

Quality: Regulation of Wastewater Discharge

Chapter 12.01 SCCC Building Permit Regulations

Chapter 12.06 SCCC Demolition or Conversion of Residential Structures

Chapter 13.01 SCCC General Plan Administration

Chapter 13.02 SCCC Specific Plan Administration

Chapter 13.03 SCCC Local Coastal Program Administration

Chapter <u>13.10</u> SCCC Zoning Regulations

Chapter 13.11 SCCC Site, Architectural and Landscape Design Review

Chapter 13.14 SCCC Rural Residential Density Determinations

Chapter <u>13.20</u> SCCC Coastal Zone Regulations

Chapter 13.36 SCCC Development Agreement

Chapter 14.02 SCCC Condominium and Townhouse Conversion Regulations

Chapter 15.01 SCCC Park Dedication and Public Access Requirements

# <u>Chapter 15.05 SCCC</u> <u>Trail and Coastal Access Dedication, Standards and Review</u>

Chapter <u>15.10</u> SCCC Roadway and Roadside Improvements

Chapter 16.10 SCCC Geologic Hazards

Chapter 16.20 SCCC Grading Regulations

Chapter 16.22 SCCC Erosion Control

Chapter 16.30 SCCC Riparian Corridor and Wetlands Protection

Chapter 16.32 SCCC Sensitive Habitat Protection

Chapter 16.34 SCCC Significant Trees Protection

Chapter <u>16.40</u> SCCC Native American Cultural Sites

Chapter 16.44 SCCC Paleontological Resource Protection

Chapter 16.50 SCCC Agricultural Land Preservation and Protection

Chapter 16.52 SCCC Timber Harvesting Regulations

Chapter 16.54 SCCC Mining Regulations

Chapter 17.02 SCCC Urban Services Line and Rural Services Line

Chapter 17.04 SCCC Annual Population Growth Goal for Santa Cruz County

Chapter 18.10 SCCC Permit and Approval Procedures

(3) Any specific plan affecting portions of the Coastal Zone as may be adopted by the County. [Ord. 4844 § 1, 2006; Ord. 4416 § 1, 1996; Ord. 4406 § 1, 1996; Ord. 4167 § 1, 1991; Ord. 4133 § 5, 1991; Ord. 4078 § 1, 1990; Ord. 3998 § 1, 1989; Ord. 3921 § 1, 1988; Ord. 3790 § 1, 1986; Ord. 3631 § 1, 1985; Ord. 3325 § 1, 1982].

#### **SECTION II**

Sections 15.01.010, 15.01.020, 15.01.030 15.01.040, 15.01.050, 15.01.060, 15.01.070, 15.01.080, 15.01.090, 15.01.100, and 15.01.110 of the Santa Cruz County Code are hereby amended and Sections 15.01.120, 15.01.130, 15.01.140, and 15.01.150 are added to read as follows:

# Chapter 15.01 PARK DEDICATION AND PUBLIC ACCESS REQUIREMENTS

#### Sections:

15	Λ1	010	Pur	nnea
то:	<del>-</del>	0.0	- 4	5000

15.01.020 Scope.

15.01.030 Amendment.

15.01.040 Definitions.

15.01.050 Conformance with General Plan and Local Coastal Program.

15.01.060 Dedication requirements.

15.01.070 Park dedication and public access standards.

15.01.080 In-lieu fees.

15.01.090 Review procedures.

15.01.100 Conveyance of land and fees.

15.01.110 Trust, administration.

#### **CHAPTER 15.01**

#### PARK LAND DEDICATION OR FEES IN LIEU THEREOF

#### **Sections**

15.01.010 Purpose and Findings	S
--------------------------------	---

# **15.01.020 Definitions**

# **15.01.030** Amendment

#### 15.01.040 Conformance with General Plan and Local Coastal Program

# 15.01.050 General Requirements

15.01.060	Formula for Dedication of Land
<u>15.01.070</u>	Park Dedication Standards
15.01.080	Park Site Review Process
15.01.090	Fees In Lieu of Land Dedication
<u>15.01.100</u>	Formula for Calculation of Fees in lieu of Land Dedication
15.01.110	Procedure for Land Dedication or In Lieu Fee Determination
15.01.120	Schedule for Land Dedication and Payment of In-Lieu Fee
15.01.130	Use of In-Lieu Fees
15.01.140	Exemptions
15.01.150	Change of Site

# 15.01.010 Purpose.

- (A) The purpose of this chapter is to implement the park, recreation, open space and public access policies of the General Plan and Local Coastal Program Land Use Plan by providing for the orderly development of local park and recreation facilities to serve the residential communities of the County and public access facilities to serve local residents and visitors to the County. It is the intent of the County to assure the continued availability of adequate recreational land and facilities concurrent with the anticipated population increases and the reduction in other forms of open space lands in the urban and rural areas of the County.
- (B) This chapter provides an important element in the County programs to provide neighborhood parks conveniently located and accessible to serve local urbanized neighborhoods and centers of rural settlement; to establish a Countywide system of hiking and equestrian trails to provide access to various parks, recreation areas, riparian corridors, beaches, and open space areas; to provide for public access and use of the coastal beach and bluff areas; and to protect existing accessways and trails that have been used by the public. [Ord. 3482 § 1, 1983; Ord. 3338 § 1, 1982].

# 15.01.010 Purpose and Findings.

(A) The purpose of this chapter is to implement the park and recreation policies of the General Plan and Local Coastal Program by providing for the orderly development of local park and recreation facilities to serve the residential communities of the County.

- (B) This chapter is adopted pursuant to the authority granted by Section 66477 of the

  Government Code of the State of California. The park and recreational facilities for which

  dedication of land and/or payment of a fee is required by this chapter are in accordance with
  the "Parks, Recreation and Public Facilities" element of the general plan of the county.
- (C) This chapter provides an important element in the County programs to provide neighborhood and community parks conveniently located and accessible to serve local urbanized neighborhoods and centers of rural settlement.

(Ord. No.\_\_\_)

# 15.01.020 Scope.

This chapter requires as a condition of approval of a building, zoning or subdivision permit the dedication of land and/or payment of in-lieu fees for park and recreation purposes or the dedication of an easement for public access purposes where required to implement the recreational policies of the General Plan and Local Coastal Program Land Use Plan. Residential projects are required to contribute to neighborhood park development; both residential and nonresidential projects are required to dedicate trail and beach access easements where project sites include such easement dedication and determination of in-lieu fees, review procedures to determine where land and easements should be dedicated, and trust funds to collect and administer in-lieu fees for recreation facilities to serve the local communities. [Ord. 3482 § 1, 1983; Ord. 3338 § 1, 1982].

# **15.01.020 Definitions**

All terms used in this chapter shall be defined in the General Plan and Local Coastal Program.

(Ord. No. )

#### 15.01.030 Amendment.

Any revision to this chapter which applies to the Coastal Zone shall be reviewed by the Executive Director of the California Coastal Commission to determine whether it constitutes an amendment to the Local Coastal Program.

When an ordinance revision constitutes an amendment to the Local Coastal Program, such revision shall be processed pursuant to the hearing and notification provisions of Chapter 13.03 SCCC and shall be subject to approval by the California Coastal Commission. [Ord. 3482 § 1, 1983; Ord. 3338 § 1, 1982].

#### 15.01.040 Definitions.

All terms used in this chapter shall be as defined in the General Plan and Local Coastal Program Land Use Plan glossaries. [Ord. 3482 § 1, 1983; Ord. 3338 § 1, 1982].

# 15.01.0450 Conformance with General Plan and Local Coastal Program.

The park, recreation, and public access facilities hereby required shall conform to the Santa Cruz County General Plan including its various elements, and the Local Coastal Program Land Use Plan, as adopted and amended at the time of decision on dedication or fees. [Ord. 3482 § 1, 1983; Ord. 3338 § 1, 1982; Ord. 3186 § 1, 1982; Ord. 3183 § 1, 1981; Ord. 3064, 1981; Ord. 2822, 1979; Ord. 2800, 1979; Ord. 2673, 1979; Ord. 2600, 1978; Ord. 2506, 1977; Ord. 2341, 1976; Ord. 1853, 1973].

# 15.01.050 General Requirements

- (A) As a condition of approval of a tentative subdivision map, the subdivider shall be required to dedicate land, pay a fee in-lieu thereof, or both for community, neighborhood and rural park or recreational purposes at the time and according to the standards and formula contained in this chapter. The requirement shall be determined by the Planning Director or the board of supervisors, as appropriate.
- (B) The Santa Cruz County General Plan and Local Coastal Program establishes the following standards for functional parkland:
  - In urban areas: 3 acres of Neighborhood Parks and 2 to 3 acres of Community Parks per 1,000 residents;
  - In rural areas: 5 to 6 acres of Rural Park Land per 1,000 residents
- (C) Government code Section 66477 limits the ability of the county in approving a subdivision map to requiring dedication of land, payment of in-lieu fees, or a combination of both, to the amount necessary to provide three (3) acres of parkland per one thousand persons unless existing park area within the county exceeds that standard in which case a higher standard not to exceed five acres per on thousand persons bay be applied. Functional parkland within the County of Santa Cruz exceeds five acres per one thousand persons. Accordingly, the formula for dedication of land and the calculation of in-lieu fees set forth in this chapter shall be based on the standard of providing five acres of community/neighborhood parkland in urban areas and five acres of parkland in rural areas.

Ord.	No.	)
Oiu.	140.	

15.01.060 Dedication requirements.

#### (A) Park Dedication.

- (1) As a condition of approval of any permit to build a single unit structure, or multiple unit structure, or visitor accommodation structure, or mobile home park, or to construct an addition to an existing dwelling unit which will create additional bedrooms as defined in SCCC 13.10.700-B, and as a condition of approval of a tentative map of any land division, an owner shall be required to dedicate land, pay a fee in lieu thereof, or do a combination of both, for park and recreational purposes. Fees shall be determined and paid as of the date of the issuance of a building permit, or, in case of land division, at the time the final map or parcel map is filed. Fees shall be adopted by resolution of the Board of Supervisors.
- (2) Park and recreation fees and dedications required by this section shall not apply to reconstruction or replacement of a residential structure destroyed by a natural disaster, provided the replacement structure is the same type of unit and has the same number of bedrooms as the structure it replaces.
- (B) Trail and Beach Access Dedication. As a condition of approval for any permit for a residential, commercial, or industrial project, an owner shall be required to dedicate an easement for trail or beach access if necessary to implement the General Plan or the Local Coastal Program Land Use Plan, and only if the requirement for dedication complies with California Government Code Sections 65909(a) and 66475.4(b), and 66478.1 et seq. for land divisions. [Ord. 4836 § 119, 2006;\* Ord. 4396 § 3, 1995; Ord. 4346 § 64, 1994; Ord. 4318 § 1, 1994; Ord. 3684 § 1, 1985; Ord. 3482 § 1, 1983; Ord. 3338 § 1, 1982; Ord. 3186 § 1, 1982; Ord. 3183 § 1, 1981; Ord. 3064, 1981; Ord. 2822, 1979; Ord. 2800, 1979; Ord. 2673, 1979; Ord. 2600, 1978; Ord. 2506, 1977; Ord. 2341, 1976; Ord. 1853, 1973].
- \* Code reviser's note: Ord. 4836 had two sections numbered "119."

# 15.01.060 Formula for Dedication of Land.

- (A) Where a park or recreation facility has been designated in or is consistent with policies and standards in the parks and recreation element of the General Plan of the County, and is to be located in whole or in part within the proposed subdivision to serve the immediate and future needs of the residents of the subdivision, the subdivider shall dedicate land for neighborhood/community parks in urban areas or rural parks in rural areas that is sufficient in size and topography to meet that purpose.
- (B) The amount of land per dwelling unit to be provided shall be determined pursuant to the following standards and formula:

#### $A = 5 \times N/1.000$

Where "A" is the park area required to be dedicated in acres and "N" is the average number of persons per household or unit according to the most recent available federal census or a census taken pursuant to Chapter 17 (commencing with Section 40200) of par 2 of Division 3 of Title 4." (California Government Code Section 66477).

As an example, based on the 2016 American Community Survey 1-year Estimates, the average household size per residential unit in the County is 2.48. Therefore, the dedication requirement is .0124 acres or 540 square feet of parkland per dwelling unit.

- (C) For purposes of this section, the number of proposed dwelling units shall be determined as follows: In areas zoned for one dwelling unit per lot or parcel, the number of dwelling units shall equal the number of parcels indicated on the tentative map. When all or part of the subdivision is located in an area zoned for multiple dwelling units per parcel, the number of dwelling units in the area so zoned shall equal the maximum number of dwelling units allowed under that zone.
- (D) For residential condominium projects, the number of dwelling units shall equal the number of condominium units indicated on the tentative map.
- (E) For planned Development Projects, the number of dwelling units shall equal the number of dwelling units indicated on the approved final development plan. The term "new dwelling unit" does not include dwelling units lawfully in place prior to the date on which the tentative map is approved.
- (F) Planned developments and real estate developments (as defined in Business and Professions Code Sections 11003 and 11003.1 and any successor provisions of the Business and Professions Code) which contain common open space areas usable for active recreation purposes may receive park dedication credit to the extent that this land exceeds the normal common open space requirements for such Development Projects, the land meets the County's standards for usable public community, neighborhood or rural parkland as determined in the sole discretion of the Parks Director, and if it is determined that such credit is in the best interests of the County.

# 15.01.070 Park dedication and public access standards.

(A) Parks. The amount of land to be dedicated and developed or fees to be paid shall bear a reasonable relationship to the use of the park and recreational facilities by the inhabitants of the new development. By provisions of this chapter, owners of new development shall be responsible to provide for a portion of park need created by their development—three acres of developable parkland improved for park use for every 1,000 new residents. Based on this standard, the area required to be dedicated shall be 400 square feet for every one-family.

and 300 square feet for every multiple-dwelling unit, mobile home, or visitor accommodations unit, as defined in SCCC-13.10.700-V, that is planned for the development. This land shall be in addition to any setback or open space area required by the zone district regulations. If land is dedicated in excess of the park dedication requirements then the excess land may be used in calculating the number of dwelling units allowed. Up to 25 percent of the park dedication requirement may be met by dedication of land within the 100-year floodplain if the County determines that the site is appropriate as a park site under the provisions of SCCC-15.01.090(C), that the land is suitable for park use, and no permanent structures are required in this area. Planned developments and real estate developments (as defined in Sections 11003 and 11003.1 and any successor provisions of the Business and Professions Code) which contain common open space areas usable for active recreation purposes may receive park dedication credit to the extent that this land exceeds the normal common open space requirements for such development projects.

## (B) Trails.

- (1) Where dedication is required for public access, the following minimum requirements shall apply:
  - (a) Shoreline access easements shall be a minimum of five feet wide.
- (b) Easements along proposed trail corridors or adopted trail corridors or for blufftop lateral access shall be a minimum of 10 feet wide.
- (2) The County may require a wider easement if necessary to accommodate the intended level of use.
- (3) Trail easements may be located within open space areas required by the zone district regulations. Where a trail easement is required on developable land, this land shall be used in calculating the number of dwelling units allowed. Trail easement dedication requirements shall be in addition to any park dedication requirements.

#### (C) Lateral Access.

- (1) Beach lateral access easements shall include the entire sandy beach area, and shall include the area up to the first line of terrestrial vegetation or up to the base of the bluffs or the base of the seawall, where present.
- (2) This land shall be in addition to any other dedication or setbacks or open space areas required by the zone district regulations and shall not be used in calculating the dwelling units allowed. [Ord. 4496-C § 78, 1998; Ord. 3684 § 2, 1985; Ord. 3482 § 1, 1983; Ord. 3338 § 1, 1982; Ord. 3186 § 1, 1982; Ord. 3183 § 1, 1981; Ord. 3064, 1981; Ord. 2822, 1979; Ord. 2800, 1979; Ord. 2673, 1979; Ord. 2600, 1978; Ord. 2506, 1977; Ord. 2341, 1976; Ord. 1853, 1973].

#### 15.01.070 Park Dedication Standards

- (A) Lands to be dedicated as parkland shall be suitable, as determined in the sole discretion of the Parks Director in regard to location, topography, environmental characteristics and development potential as related to the intended use.
- (B) Lands to be dedicated as parkland shall be requirements in addition to, and not in lieu of, any setback or open space area required by the Zone District regulations.
- (C) Up to 25 percent of the land dedication requirement may be met by dedication of land within the 100-year floodplain if the County determines that (1) the site is appropriate as a park site under the provisions of SCCC 15.01.080, (2) that the land is suitable for park use, and (3) no permanent structures are required to be constructed thereon to use the land for its intended parkland purpose, excepting those described in subdivision (D) herein.
- (D) The dedicated land shall be delivered to the County as an improved parcel conforming to the off-site improvements required for the subdivision. Offsite improvements essential to the acceptance of land for dedication may include but are not limited to:
  - Full street improvements and utility connections including, but not limited to street paving, traffic control devices, street trees, street lighting, curb, gutter and sidewalk to land which is dedicated pursuant to the provisions of this chapter;
  - 2. Necessary fencing
  - 3. Extension of utility lines:
  - Drainage improvements;
  - 5. The provision of other minimal improvements which the County's Board of Supervisors determines to be essential to the acceptance of land for surrounding residential purposes.
  - 6. All land offered for parkland dedication shall have access to at least one improved public street. This requirement may be waived by the County if the County determines that public street access is unnecessary for the maintenance of the park area or use thereof by the public.

<u>(E)</u>	Offers to o	<u>dedicate</u>	land are	irrevocable	pursuant to	Government	Code	Section	7050.
					•				

Ord. N	lo.			١
Old. I	10	_	 	_/

#### 15.01.080 In-lieu fees.

(A) Amount of Fee. The fees to be paid in lieu of land dedication and development shall be established by resolution of the Board of Supervisors.

- (B) Credit for Improvements. If the developer provides park and recreational improvements to park land, the value of the improvements together with any equipment located thereon shall be a credit against the requirements of this chapter.
- (C) Limitations—Use. The land, fees, or combination thereof are to be used only for the purpose of developing new or rehabilitating existing park and recreation facilities which will serve the residents of such development and the local community area. [Ord. 4985 § 1, 2008; Ord. 4318 § 2, 1994; Ord. 3482 § 1, 1983; Ord. 3338 § 1, 1982; Ord. 3186 § 1, 1982; Ord. 3183 § 1, 1981; Ord. 3064, 1981; Ord. 2822, 1979; Ord. 2800, 1979; Ord. 2673, 1979; Ord. 2600, 1978; Ord. 2506, 1977; Ord. 2341, 1976; Ord. 1853, 1973].

#### 15.01.090 C 15.01.080 Park Site Review Process-

(A) (1)—The staff of the Parks, Open Space and Cultural Services Department shall prepare a park site review report Park Site Review Report as required by this subsection, whenever an application for one or more of the following permits or approvals is submitted in accordance with Chapter 18.10 SCCC of this Code for a parcel located within the "D" Combining District, and whenever the Parks, Open Space and Cultural Services Department Director, or a member of the Board of Supervisors acting pursuant to SCCC 13.10.418(A), determines that the parcel should be evaluated:

<del>(a)</del>—

- 1. A building permit for a new single-family dwelling or a new second unit;
- 2. (b)—A coastal development permit for a new single-family dwelling or a new second unit;
- 3. (c) A land division permit;
- 4. (d)—A commercial development permit;
- 5. (e)—A policy amendment; or
- 6. (f)—Any other development permit processed at Level V or greater.
- (B) (2)—The Parks and Recreation Commission and Board of Supervisors shall review this report the Park Site Review Report to determine County policy regarding dedication and/or purchase of all or part of the site, payment of in-lieu fees, improvement of the site by the applicant Applicant, or a combination of these.
  - (3) Residential development of a park site can be found consistent with the County General Plan only if:
    - (a) An appropriate park area is dedicated as part of the development; or

- (b) An appropriate alternative park site is designated by the Board of Supervisors through a General Plan amendment.
- (4) Park Site Review Factors.
- (C) (a) Park Site Review Factors. The Park Site Review Report shall analyze all of the following factors in regard to evaluating the suitability of a particular site for parkland purposes.
  - 1. The topography, soils, drainage, access, location, and general utility of the land in the development and land available for dedication;
  - 2. (b) Lands Whether the lands offered for dedication will substantially comply with the General Plan and the Local Coastal Program Land Use Plan, or identify suitable alternative park sites in the area are identified;
  - 3. (c) The size and shape of the development and land available for dedication;
  - 4. (d) Coordination of Whether dedications by several owners of <u>parcels</u> contiguous <u>parcels to the parkland to be dedicated</u> or <u>acquired</u>, or that are contiguous with existing <del>contiguous</del> public lands, <u>may be coordinated in order</u> to accomplish <del>useful</del> grouping of land that can maximize public benefit;
  - 5. (e) The area or local recreation or access facilities to be privately owned and maintained by the future residents of the development;
    - (f) Written recommendations from the Parks and Recreation Commission;
  - 6. (g)—Proximity of project areathe site to existing population centers;
    - (h) Specific and general needs related to area;
    - (i) The existing facilities and area;
  - 7. (j) The existing infrastructure and utilities on site, past and current structures on site, site history and potential hazards and potential remediation needed on the site:
  - 7.8. The activities, programs and projects of other agencies that relate to the use of the site for park purposes;
  - 9. (k) Development needs or the nature of improvements required. to make the site appropriate for park use or to develop to its full potential for park use.
  - 10. Other factors specific to the site and surroundings that affect its suitability for park use:
  - 11. Written recommendations from the Parks and Recreation Commission after review of the Park Site Review Report:

Ord.	Nο	)

(D) Public Access Review. Dedication of an easement for public access shall be required if adverse environmental impacts and use conflicts can be mitigated, as determined by the decision-making body, and if one of the following situations exists:

- (1) The parcel is designated as primary public shoreline access or as a location appropriate for neighborhood shoreline access in the Local Coastal Program Land Use Plan as adopted and amended at the time of the decision on dedication.
- (2) Dedication is required to protect established access which has been in long and continuous use by members of the public. Such use shall be determined by the decision-making body based upon public testimony.
- (3) The parcel is located within the Urban Services Line, and:
  - (a) It is between the first public roadway and the shoreline, and there is no dedicated public access to the shoreline within 650 feet; or
  - (b) It is inland of the first public road and residents have been using the property to gain access to the shoreline. Such use shall be determined by the decision-making body based on public testimony.
- (4) The parcel is located outside the urban services line, is between the first public road and the shoreline, and either (a) there is no dedicated public access to the shoreline within one-half mile; or (b) there is no other dedicated public access and the beach is less than one-half mile long.
- (5) The parcel is located within a designated trail corridor on the Local Coastal Program land use maps, or along an adopted trail route.
- (6) If the parcel is located on the shoreline, dedication of an easement for lateral beach or blufftop access shall also be required. [Ord. 4772 § 4, 2004; Ord. 3596 § 1, 1984; Ord. 3482 § 1, 1983; Ord. 3338 § 1, 1982; Ord. 3186 § 1, 1982; Ord. 3183 § 1, 1981; Ord. 3064, 1981; Ord. 2822, 1979; Ord. 2800, 1979; Ord. 2673, 1979; Ord. 2600, 1978; Ord. 2506, 1977; Ord. 2341, 1976; Ord. 1853, 1973].

#### 15.01.090 Review procedures.

(A) Owner Preference. Notwithstanding that the final decision will rest with the County, at the time of filing a tentative subdivision map or other development application, the owner shall, as part of such filing, indicate whether he prefers to dedicate land for park, recreation, or public access purposes, or pay a fee in lieu thereof, or do a combination of both. If the owner prefers

to dedicate land and improvements, he shall suggest the specific land and improvements he desires to provide.

(B) Determination. At the time of development approval, the approving body shall determine whether to require a dedication of land within the development, payment of a fee in lieu thereof, or a combination of both, and shall determine the specific location of land to be dedicated and/or, where the developer is entitled to a credit for improvements as provided in SCCC 15.01.080(B), the amount of fees to be paid. For development which only involves a division of land of less than 50 parcels, only the payment of fees shall be required unless dedication of land is necessary in order for the development to be consistent with the General Plan or Local Coastal Program Land Use Plan.

# 15.01.090 Fees in Lieu of Land Dedication.

- (A) A fee in lieu of land dedication shall be required when:
  - Dedication is impossible, impractical or undesirable as determined by both the Planning Director and Parks Director, or the County Board of Supervisors, as appropriate; or
  - 2. When the proposed subdivision contains fifty parcels of land or less.
- (B) The determination by the County as to whether land shall be dedicated, or whether a fee shall be charged, or a combination of the two, shall be final.

Ord.	No.	1

#### 15.01.100 Conveyance of land and fees.

- (A) Land. When land is to be dedicated for park purposes, it shall be conveyed to the County in fee. When an easement is required, the owner shall make an irrevocable offer of dedication to the County.
- (B) Fees. When a fee is required, it shall be paid to the County at the time of the issuance of a development permit (for mobile or home parks only) or building permit, or in the case of a land division, at the time the final map is recorded, whichever occurs first, after adoption of this section. [Ord. 3482 § 1, 1983; Ord. 3338 § 1, 1982; Ord. 3186 § 1, 1982; Ord. 3183 § 1, 1981;

Ord. 3064, 1981; Ord. 2822, 1979; Ord. 2800, 1979; Ord. 2673, 1979; Ord. 2600, 1978; Ord. 2506, 1977; Ord. 2341, 1976; Ord. 1853, 1973].

# 15.01.100 Formula for Calculation of Fees in lieu of Land Dedication.

- (A) General Formula. If either the Planning Director and Parks Director, or the Board of Supervisors determines that the dedication of land is not appropriate, the subdivider shall, in lieu of dedicating land, pay a fee equal to the estimated cost to the County of acquiring parkland with off-site improvements. The fee amount shall be the amount published in the County's general fee schedule at the time of final map or parcel map approval.
- (B) Alternative Formula. If the subdivider objects to the County's fee schedule, the subdivider may request the County to obtain an appraisal by a qualified real estate appraiser of the fair market value of the land which the subdivider would otherwise be required to be dedicated according to Section 15.01.060 plus a twenty percent factor to provide for off-site improvements. The appraiser will be an MAI appraiser mutually agreed upon by the county and the subdivider. All costs required to obtain such appraisal shall be borne by the subdivider.

The fee computation shall be based on the fair market value of buildable land within the subdivision. For purposes of this chapter, buildable land is defined as typical subdivision acreage, with a slope of less than fifteen percent, and located in other than an area on which building is excluded because of flooding, easements, or other restrictions. For purposes of determining fair market value pursuant to this subsection, the appraiser shall consider, among other things:

- 1. conditions of approval of the tentative map:
- 2. the general plan and zoning requirements for the area;
- 3. the location and site characteristics of the property; and
- 4. off-site and on-site improvements facilitating use of the property.

C	rc)	Ι.	N	0					)

#### 15.01.110 Trust, administration.

(A) Land and fees shall be held in trust by the County and administered by the Department of Parks, Open Space and Cultural Services with the approval of the Board of Supervisors.

Administration and use of land and fees may be transferred to a County service area, district, city or association by order of the Board of Supervisors. The Director of the Department of Parks, Open Space and Cultural Services will make an annual report on funds accrued with respect to the progress of the program for acquisition and development.

(B) With the approval of the Board of Supervisors, interest earned from fees held in trust by the County and administered by the Department of Parks, Open Space, and Cultural Services shall be utilized for the ongoing maintenance of the Countywide parks system and maintained

under the general supervision of the Auditor-Controller. [Ord. 4174 § 1, 1992; Ord. 3482 § 1, 1983; Ord. 3338 § 1, 1982; Ord. 3186 § 1, 1982; Ord. 3183 § 1, 1981; Ord. 3064, 1981; Ord. 2822, 1979; Ord. 2800, 1979; Ord. 2673, 1979; Ord. 2600, 1978; Ord. 2506, 1977; Ord. 2341, 1976; Ord. 1853, 1973].

#### 15.01.110 Procedure for Land Dedication or In Lieu Fee Determination

- (A) At the time of the approval or conditional approval of the tentative map, the approving body shall determine, after a report and recommendation from the Planning Director, whether land, or in-lieu fees or a combination of land and fees, shall be dedicated and/or paid by the subdivider, as applicable.
- (B) The report and recommendation from the Planning Director shall be supported by the recommendation from the Parks Director.
- (C) The approving body may approve, modify, or disapprove the recommendation of the Planning Director, provided however, any modification of the proposed recommended condition not previously considered by the Planning Director shall first be referred back to the Planning Director for a report and further recommendation. The Planning Director shall report back to the approving body within thirty days. After receipt and consideration of the report, or after thirty days have passed in the event no report is received, the approving body may adopt the condition.
- (D) The recommendation of the Planning Director shall include the following:
  - 1. the amount of land required; or
  - 2. that a fee be charged in lieu of land; or
  - 3. that a combination of land and a fee be required; and
  - 4. the location of the parkland and, where appropriate, the siting and conceptual design of the park facilities appurtenant thereto, to be dedicated or used in lieu of fees; and
  - 5. the approximate time when the development of the park or recreation facility shall commence.

Ord.	No.	)
------	-----	---

#### 15.01.0120 Schedule for Land Dedication and Payment of In-Lieu Fee.

At the time of the recording of the Final Map or Parcel Map, the subdivider shall dedicate the
land and/or pay the fees as determined by the County. At the discretion of the County, fees may
be required to be paid prior to issuance of any building permit for any structure in the
subdivision instead of at the time of recording of the Final Map or Parcel Map.

Ord.	No.		)

#### 15.01.130 Use of In-Lieu Fees.

- (A) Fees determined pursuant to Subsection 15.01.100 of this Chapter shall be paid to the County and shall be deposited into the County Parks Subdivision Park Dedication Fund or its successor, except for areas within a Recreation District where fees shall be deposited into the Subdivision Park Dedication Fund for that Recreation District or their successors.

  Money in these funds, including accrued interest, shall be expended solely for acquisition or development of park land or improvements related thereto. Collected fees shall be appropriated or paid for a specific project to serve residents of the subdivision in a budgetary year within five years upon receipt of payment or within five years after the issuance of building permits on one-half of the lots created by the subdivision, whichever date occurs later.
- (B) If such fees are not committed, these fees shall be distributed and paid to the then recorded owners of the subdivision in the same proportion that the size of their lots bears to the total area of all lots in the subdivision.
- (C) The Parks Director shall report to the Board of Supervisors at least annually on income, expenditures and status of the County Parks Subdivision Park Dedication Fund.

Ord	NΙο	١
Ora	INO.	)

# 15.01.140 **Exemptions**

The provisions of this Chapter do not apply to non-residential subdivisions, and do not apply to condominium projects or stock cooperatives which consist of the subdivision of airspace in an existing apartment building which is more than five years old when no new dwelling units are added.

10	1	NI-	١
$(\mathbf{U})$	ra.	No.	

#### 15.01.150 Change of Site

If, during the ensuing time between dedication of a parcel land for park purposes and commencement of first stage development, circumstances arise which indicate that another site would be more suitable for local park or recreational purposes serving the subdivision and the neighborhood (such as receipt of a gift of additional park land or a change in school location), that parcel of land may be sold upon the approval of the Board of Supervisors with the resultant funds being used for purchase of the more suitable site.

10	)rd	No.	)
1	лu.	INO.	,

# **SECTION III**

<u>Sections 15.03.010, 15.03.020, 15.03.030, 15.03.040, 15.03.050, 15.03.060, 15.03.070, 15.03.080, 15.03.090, and 15.03.100 of the Santa Cruz County Code are hereby added to read as follows:</u>

# CHAPTER 15.03 PARKS AND RECREATION DEVELOPMENT IMPACT FEES

<u>Sections</u>	
<u>15.03.010</u>	Findings and purpose.
15.03.020	Scope.
15.03.030	Definitions.
15.03.040	Requirement of fees or exactions for permits.
15.03.050	Exemptions.
15.03.060	Purpose and use of fees and exactions.
15.03.070	Amounts and standards for fees and exactions.
15.03.080	Timing of payment.
15.03.090	Trust administration.
15.03.100	Refunds.

## 15.03.010 Findings and purpose.

The Board of Supervisors of the County of Santa Cruz hereby finds and declares as follows:

- (A) This chapter is adopted under the police power of the County of Santa Cruz and pursuant to the authority of Article XI, Sections 5 and 7 of the California Constitution, Chapter 5 of Division 1 of the Government Code ("Mitigation Fee Act"), commencing with Section 66000, collectively and separately.
- (B) California Government Code Section 66000 et seq. allows local governments to impose impact fees on New Development in order to recover the cost of improvements that are needed to serve that New Development.

- (C) The Parks, Recreation, and Public Facilities Element of the County General Plan and Local Coastal Program includes objectives, policies, and programs requiring the establishment a system of regional, community, neighborhood and rural parks, open spaces, trails, and coastal access facilities to serve residents, employees and visitors to Santa Cruz County.
- (D) The County's General Plan and Local Coastal Program Land Use Plan include policies which require that development proceed in a manner consistent with the provision of adequate services.
- (E) In compliance with Government Code Sections 66001 (a)(1) and (a)(2), the Board of Supervisors hereby identifies that the purpose of the parks and recreation development impact fee is to mitigate the demand for additional park and recreation facilities in the County generated by new development and to implement the park and recreation policies of the County General Plan and Local Coastal Program. The intent of this chapter is not to raise general revenues. Instead, the intent is to secure funds to meet the demand for new parks and recreational facilities created by New Development, new residents, employees and visitors.
- (F) The County desires to establish a parks and recreation development impact fee schedule that will ensure that all new private development pays its fair share cost to enable the County to continue to provide its current level of park service and cover the marginal cost of acquiring land for parks and constructing recreation facilities that are needed to serve the demand generated by New Development.
- (G) In accordance with Section 66001, subdivision a, paragraph 2 of the Mitigation Fee Act, the fees collected pursuant to this ordinance shall be used to acquire land for parks and to construct capital improvements, such as playing fields, trails, and other recreational facilities throughout the County, and shall be used to fund administrative costs associated with the parks and recreation development impact fee program.
- (H) Pursuant to the Mitigation Fee Act, a technical report "Parks and Recreation

  Development Impact Fee Study" has been prepared and approved by the Board of

  Supervisors in support of establishing parks and recreation development impact fees to

  mitigate the additional demand for additional park land and recreation capital facilities.

In compliance with Government Code Sections 66001, the Board of Supervisors hereby determines that there is a reasonable relationship between the fee's use and the type of Development Project upon which the fee is imposed, as follows: The fee shall be imposed upon residential and nonresidential Development Projects because New Development adds new residents, new employees and accommodates new visitors. And, it has been demonstrated through a park intercept study conducted by the County that County parks serve a broad population, including residents of the County, people who work in the County, and visitors to the County.

- (I) In accordance with Section 66001, subdivision a, paragraph 4 of the Mitigation Fee Act, the Parks and Recreation Development Impact Fee Study demonstrates that there is a reasonable relationship between the amount of the Park and Recreation Development Impact Fees and the cost of park facilities attributable to the development upon which the fee is proposed.
- (J) A developer voluntarily choosing to create New Development will increase the demand for additional parkland and recreational facilities throughout the County. County policies require that New Development mitigate the resulting adverse impact on the park system, in the form of increased demand for park and recreation facilities generated by cumulative development as a condition of project approval. New Development benefits by virtue of the value of new park and recreation facilities and increased recreation opportunities to persons residing in, employed at, doing business or visiting in such New Development, and hence County policy requires such New Development to pay its fair share of the costs through an assessment of fees or exactions reasonably related to the increased demand for new parkland and recreational facilities use that development is likely to create over its useful life.
- (K) Park and recreation fees are necessary to enable New Development to pay for the increasing costs of the County's system of neighborhood, community, rural and regional parks, open spaces, trails and coastal access facilities on a marginal cost basis. The fees established by this chapter are consistent with the County General Plan and Local Coastal Program, and Government Code Sections 65913 through 65913.8 and 66000 through 66009, including those provisions thereof which involve the housing needs described in the Housing Element of the County General Plan.

[Ord.	).
-------	----

#### 15.03.020 Scope.

This Chapter establishes parks and recreation development impact fees to expand the County's system of parks and recreation facilities through an assessment on new Development Projects authorized through the approval of building permits for commercial and residential development in the unincorporated portions of the County of Santa Cruz.

This Chapter further provides for the establishment of five separate parks and recreation trust funds ("Mitigation Fee Act Park Dedication Funds") to receive the collected revenue and authorizes the Board of Supervisors to establish by resolution the amount of the fees to be assessed, subject to periodic review and adjustment. This Chapter shall apply to all private development excluding exemptions identified in subsection 15.03.050.

[Ord.	ı
JOIU.	ŀ

#### <u>15.03.030</u> Definitions.

<u>For the purposes of this Chapter, the following words and phrases shall have the meanings set forth below:</u>

"Accessory Dwelling Unit" means an attached or detached residential dwelling unit which provides complete independent living facilities for one or more persons, as defined under Section 13.10.700.

"Affordable Housing" shall mean housing with recorded affordability covenants that restrict the occupancy of the homes to Very Low, Low, and Moderate Income Households, and limit the price/rent of the housing.

"Applicant" means any person or other legal entity which allies to the County for approval of a Development Project.

"Development Project" means a proposal for the development, or use of land, as defined in the Mitigation Fee Act, requiring the granting of an entitlement, whether residential, nonresidential or both, within the land use jurisdiction of the County of Santa Cruz. A Development Project includes (without limitation) a minor land division, subdivision, building permit, commercial or residential development permit, permit for a phased project, permit for conversion of an existing use to a different use, and permit for expansion of a use.

<u>"Fee" means a park and recreation development impact fee imposed by the County in accordance with this chapter.</u>

<u>"Livable Square Footage" shall mean habitable floor area as defined by County Planning Department and under Section 13.10.700</u>

"Mitigation Fee Act Park Dedication Fund" means one of the trust funds to which park and recreation development impact Fees collected from Development Projects will be deposited.

There is one specific Mitigation Fee Act Park Dedication Fund for each Recreation District, and one County Parks Mitigation Fee Act Park Dedication Fund for Development Projects located outside of any of the four Recreation Districts or incorporated cities.

"New Development" shall mean any private Development Project that creates net additional square footage. With respect to residential development, "New Development" shall mean the creation of net additional Livable Square Footage, which excludes the square footage of garages. With respect to non-residential development, "New Development" shall mean any private development that creates net additional gross building area, excluding garage square footage.

Santa	eation District" shall mean any one of four independent park and recreation districts within Cruz County including the Boulder Creek Recreation District, the Alba Recreation District, oal Cliffs Recreation District and the La Selva Beach Recreation District.  .].
<u>15.03.</u>	040 Requirement of Fees or exactions for permits.
<u>(A)</u>	General. Unless otherwise exempted, each Applicant for County approval of a  Development Project shall pay a parks and recreation development impact Fee or exaction (including, without limitation, payment of a Fee, or arrangement of an approximately equivalent exaction) in the manner and amount determined from time to time by resolution of the Board of Supervisors.
<u>(B)</u>	The obligation to pay impact Fees pursuant to this chapter shall not replace an Applicant's obligation to mitigate the Development Project's impacts in accordance with other requirements of state or local law.
<u>(C)</u>	New Residential Dwelling Units or Parcels. The Fee or exaction for a new residential dwelling unit or parcel shall be imposed on a per-Livable Square-Foot basis as established for the appropriate category of use in the currently applicable unified fee schedule.
<u>(D)</u>	New Residential Additions. The Fee or exaction for a residential addition which will create additional Livable Square Footage shall be charged on the addition only for each additional —Livable Square-Foot based on the Fee as established for the appropriate category of use in the currently applicable unified fee schedule.
<u>(E)</u>	New Nonresidential Development. The Fee or exaction for a new non-residential development shall be imposed on a per-square-foot of gross building area basis as established for the appropriate category of use in the currently applicable unified fee schedule.
<u>(F)</u>	New Nonresidential Additions. The Fee or exaction for nonresidential additions shall be imposed on the addition only for each additional square foot of new nonresidential space based on the Fee for the appropriate category of use in the currently applicable unified fee schedule.
(Ord.	<u> </u>

**67** 

15.03.050 Exemptions.

The following exemptions from the requirements for Fees and exactions imposed pursuant to SCCC 15.03.040 shall apply:

- (A) Affordable Housing rental units that are deed restricted to ensure the units are affordable to and occupied by households whose incomes are at or below 80% of the Area Median Income (as established by HUD and adopted in the Santa Cruz County Affordable Housing Guidelines). The term of affordability must be no less than 55 years to ensure compliance with affordability requirements.
- (B) The repair, remodel, modification, reconstruction or replacement of a residential or nonresidential building substantially equivalent to the preexisting building, provided that no additional square footage is added.
- (C) Public Projects. Projects undertaken by a public agency except projects undertaken by a private developer on public property, and except property not used exclusively for a governmental purpose.
- (D) Projects for which issuance of a Building Permit was complete prior to the effective date of the ordinance codified in this section.
- (E) Temporary Mobile Home Occupancy. The temporary occupancy of a mobile home not situated in a mobile home park.
- (F) Approved projects that have a Development Agreement or Vesting Tentative Map, unless the provisions of the documents allow the application of such Fees. A credit will be given against this Fee for the actual cost of public parks included in a development.
- (G) Accessory Dwelling Units with less than 750 square of Livable Square Footage.

(Ord.\_\_\_)

#### 15.03.060 Purpose and use of Fees and exactions.

- (A) In compliance with Government Code Sections 66001 (a)(1) and (a)(2), the Board of Supervisors hereby identifies the purpose of the Fee and the use to which the Fee is to be put, as follows: All park and recreation Fees or exactions imposed as mitigation measures pursuant to this Chapter shall be used for the purpose of expanding the park and recreation facilities in the County of Santa Cruz in order to mitigate the demand generated by New Development.
- (B) Parks and recreation development impact Fees and exactions collected under this

  Chapter shall be used to fund the acquisition of land and construction of improvements

- for neighborhood, community, rural and regional parks, open spaces, trails, and coastal access facilities in order to mitigate the marginal demand created by New Development.
- (C) In compliance with Government Code Sections 66001(a)(3) and (a)(4), the Board of Supervisors hereby determines that there is a reasonable relationship between the Fee's use and the type of Development Project upon which the Fee is imposed, and between the need for park and recreation facilities and the type of Development Project upon which the Fee is imposed, as follows: The Fee shall be imposed upon residential and nonresidential Development Projects because New Development adds new residents, new employees and accommodates new visitors. And, it has been demonstrated through a park intercept study conducted by the County that County parks serve a broad service population, including residents of the County, people who work in the County, and visitors to the County.

[Ord.	1.

# 15.03.070 Amount and standards for Fees and exactions.

- (A) Amount of Monetary Fee.
  - 1. In compliance with Government Code Section 66001 (b), the Board of Supervisors hereby determines that there shall be a reasonable relationship between the amount of any Fee or exaction imposed as a mitigation measure pursuant to this chapter and the cost of additional park and recreation facilities reasonably attributable to the development on which the Fee is imposed. This shall be accomplished by determining the costs of acquiring parkland and developing facilities projected to be needed as a result of development authorized under the County General Plan and Local Coastal Program.
  - 2. The specific amount of monetary Fees or exactions for park and recreation facilities shall be established annually by resolution of the Board of Supervisors and made a part of the County's unified fee schedule.
  - 3. The applicable Fee shall be the Fee published in the County's master fee schedule at the time that the Applicant submits a building permit application.
  - 4. The Fee shall be adjusted annually for inflation using the Engineering News-Record Construction Cost Index or its equivalent.
  - <u>5. Every five years, the Board of Supervisors shall review the park and recreation</u> <u>improvement Fees to determine whether the Fee amounts are reasonably related to the</u> <u>impacts of New Developments and whether augmentation of County's park system is</u> <u>still needed.</u>

6. Every five years, the Board of Supervisors shall review and adjust the parks and recreation development impact Fees to represent changes in the estimated cost of augmenting the park system to be financed by such Fees, and the reasonable relationship between the park and recreation needs and the impacts of the various types of development for which application is pending or projected under the County General Plan and Local Coastal Program and for which the park and recreation Fees and exactions are imposed.

# (B) Alternative Exaction and Credits.

Upon approval by the Board of Supervisors, a Development Project may satisfy the requirement for the payment of the parks and recreation development impact Fee by agreeing to dedicate land for parks, participate in the construction or establishment of park and recreation facilities, or a combination thereof. Such participation shall, by type and cost, bear a reasonable relationship to the Fee required, as determined by the Parks Director. Construction cost indices, prevailing wage rates, and the best available index of costs of equipment and supplies shall be utilized to determine the level of participation needed to satisfy the Fee otherwise required.

10		١.
// \	ra	١ ١
(O	11.	,

#### 15.03.080 Timing of payment

- (A) The parks and recreation development impact Fees owed by New Development shall be paid in full prior to the issuance of the building permit required for that unit of development.
- (B) In specific situations of economic hardship, as determined by the Planning Director, the Planning Director may allow deferment of payment of parks and recreation development impact fees until project construction. Fees must be paid in full prior to final building inspection.

O		-	
11	ra	_	
-	ıu		Ι.

#### 15.03.090 Trust administration.

(A) Fees or exactions collected as mitigation measures pursuant to this chapter, along with any interest earned thereon, shall be held in five (5) separate Mitigation Fee Act Park Dedication Funds, corresponding to five different geographic areas within the county.

The trust funds will be maintained by the County Auditor-Controller in trust for park and recreation purposes. Funds collected in each of the four (4) Recreation Districts will be administered by the County Auditor-Controller and transferred to each recreation and park district upon request.

- (B) Funds in the County Parks Mitigation Fee Act Park Dedication Fund shall be administered by the Department of Parks, Open Space, and Cultural Services, with the approval of the Board of Supervisors, and shall be administered in compliance with Government Code Section 66006.
- and recreation system which may be funded by the Fees or exactions collected. Funds in the Countywide Park and Recreation Trust Fund may be expended only for those purposes identified and expressly authorized by the Board of Supervisors, acting in its discretionary capacity. All expenditures from the trust fund shall be deemed to have been made from the Fees and/or exactions collected earliest in time. The five year report shall include the purpose to which the Fee is to be put; demonstrate a reasonable relationship between the Fee and the purpose for which it is charged; identify all sources and amounts of funding anticipated to complete target eligible improvements; designate the approximate dates on which the additional funds sufficient for completing the target eligible improvements are expected to be deposited into the account.
- (D) The Department of Parks, Open Space, and Cultural Services shall make an annual report to the Board of Supervisors within 180 days after the last day of the fiscal year which will include at a minimum:
  - a. A description of the type of the Fee and the amount of the Fee
  - b. The beginning and ending balance of the fund
  - c. The amount of Fees collected and interest earned
  - d. Identification of the improvements constructed
  - e. The Fees expended to construct the improvement
  - f. The percentage of total costs funded by the Fee
  - g. The approximate date by which any construction of public improvement will commence if the County determines that there is sufficient funds to complete an incomplete public improvement
  - h. A description of each interfund transfer or loan made from the account

Such annual report shall also analyze whether any Fee or portion thereof remains unexpended or uncommitted five or more years after the deposit thereof and if such Fee or portion thereof does so remain, the annual report shall identify the purpose to which the Fee is to be put and demonstrate a reasonable relationship between the Fee and the purpose for which it was charged. The Board of Supervisors shall annually review such report and make findings as to its accuracy. Additionally, the Board of Supervisors shall annually, as part of its budget process, or otherwise, budget or appropriate all Fees collected for various park and recreation capital facility expenditures, which shall cause such Fees to be deemed committed.

[Ord.											)	
	_	_	_	_	_	_	_	_	_	 _		=

### 15.03.100 Refunds.

- (A) If a development approval is vacated or voided effective as of the date of its approval, and not if it is revoked, and if the County has collected park and recreation impact Fees or exactions therefor, upon the request of the Applicant, the Board of Supervisors shall order the Fees or exactions returned to the Applicant, exclusive of land dedication.
- (B) Fees or exactions collected pursuant to this chapter which remain unexpended or uncommitted five or more years after their deposit may be refundable pursuant to Government Code Section 66001(e), with interest accrued.

	[Ord	.1	١.
--	------	----	----

### **SECTION IV**

Sections 15.05.010, 15.05.020, 15.05.030, 15.05.040, 15.05.050, 15.05.060, and 15.05.070 of the Santa Cruz County Code are hereby added to read as follows:

### **CHAPTER 15.05**

### TRAIL AND COASTAL ACCESS DEDICATION, STANDARDS AND REVIEW

# Sections15.05.010Purpose15.05.020Definitions15.05.030Amendment15.05.040Conformance with General Plan and Local Coastal Program15.05.050Trail and Coastal Access Dedication15.05.060Trail and Coastal Access Standards15.05.070Trail and Coastal Access Review Process

### 15.0105.010-\_Purpose-

- (A) The purpose of this chapter is to implement the park, recreation, open spacetrail and publicoastal access dedication, standards and review policies of the General Plan and Local Coastal Program Land Use Plan by providing for the orderly development of local parktrail and recreation coastal access facilities to serve the residential communities of the County-and public access facilities to serve local residents and visitors to the County. It is the intent of the County to assure the continued availability of adequate recreational landtrail and coastal access facilities concurrent with the anticipated population increases and the reduction in other forms of open space lands in the urban and rural areas of the County.
- (B) This chapter provides an important element in the County programs to provide neighborhood parkstrails and coastal access facilities conveniently located and accessible to serve local urbanized neighborhoods and centers of rural settlement; to establish a Countywide system of hiking and equestrian trails to provide access to various parks, recreation areas, riparian corridors, beaches, and open space areas; to provide for public access and use of the coastal beach and bluff areas; and to protect existing accessways and trails that have been used by the public. [Ord. 3482 §-1, 1983; Ord. 3338 §-1, 1982].

### 15.01.04005.020 Definitions.

All terms used in this chapter shall be as defined in the General Plan and Local Coastal Program Land Use Plan glossaries. [Ord. 3482 § 1, 1983; Ord. 3338 § 1, 1982].

### 15.<del>01.030-05.030</del> Amendment-

Any revision to this chapter which applies to the Coastal Zone shall be reviewed by the Executive Director of the California Coastal Commission to determine whether it constitutes an amendment to the Local Coastal Program.

When an ordinance revision constitutes an amendment to the Local Coastal Program, such revision shall be processed pursuant to the hearing and notification provisions of Chapter-13.03\_SCCC and shall be subject to approval by the California Coastal Commission. [Ord. 3482 §-1, 1983; Ord. 3338 §-1, 1982].

### 15.01.04005.040 Conformance with General Plan and Local Coastal Program.

The park, recreation, and publictrail and coastal access facilities hereby required shall conform to the Santa Cruz County General Plan including its various elements, and the Local Coastal Program Land Use Plan, as adopted and amended at the time of decision on dedication or fees. [Ord. 3482 § 1, 1983; Ord. 3338 § 1, 1982; Ord. 3186 § 1, 1982; Ord. 3183 § 1, 1981; Ord. 3064, 1981; Ord. 2822, 1979; Ord. 2800, 1979; Ord. 2673, 1979; Ord. 2600, 1978; Ord. 2506, 1977; Ord. 2341, 1976; Ord. 1853, 1973].

### 15.01.060 (B)15.05.050 Trail and Coastal Access Dedication

- (A) Trail and Beach Coastal Access Dedication. As a condition of approval for any permit for a residential, commercial, or industrial project, an owner shall be required to dedicate an easement for trail or beach coastal access if necessary to implement the General Plan or the Local Coastal Program Land Use Plan, and only if the requirement for dedication complies with California Government Code Sections 65909(a) and 66475.4(b), and 66478.1 et seq. for land divisions. [Ord. 4836 § 119, 2006;\* Ord. 4396 § 3, 1995; Ord. 4346 § 64, 1994; Ord. 4318 § 1, 1994; Ord. 3684 § 1, 1985; Ord. 3482 § 1, 1983; Ord. 3338 § 1, 1982; Ord. 3186 § 1, 1982; Ord. 3183 § 1, 1981; Ord. 3064, 1981; Ord. 2822, 1979; Ord. 2800, 1979; Ord. 2673, 1979; Ord. 2600, 1978; Ord. 2506, 1977; Ord. 2341, 1976; Ord. 1853, 1973].
  - \* Code reviser's note: Ord. 4836 had two sections numbered "119."

# 15.01.070 Park dedication <u>05.060 Trail</u> and <u>public access standards</u>. <u>Coastal Access</u> <u>Standards</u>

### (BA) Trails.

- 1. (1)—Where dedication is required for public access, the following minimum requirements shall apply:
  - a. (a)—Shoreline access easements shall be a minimum of five ten feet wide.
  - b. (b)—Easements along proposed trail corridors or adopted trail corridors, or for blufftop lateral access, shall be a minimum of 10 feet wide.
- 2. (2)—The County may require a wider easement if necessary to accommodate the intended type and level of use.
- 3. (3)—Trail easements may be located within open space areas required by the zone district regulations. Where a trail easement is required on developable land, this land shall be used in calculating the number of dwelling units allowed. Trail easement dedication requirements shall be in addition to any parkparkland dedication requirements.

### (CB) Lateral Access.

- (1) Beach-Coastal lateral access easements shall include the entire sandy beach area, and shall include the area up to the first line of terrestrial vegetation or up to the base of the bluffs, or if a seawall is present, up to the base of the seawall, where present.
- (2) This land Coastal lateral access easements shall be in addition to any other dedication or setbacks or open space areas required by the zone district regulations and shall not be used in calculating the dwelling units allowed. [Ord. 4496-C § 78, 1998; Ord. 3684 § 2, 1985; Ord. 3482 § 1, 1983; Ord. 3338 § 1, 1982; Ord. 3186 § 1, 1982; Ord. 3183 § 1, 1981; Ord. 3064, 1981; Ord. 2822, 1979; Ord. 2800, 1979; Ord. 2673, 1979; Ord. 2600, 1978; Ord. 2506, 1977; Ord. 2341, 1976; Ord. 1853, 1973].

### 15.090 (D) 15.05.070 Trail and Coastal Access Review Process

<u>(A)</u> Public Access Review. Dedication of an easement for public access shall be required if adverse environmental impacts and use conflicts can be mitigated, as determined by the decision-making body, and if one of the following situations exists:

- 1. (1)—The parcel is designated as primary public shoreline access or as a location appropriate for neighborhood shoreline access in the Local Coastal Program Land Use Plan as adopted and amended at the time of the decision on dedication.
- 2. (2)—Dedication is required to protect established access which has been in long and continuous use by members of the public. Such use shall be determined by the decision-making body based upon public testimony.
- 3. (3)—The parcel is located within the Urban Services Line, and:
  - a. (a)—It is between the first public roadway and the shoreline, and there is no dedicated public access to the shoreline within 650 feet; or
  - b. (b)—It is inland of the first public road and residents have been using the property to gain access to the shoreline. Such use shall be determined by the decision-making body based on public testimony.
- 4. (4)—The parcel is located outside the urban services line, is between the first public road and the shoreline, and either (a) there is no dedicated public access to the shoreline within one-half mile; or (b) there is no other dedicated public access and the beach is less than one-half mile long.
- 5. (5)—The parcel is located within a designated trail corridor on the Local Coastal Program land use maps, or along an adopted trail route.
- (6)—If the parcel is located on the shoreline, dedication of an easement for lateral beach or blufftop access shall also be required. [Ord. 4772 § 4, 2004; Ord. 3596 § 1, 1984; Ord. 3482 § 1, 1983; Ord. 3338 § 1, 1982; Ord. 3186 § 1, 1982; Ord. 3183 § 1, 1981; Ord. 3064, 1981; Ord. 2822, 1979; Ord. 2800, 1979; Ord. 2673, 1979; Ord. 2600, 1978; Ord. 2506, 1977; Ord. 2341, 1976; Ord. 1853, 1973].



## **KEYSER MARSTON ASSOCIATES**

# DRAFT PARKLAND DEDICATION IN-LIEU FEE AND PARKS AND RECREATION DEVELOPMENT IMPACT FEE STUDY

Prepared for:
County of Santa Cruz

Prepared by:

**Keyser Marston Associates, Inc.** 

January 2021

### **TABLE OF CONTENTS**

I.	INTRODUCTION, SUMMARY OF CURRENT PROGRAM, RESULTS, AND	4
	RECOMMENDATIONS	
	B. County's Objectives for Updating its Parks Dedication and Fee Program	
	C. Report Background and Legal Context	
	D. Facility Standards and Cost Allocation Approach	
	E. Maximum Fee Schedules	
	F. Fee Indexing	
	•	0
II.	DETERMINATION OF QUIMBY PARKLAND DEDICATION REQUIREMENT AND IN- LIEU FEES	7
III.	MITIGATION FEE ACT NEXUS FINDINGS	
111.	A. Purpose	
	B. Use of Fee	
	C. Relationship	
	D. Need	
	E. Proportionality	9
IV.	DEMAND FOR NEW PARK AND RECREATION FACILITIES AND SUPPORTED	
	IMPACT FEE AMOUNTS	10
	A. Service Population for Parkland Dedication and In-lieu Fees	10
	B. Service Population for Parks and Recreation Development Impact Fees	11
	C. Parks and Recreation Facility Inventory and Standards	
	D. Parkland Development Costs	13
	E. Park and Recreation Facilities Needed to Accommodate New Residential	
	Development	
	F. Residential and Employment Densities per Square Foot of Development	
	G. Maximum Supported Residential Parks and Recreation Development Impact Fee	15
	H. Maximum Non-Residential Parks and Recreation Development Impact Fees Supported by Nexus Analysis	16
V.	USE OF FEE REVENUE	17
VI.	IMPACT FEES IN NEIGHBORING CITIES, MAXIMUM SUPPORTED FEES, AND	
	RECOMMENDED FEES	18
	A. Park and Recreation Fees in Neighboring Jurisdictions	
	B. Maximum and Recommended Parks and Recreation Development Impact Fees	19
VII.	FEE PROGRAM IMPLEMENTATION AND ADMINISTRATION	20

APPENDIX A: Park Inventory, Land Sales, Park Facility Development Costs2	22
APPENDIX B: Park User Survey	<b>1</b>
APPENDIX C: 2020/21 Capital Improvement Program County of Santa Cruz3	6

# I. INTRODUCTION, SUMMARY OF CURRENT PROGRAM, RESULTS, AND RECOMMENDATIONS

This Parkland Dedication In-lieu Fee and Parks and Recreation Development Impact Fee Study (Report) provides the County of Santa Cruz (County) with the necessary technical documentation to support updating its current Park Dedication Fee to fund parks and recreation capital facilities, including land acquisition, parks improvements and facilities. The study has been prepared by Keyser Marston Associates, Inc. (KMA).

### A. Summary of Current Program

The County currently requires as a condition of approval of any permit to build a single family residential unit, multi-family structure, visitor accommodation structure, mobile home park, or to construct an addition to an existing dwelling unit that will create additional bedrooms, and as a condition of approval of a tentative map of any land division, an owner to dedicate land, pay a fee in-lieu thereof, or do a combination of both, for park and recreation purposes. The parkland dedication requirement is 400 square feet of developable parkland improved for park use for every single family dwelling unit or 300 square feet for every multi-family dwelling unit, mobile home, or visitor accommodation unit. The current fee schedule¹ specifies fees for nineteen (19) different unincorporated areas within the County. The fees range from \$434.00 to \$1,000 per bedroom. The County has the final discretion regarding whether the obligation is met through dedicating land or paying fees.

The in-lieu fees are used to acquire land and construct park and trail improvements to meet the County's per capita parks service standards, which are contained in the County's General Plan. The General Plan, which was last updated in 1994, states that the County should provide and maintain a system of neighborhood, community, rural and regional park and recreational facilities throughout the County based on the following standards;

- 5 to 6 acres of usable rural parkland per 1,000 residents in rural areas;
- 3 acres of usable neighborhood parks per 1,000 residents in non-rural areas; and
- 2 to 3 acres of usable community parks per 1,000 residents in non-rural areas.

In total, the General Plan's service standards equal approximately 5 to 6 acres of parkland per 1,000 residents. The General Plan identifies 15 planning areas, and there are also four independent park and recreation districts in the unincorporated County. In-lieu fees collected in each of the recreation district boundaries are transferred to that recreation district. Under the County's current program, fee revenue collected in each planning area is only used to fund improvements within that area. As the County has grown over time and the qualities of each community has evolved, this system has proven to be inefficient and limits the efficacy of the

\_

<sup>&</sup>lt;sup>1</sup> Fee schedule is provided in Appendix Table A-1.

County's parks program. As a result, the County desires for fee revenues collected in areas outside of one of the four recreation districts to be deposited into a single account and be used to fund priority parks throughout the County.

### B. County's Objectives for Updating its Parks Dedication and Fee Program

The County's primary objectives for updating its Parks Dedication and Fee Program are as follows:

- Ensure that the impact fee requirements on non-subdivision projects are consistent with the provisions of the California Mitigation Fee Act (AB 1600 et.seq.);
- Ensure that the parkland dedication and in-lieu fee requirements for subdivision developments are consistent with the provisions of the Quimby Act (Section 66477 of the California Government Code) as well as the California Mitigation Fee Act (Section 66000 et seq.of the California Government Code);
- Establish a fee on hotel and motel development to fund improvements to serve the demand generated by non-resident visitors to Santa Cruz County, which has been demonstrated by a recent survey of park users conducted at County parks;
- Establish fees on commercial, office and industrial development to fund improvements to serve the demand generated by employees in Santa Cruz County, which as been demonstrated by a recent survey of park users conducted at County Parks;
- Update fee levels to align them with current land acquisition and park development costs;
- Modify the application of fees on non-subdivision residential development from per bedroom to per square foot of livable building area;
- Modify the application of fees on subdivision residential development from per bedroom to per residential unit; and
- Improve the efficiency of use of fee revenue and prioritization of improvements by establishing a single fund for the parks and recreation development impact fees collected outside of the four recreation district boundaries, which will enable the County to use collected fees on eligible improvements throughout the County.

### C. Report Background and Legal Context

1. The California Mitigation Fee Act (AB 1600)

The Mitigation Fee Act (Section 66000 – 66008 of the California Government Code) permits local jurisdictions to adopt parks and recreation development impact fees on new development to fund the associated, additional costs of providing parks and recreation capital facilities.

This Report provides the necessary technical analysis to support a schedule of fees to be established by an Impact Fee Ordinance and Resolution. The Mitigation Fee Act allows the County to adopt by Resolution a fee schedule consistent with the supporting technical analysis and findings provided in this Report. The Resolution's approach to setting the fee allows periodic adjustments of the fee amount as may be necessary over time, without amending the enabling Ordinance.

The technical analysis in this Report estimates the parks and recreation facility fee schedule that will fund new development's "fair share" contribution to future County investments in parks. The key requirements of the Mitigation Fee Act that determine the structure, scope, and amount of the proposed fee program are as follows:

- Collected for Capital Facility and Infrastructure Improvements. Development impact fee revenue can be collected and used to cover the cost of capital facilities and infrastructure required to serve new development and growth in the County. However, impact fee revenue cannot be used to cover the operation and maintenance costs of these or any other facilities and infrastructure.
- Cannot Fund Existing Needs. Impact fee revenue cannot be collected or used to cover deficiencies in existing County capital equipment and facilities. The portion of capital costs required to meet the needs of the County's existing population must be funded through other sources. Capital facility investments that increase service standards for existing and new development must be split on a "fair share" basis according to the proportion attributable to each.
- Must be Based on a Rational Nexus. An impact fee must be based on a reasonable nexus, or connection, between new growth and development and the need for a new facility or improvement. As such, an impact fee must be supported by specific findings that explain or demonstrate this nexus. In addition, the impact fee amount must be structured such that the revenue generated does not exceed the cost of providing the facility or improvement for which the fee is imposed.

The County can choose to charge parks and recreation development impact fees below the maximum, supportable fee schedule. Such downward adjustments in the fee schedule, if

selected, are typically based on policy considerations related to considerations of development feasibility and fee levels in peer cities.

### 2. Quimby Act (Section 66477 of the California Government Code)

The County's current program is based on the provisions of the Quimby Act. In summary, the Act requires residential projects that require approval of a tentative map or parcel map to either dedicate land, pay a fee in lieu of dedication, or both. The fees may be used to develop new or rehabilitate existing neighborhood or community parks or recreational facilities within the neighborhood that serves the project. The dedication of land, or the payment of fees, or a combination of both, cannot exceed the proportionate amount necessary to provide three (3) acres of neighborhood and community park area per 1,000 persons to reside within the subdivision, unless the amount of existing neighborhood and community park area within the jurisdiction exceeds the limit, in which case the jurisdiction may adopt a higher standard not to exceed five (5) acres per 1,000 per thousand residents expected to reside within the subdivision. The dedication and fee amounts are to reflect the residential density of the subdivision and the average number of persons per household.

### D. Facility Standards and Cost Allocation Approach

A facility standard is a policy that indicates the amount of facilities required to accommodate service demand. Examples of facility standards include building square feet per capita and park acres per capita. Standards may also be expressed in monetary terms such as the replacement value of facilities per capita. The adopted facility standard is an important component in determining development's need for new facilities and the amount of the supported fee. Standards determine new development's fair share of planned facilities and ensure that new development does not fund deficiencies associated with the existing city infrastructure.

The County's General Plan provides a service standard totaling approximately 5 to 6 acres of neighborhood/community parks (or rural parks) per 1,000 residents. County-owned neighborhood, rural, and community parks currently total approximately 722.1 acres, which translates into 5.3 park acres per 1,000 residents. Existing park acreage (existing level of service) is within the County's aggregate service standard. Based on available data, there are approximately 164 acres of County-owned neighborhood, rural, and community parkland that are improved with facilities, or 1.20 improved park acres per 1,000 residents.

The parkland dedication in-lieu fee calculated in this report is based on the County's stated service standard for park acreage, the existing level of service of park facilities, and limits of the Quimby Act.

The cost to maintain the existing level of service to new residents through the buildout of the General Plan has been estimated. New development will be required to fund the expansion of

facilities at the same rate that existing development has provided to date. Thus, new development will not be funding any existing deficiency.

The parks and recreation development impact fees calculated in this report are also based on the existing level of service of park facilities, but with the service population including residents, people who work in the county, and non-resident visitors to the county. This methodology recognizes that the County's parks serve non-resident employees and non-resident visitors as well as residents. Park use by visitors and employees has been documented by a county park intercept survey. The survey is provided as Appendix B.

The County has identified some, but not all of the planned new parks to potentially be funded by the fee (and other sources, as necessary) through the region's 2040 planning horizon.

### E. Maximum Fee Schedules

Table 1 shows the maximum supported parkland dedication in-lieu fee to apply to residential subdivision projects that do not dedicate improved parkland. The fee amount is based on the dedication requirement of 5 acres per 1,000 residents and an average household size of 2.72 persons for occupied units and 2.48 for all residential units based on the most recent census data. The in-lieu fees will be collected at the time that a tentative map is recorded.

Table 1: Maximum Parkland Dedication In-Lieu Fee for Residential Subdivision Projects

	Maximum Supported In-Lieu Fee
Maximum Fee Per Unit	\$18,827

Table 2 shows the maximum supported park and recreation development impact fees to be levied on residential and non-residential developments. The maximum fee schedule is based on the nexus findings and technical analysis contained in this Report. The parks and recreation development impact fees will apply to new residential and non-residential development to fund a share of future parks and recreation capital facilities investments throughout the County. The impact fees will be collected at the time that building permits are issued for new development. The calculation of the fee is presented in Section IV of this report.

Table 2. Maximum Parks and Recreation Development Impact Fees

	Maximum Supported Fee
Maximum Fee on Residential Development that does not either dedicate	
land or pay a fee in-lieu of land dedication, per square foot of livable area	\$8.96
Maximum Fee on Residential Development that either dedicates land or	
pays a fee in-lieu of dedicating land, per square foot of livable area	\$1.11
Maximum Fee on Per Gross Building Area of retail and restaurant space	\$11.15
Maximum Fee on Per Gross Building Area of office space	\$13.01
Maximum Fee on Per Gross Building Area of industrial space	\$5.20
Maximum Fee on Per Gross Building Area of research and development	
(R&D) space	\$5.20
Maximum Fee on Per Gross Building Area of hotel, motel and short term	
rental space	\$13.31

### F. Fee Indexing

Since land and construction costs continue to rise, it is important that the fees be indexed to inflation. The fee schedule should be adjusted annually by a construction cost index, such as the Engineering News Record. Furthermore, land acquisition costs, which are an important component of the total fee and actual facility construction costs should be reviewed by the County at least every five years.

# II. DETERMINATION OF QUIMBY PARKLAND DEDICATION REQUIREMENT AND IN-LIEU FEES

Under the Quimby Act, the dedication of land for parks, or the payment of fees, or a combination of both, cannot exceed the proportionate amount necessary to provide three (3) acres of neighborhood/community park area per 1,000 future residents of persons of the subdivision, unless the amount of existing neighborhood/community park area within the jurisdiction exceeds the limit, in which case the jurisdiction may adopt a higher standard not to exceed five (5) acres per 1,000 per thousand residents expected to reside within the subdivision. The dedication and fee amounts are to reflect the residential density of the subdivision and the average number of persons per household.

As detailed in Section IV, the County currently provides a service level of 5.3 acres of community, neighborhood and rural parks per 1,000 residents and the average household size of occupied and total residential units in the County is 2.72 and 2.48, respectively. The formula for calculating the required dedication of parkland square footage per residential unit is as follows:

# Average household size X Quimby standard (acres per 1,000 residents) / 1,000 X 43,560 square feet

As shown in Table 3, the maximum land dedication requirement that can be imposed is 540 square feet per dwelling unit.

Table 3. Justified Quimby Land Dedication Requirement

	Avg. Household Size	Quimby Standard	Sq. Ft. of Park Land
		(Acres per 1,000 pop.)	per Dwelling Unit
Calculation	Α	В	C= (A*B/1000)*43560
Residential Subdivisions	2.48	5.0	540

As detailed in Section IV, the cost of acquiring park acreage improved with utilities currently approximates \$1.49 million per acre, or \$34.20 per square foot of parkland. Given a dedication requirement of 540 square feet of parkland per dwelling unit, the calculated maximum fee amount is \$18,457 per unit. Including a 2% administrative fee allowance, the maximum in-lieu fee per residential unit is \$18,827 per unit.

Table 4. Maximum Land Dedication In-lieu Fee for Residential Subdivisions

	Sq. Ft. of Park Land per Dwelling Unit	Cost to acquire parkland per square foot of parkland based on existing level of service	Land Dedication In- Lieu Fee per Dwelling Unit
Calculation	С	D	E= (C * D)*1.02
Residential Subdivisions	540	\$34.20	\$18,827

### **III. MITIGATION FEE ACT NEXUS FINDINGS**

This chapter describes the necessary "nexus" between new development in unincorporated Santa Cruz County and the proposed capital facilities investments, as required under the Mitigation Fee Act – Government Code Section 66000. The parks and recreation development impact fees will fund investments in parks and recreation facilities, improvements, and land acquisitions required to maintain existing levels of park facilities service in the County - the "fair share" contribution of new development.

Nexus findings address: (1) the *purpose* of the fee and a related description of the facility for which fee revenue will be used, (2) the specific *use* of fee revenue, 3) the *relationship* between the facility and the type of development, (4) the relationship between the *need* for the facility and the type of development, and (5) the relationship between the amount of the fee and the *proportionality* of cost specifically attributable to new development. The subsections below describe the nexus findings for the parks and recreation development impact fee.

### A. Purpose

The fee will ensure an expansion in parks and recreation capital facilities in the unincorporated area of the County of Santa Cruz as new growth occurs.

### B. Use of Fee

Fee revenue will be used to acquire land for parks and to construct improvements, such as playing fields, trails, basketball courts, restrooms, etc.

### C. Relationship

New residential development in the unincorporated areas of Santa Cruz County will increase the demand for and use of parks and recreation facilities. As evidenced by the findings of the park user survey<sup>2</sup> conducted by the County, County parks are also extensively used by employees and visitors. Therefore, additional non-residential development in the unincorporated areas of the County will also increase the demand for and use of parks and recreation facilities. To address the impacts of all types of development, parks and recreation development impact fees will be levied on the square footage of additional residential, retail, restaurant, office, R&D, industrial, and hotel and motel development. Fee revenue will be used to help fund new parks and recreation facilities in response to the increased demand.

Keyser Marston Associates, Inc. \\SF-FS2\wp\19\19177\017\001-004.docx

Page 8

<sup>&</sup>lt;sup>2</sup> Survey is provided as Appendix B to this report.

### D. Need

Each new development will bring new residents, and/or employees, and/or visitors to the County and will generate incremental, new demand and use of the County's parks and recreation facilities. New revenues to fund investments in additional parks and recreation capital improvements are necessary to maintain the County's parks and recreation capital facilities service standards and the current level of service.

### E. Proportionality

The maximum, supportable parks and recreation fee schedule has been based on a parks and recreation capital facilities cost estimate derived by applying the proportionate increase in residential population, non-resident employee population, and non-resident visitor population associated with new development to the existing operative service standard/value of parks and park improvements. As a result, the fee program cost estimates are directly proportional to the relative increase in new development.

# IV. DEMAND FOR NEW PARK AND RECREATION FACILITIES AND SUPPORTED IMPACT FEE AMOUNTS

### A. Service Population for Parkland Dedication and In-lieu Fees

The County's General Plan, which was last updated in 1994, states that the County should provide and maintain a system of neighborhood, community, rural and regional park and recreational facilities throughout the County based on the following standards<sup>3</sup>:

- 5 to 6 acres of usable rural parkland per 1,000 residents in rural areas;
- 3 acres of usable neighborhood parks per 1,000 residents in non-rural areas; and
- 2 to 3 acres of usable community parks per 1,000 residents in non-rural areas.

In total, the General Plan's service standards equal approximately 5 to 6 acres of parkland per 1,000 residents. The General Plan identifies 15 planning areas, of which 10 are identified as "rural", 3 are identified as "non-rural", and 2 have both rural and non-rural subareas. The General Plan does not, however, define "rural" versus "non-rural", and the character of the planning areas have significantly changed over time.

Given the nebulous definition of "rural", the evolving character of the County, and the consideration that the park facilities of rural parks are similar to the facilities in community and neighborhood parks, this analysis uses the General Plan's overall service standard of 5 to 6 acres per 1,000 residents. Therefore, under the County's policy, new residents are the determining driver/service population for new park and recreation facilities. As shown in Table 5, the County's unincorporated population totaled approximately 135,000 in 2015 and is estimated by AMBAG to total 136,891 in 2020 and 141,645 by 2040. Based on these estimates, KMA has estimated the current population at 136,151. As shown, the population is anticipated to increase by 5,494 people between 2018 and 2040.

Table 5. Service Population for Parkland Dedication and In-Lieu Fees

	Residents <sup>1</sup>	Est. Urban <sup>2</sup>	Est. Rural <sup>2</sup>
2015 Population	135,042	68,871	66,171
Est. 2019 Population	136,151	69,437	66,714
New Development (through-2040)	<u>5,494</u>	<u>NA</u>	<u>NA</u>
Total, 2040	141,645	NA	NA

<sup>&</sup>lt;sup>1</sup>Source: AMBAG 2018 Regional Growth Forecast and KMA interpolation for yr. 2019

<sup>&</sup>lt;sup>2</sup> Application of General Plan's urban/rural shares of population to 2015 and 2018 population estimates. General Plan's estimates are provided in Appendix A-1.

<sup>&</sup>lt;sup>3</sup> General Plan service requirements are provided in Appendix Table A-2.

### B. Service Population for Parks and Recreation Development Impact Fees

The service population relative to the parks and recreation development impact fee calculation is expanded beyond residents to include both employees and visitors. Based on data published by AMBAG, employment in the unincorporated area of Santa Cruz County currently totals approximately 38,500.

The number of out of town visitors generated by hotels, motels, and short-term rentals located in the unincorporated area of the County has been estimated based on the supply of lodging rooms and county-wide occupancy data. As detailed in Appendix B, there are currently 4,150 hotel and motel rooms throughout the entire County, with 1,137 (or 27.4%) located in the unincorporated area of the County. In addition, there are reportedly 530 short-term rental rooms available throughout the County. The supply of short-term rentals within the unincorporated area has been estimated by applying the unincorporated area's pro rata share of the hotel supply to the countywide stock of short-term rentals. Based on this calculation, it is estimated that there are 145 short term rentals in the unincorporated area. For purposes of this analysis it is assumed that the average occupancy is two persons for hotel and motel rooms and four persons for vacation rentals and that lodging in the unincorporated area experiences the same occupancy rate as lodging throughout the county, which is 70.8%. Based on these assumptions, it is estimated that lodging facilities in the unincorporated area house approximately 2,021 visitors at any given time.

To derive the service population, the impact of employees and visitors is converted into "resident equivalents" so that there is a common unit of measure. The park user survey conducted by County staff indicates that "out of town visitors" visited the parks at a rate equal to 3.8 times the rate as residents visited the parks and that employees visited parks at a rate equal to 1.11 times the rate as residents. While these survey results indicate that employees and visitors have a greater impact than residents and should be weighted more heavily than residents, to be conservative this analysis assumes that employees and visitors have an impact equal to 50% of the impact. Based on this weighting, the service population is estimated to total 156,412.

Table 6. Service Population for Parks and Recreation Development Impact Fee

	Residents	Employees	Visitors	Total
Total Population	136,151	38,500	2,021	176,672
Weighting Factor	100%	50%	50%	
Service Population (Resident Equivalents)	136,151	19,250	1,011	156,412

### C. Parks and Recreation Facility Inventory and Standards

As summarized in Table 7 and detailed in Appendix Table A-3, the County has a total inventory of 854.8 acres of existing County-owned parks. Of the existing acreage, approximately 42% are community parks, 35% are rural parks, 15% are regional parks and 8% are neighborhood parks.

Approximately 203 acres of the 855 total acreage are improved with facilities. Community, neighborhood, and rural park acreage totals 722.1, of which 164 acres are improved with facilities.

**Table 7. Existing Park Acres** 

	Total Acres		Acres with Facilities
Community Parks	354.9	42%	75.3
Neighborhood Parks	72.2	8%	48.0
Rural Parks	295	35%	40.7
Regional Parks	<u>132.7</u>	<u>16%</u>	<u>39.3</u>
All Parks	854.8	100%	203.3
Non-regional parks	722.1		164

Source: Santa Cruz County. Park Inventory is detailed in Appendix Table A-2.

As summarized in Table 8, while the County provides regional, community, neighborhood, and rural parks, the County's General Plan service standards apply to community parks, neighborhood parks, and rural parks. As shown, the County's service standard is from 5 to 6 acres of non-regional parkland per 1,000 residents. In comparison, the County is currently providing 5.3 acres of non-regional parkland per 1,000 residents, which exceeds the County's standard, which is consistent with the County's General Plan service standards.

Table 8. General Plan Service Standards Versus Current Level of Service – Park Acres per 1,000 Urban, Rural and Total Residents

	General Plan Standard		Existing
	Low	High	Level of Service
Community Park Acres Per 1,000 Urban Residents	2	3	5.11
Neighborhood Park Acres Per 1,000 Urban Residents	3	3	1.04
Rural Park Acres Per 1,000 Rural Residents	5	6	4.42
Regional Park Acres per 1,000 Residents	NA	NA	0.97
Non-Regional Park Acres per 1,000 Residents	5	6	5.30

Under the Quimby regulations, land dedications are limited to 5 acres per 1,000 residents. Therefore, for purposes of establishing the maximum Quimby in-lieu fee, the maximum parkland dedication fee is based on the cost to provide 5 acres per 1,000 residents.

While the Quimby regulations cap parkland dedication requirements to no more than 5 acres per 1,000 residents, there is not a comparable cap on parks and recreation development impact fees. However, parks and recreation development impact fees cannot exceed the amount that is necessary to maintain the current level of service. The County is currently providing 5.47 acres of total parkland per 1,000 resident equivalents, which is the maximum service standard that can be used as the basis for establishing the County's park and recreation development impact fees. For consistency purposes, the County has elected to base the parks and recreation development impact fee on a standard of 5 acres of unimproved parkland per 1,000 resident equivalents and 1.2 acres of improved parkland per 1,000 resident equivalents.

### D. Parkland Development Costs

Table 9 provides an estimate of the cost of developing new parks, including the cost of acquiring land for park development. Land acquisition cost estimates are based on land sales throughout the unincorporated area since 2015, which are provided in Appendix Table A-4. There were a total of 31 sales within the unincorporated areas of properties that were either vacant land or improved with buildings slated for demolition. Six of the sales were for large acreage properties, ranging from 40 to 146 acres. The remaining 25 sales were for sites of less than 26 acres. The purpose of the fee is to fund the development of non-regional parks, which are no larger than 25 acres. Given that the fee will be used to acquire properties with less than 26 acres, the pool of relevant land sales for purposes of estimated parkland acquisition costs consists of the sites that are less than 26 acres. The average sales price of the 25 properties was \$34.20 per square foot of land area (\$1,489,752 per acre).

The cost of developing park facilities varies significantly, depending on the nature of the facilities. Appendix Table A-5 provides the cost of the most recent significant park facility improvements undertaken and planned by the County. As shown, with adjustments for inflation, facility costs range from approximately \$65,000 to \$1.5 million per acre. For purposes of updating the County's park fee, a cost of \$879,000 per acre has been assumed, which reflects the average cost of the five projects with an added allowance to provide for the renovation of the improvements over time. As shown in Table 9, the cost to develop an acre of parkland is estimated to total \$2,368,752 including land and park facility development costs. Based on the service standards of 5 acres of parkland per 1,000 resident equivalents and 1.2 acres of improved park acres per 1,000 resident equivalents, park development costs approximate \$8,504 per resident equivalent. Given that employees are estimated to generate a demand equivalent to 50% of the level as a resident, the park cost per employee and visitor is estimated to total \$4,252.

**Table 9. Park Development Costs** 

	Calculation	Land Costs <sup>1</sup>	Improvement Costs <sup>2</sup>	Total
Cost per Acre	Α	\$1,489,752	\$879,000	\$2,368,752
Service Standard – Acres of Park per 1,000 resident equivalents	В	5	1.2	
Cost Per Resident Equivalent	(A*B) / 1,000	\$7,449	\$1,055	\$8,504
Cost Per Resident		\$7,449	\$1,055	\$8,504
Cost Per Employee (50% of resident)		\$3,724	\$527	\$4,252
Cost per Visitor (50% of resident)		\$3,724	\$527	\$4,252

<sup>&</sup>lt;sup>1</sup> Reflects average value of recent land sales in unincorporated areas in Santa Cruz County. Please see Appendix Table A-4.

<sup>&</sup>lt;sup>2</sup> Reflects inflation adjusted average per acre cost of most recent park improvement projects. Please see Appendix Table A-5.

# E. Park and Recreation Facilities Needed to Accommodate New Residential Development

Table 10 provides the estimate of the park acreage needed to accommodate the demand generated by new residents at the Quimby service standard level of 5 acres per 1,000 residents and the existing service level of 1.2 acres of improved non-regional acres per 1,000 residents. As shown, it is estimated that an additional 27 acres of parkland and 7 acres of facility-rich parkland will be needed to serve the needs of new residents through 2040. The cost of providing the needed parks is estimated to total approximately \$46.38 million including the cost of acquiring land. This analysis addresses only the cost to meet the service standards for new residential development. Meeting the demand generated by employees and visitors will require additional investment.

Table 10: Park Land and Improvement Needs to Serve New Residents

New Residents (through 2040)		5,494				
General Plan Standard		5.00	0 (total park acres per 1,000 residents)			
Additional Park Acres to Serve N	ew Residents	27	Acres			
Acreage with Facilities – Current	Level of Service	1.2	2 (park acres with facilities per 1,000 residents)			
Additional Park Acres with Facilit	ies to Serve New Residents	7	7 Acres			
				Improvements	Land +	
			Land Only	Only	<i>Improvements</i>	
Cost per Acre	(Table 9)		\$1,489,752	\$879,000		
Additional Park Acres to Serve N		27	7			
Total Park Investment Required to Serve New Residents			\$40,223,304	\$6,153,000	\$46,376,304	

### F. Residential and Employment Densities per Square Foot of Development

The County intends to levy the parks and recreation development impact fee on each square foot of new development. The average household size and the average square feet of new units is needed to convert the demand of new residents into demand per square foot of new livable space. Similarly, the employment density and visitor density of non-residential development is needed to convert the demand of new employees and visitors into demand per square foot of new gross building area.

According to the US Census' American Community Survey, the average household size in Santa Cruz County is 2.72 persons. The average vacancy rate is 8.9%. Applying this vacancy factor yields an effective average household size of 2.48 residents per residential unit. Based on employment densities used in establishing the County's childcare facility impact fee and current vacancy rates for various types of land uses, the average density per gross building area is as follows:

**Table 11. Employment Densities** 

Employees per 1,000 square feet									
	Occupied GBA	Vacancy Rate	Total GBA						
Retail and Restaurant	2.86	10%	2.57						
Office	3.33	10%	3.00						
R&D	1.33	10%	1.20						
Industrial	1.33	29.2%	1.20						
Hotel/Motel	1.0	10%	0.71						

### G. Maximum Supported Residential Parks and Recreation Development Impact Fee

As described in Section D above, the land and improvement cost per resident is \$8,504. Multiplying the cost per resident by the average household size and providing for a 2% administration fee yields a supported fee per unit of \$21,493. The supported fee per square foot of livable residential space is determined by dividing the supported fee per unit by average size of new units constructed in the unincorporated area of Santa Cruz County. As shown in Table 12, the maximum supported parks and recreation development impact fee on residential development to cover the cost of land acquisition and constructing recreational improvements is \$8.96 per square foot of livable area. This is the maximum fee amount that can be levied on residential developments that do not either dedicate land or pay a fee in-lieu of land dedication.

For subdivision projects, which are required to either dedicate land or pay a fee in-lieu of land dedication, the maximum development impact fee relates solely to the cost of providing recreational improvements. As shown in Table 12, the maximum development impact fee for improvement costs is \$1.11 per square foot of livable residential area.

Table 12. Supported Parks and Recreation Development Impact Fee per Residential Livable Square Foot

			Fee to Fund Land + provements	Fee to Fund Improvements Only				
		Calculation / Source						
Average household size of occupied units	Α	1	2.72	2.72				
Average vacancy rate	В	1	8.9%	8.9%				
Average household size of all units, adjusted for vacancy	С	A*(100%-B)	2.48	2.48				
Fee Per Resident	D	Table 9	\$8,504	\$1,055				
Fee Per Unit	Ε	C * D*1.02	\$21,493	\$2,666				
Average Square Footage of New Housing Stock	F	2	2,400	2,400				
Fee Per SF of New Residential Livable Area		E/F	\$8.96	\$1.11				
<sup>1</sup> Source: 2016 American Community Survey 1-Year Estimates								
<sup>2</sup> Average square footage of new residential units built in 2015 and 2016 in the unincorporated area of Santa Cruz County.								

# H. Maximum Non-Residential Parks and Recreation Development Impact Fees Supported by Nexus Analysis

As described in Section IV above, the cost per employee is \$4,252. The maximum fee per 1,000 square foot of non-residential building area to mitigate the demand by employees is derived by multiplying the cost per employee by the employment density. The fee per square foot is then determined by dividing the cost per 1,000 square feet by 1,000 and providing a 2% administration allowance. As shown in Table 13, the maximum parks and recreation development impact fee ranges from \$5.20 to \$13.01 per square foot.

Table 13. Maximum Parks and Recreation Development Impact Fee on Non-Residential Space, Excluding Lodging Facilities

	Fee Per Employee	Employees per 1,000 Square Feet	Cost per 1,000 square feet	Fee Per SF of Gross GBA
Calculation	Α	В	C = A*B	(C / 1000)*1.02
Retail and Restaurant	\$4,252	2.57	\$10,933	\$11.15
Office	\$4,252,	3.00	\$12,755	\$13.01
R&D	\$4,252	1.20	\$5,102	\$5.20
Industrial	\$4,252	1.20	\$5,102	\$5.20

The maximum fee on lodging facilities is comprised of the cost to mitigate the demand generated by employees and the cost to mitigate the demand by visitors. The fee amount to mitigate employment demand is calculated using the same formula as used for the other non-residential land uses. The fee per room/unit is \$9.59 per square foot of gross building area.

Table 14. Maximum Parks and Recreation Development Impact Fee on Lodging Facilities

	Fee Per Employee	Employees per 1,000 Square Feet	Fee per 1,000 square feet		Fee Per SF of Gross GBA
Calculation	Α	В	C = A*B		(C / 1000)*1.02
Hotels, Motels, and short term rentals	\$4,252	0.71	\$3,010		\$3.07
	Fee Per	Est. Visitors Per	Fee Per Room	SF Per	Fee per SF of
	Visitor	Room	ree rei Kooiii	Room	Gross GBA
Calculation	Α	В	C=A*B	D	(C/D)*1.02
Hotels, Motels	\$4,252	1.42	\$6,021	600	\$10.23
Short Term Rentals	\$4,252	2.83	\$12,041	1,200	\$10.23
					Total Fee Per SF of Gross GBA
Hotels, Motels and short term rentals					\$13.31

### V. USE OF FEE REVENUE

The County plans to use parks and recreation development impact fee revenue to acquire parkland and construct facilities to add to the system of park and recreation facilities. The park facilities that are contemplated at this time and included in the County's Capital Improvement Plan (CIP) time are provided in Appendix C.

# VI. IMPACT FEES IN NEIGHBORING CITIES, MAXIMUM SUPPORTED FEES, AND RECOMMENDED FEES

### A. Park and Recreation Fees in Neighboring Jurisdictions

KMA surveyed the impact fees levied by the cities within Santa Cruz County and nearby Monterey County. The park and recreation development impact fees are summarized in Table 15.

**Table 15. Comparison of Fees** 

	Per Unit Park Fees					
City of Santa Cruz	Dedicate 2 acres per 1,000 residents for neighborhood parks an 2.5 acres per 1,000 residents for community parks. In-lieu fee is \$3.00 per square foot of each unit.					
City of Capitola	No fee					
City of Watsonville	\$1,500 per bedroom for 1-2 bedroom unit; \$1,667 per bedroom for 3-bedroom unit; \$1,875 per bedroom for 4-bedroom unit; \$0.50 per square foot for commercial and industrial					
Scotts Valley	R-MT-5 (mountain) - \$10,978/unit R-R-2.5 (rural) - \$10,978/ unit R-1-40(estate) - \$10,978/ unit R-1-20 (low density) - \$10,978/ unit R-1-10 (sf, detached) - \$10,978/ unit R-1-10 (sf, attached) - \$8,494/ unit R-M-6/R-M-8 (MF) - \$8,547/ unit R-H MF - \$5,487/ unit Mobile Homes and 2nd DU - \$5,706/ unit					
County of Monterey	Dedicate 3 acres per 1,000 residents					
Salinas	\$904 per bedroom or \$1,820 per mobile home space					
Marina	Single family, per du - \$8,017 Senior homes, per du - \$5,345 Assisted Living, per du = \$2,969 Multifamily, per du - \$7,423 Mobile home park, per du - \$7,423 Campground /RV park - \$7,423					

The maximum parks and recreation development impact fee amounts for Santa Cruz County are significantly higher than the fees charged in neighboring communities.

### B. Maximum and Recommended Parks and Recreation Development Impact Fees

We recommend that the adopted fees be set below the maximum in order to be more consistent with the fees of cities in the market area and to not overly burden the cost of new development, given that the County has other impact fees. Separate and reduced fee recommendations are offered for multi-family units in recognition that multi-family units typically cannot bear the same level of impact fees as single-family developments.

Table 16. Maximum and Recommended Parks and Recreation Development Impact Fees

	Maximum
	Supported Fees
Residential – Projects that do not dedicate land or pay a fee in-lieu of land dedication, Per SF of livable area	\$8.96
Residential – Projects that dedicate land or pay an in-lieu fee, Per SF of livable area	\$1.11
Retail and Restaurant, per Gross GBA	\$11.15
Office per Gross GBA	\$13.01
R and D per Gross GBA	\$5.20
Industrial per Gross GBA	\$5.20
Hotel, Motel, and short term rentals per Gross GBA	\$13.31

### VII. FEE PROGRAM IMPLEMENTATION AND ADMINISTRATION

### 1. Fee Accounting

The County should deposit parks and recreation development impact fee revenues into a separate restricted fee account to be used only for eligible parks and recreation facility improvements.

### 2. Annual Reporting

The Mitigation Fee Act/AB 1600 (at Gov. C. §§ 66001(c), 66006(b)(1)) stipulates that each local agency that requires payment of a fee make specific information available to the public annually within 180 days of the last day of the fiscal year. This information includes the following:

- A description of the type of fee in the account;
- The amount of the fee;
- The beginning and ending balance of the fund;
- The amount of fees collected and interest earned;
- Identification of the improvements constructed;
- The total cost of the improvements constructed:
- The fees expended to construct the improvement;
- The percentage of total costs funded by the fee;
- The approximate date by which the construction of the public improvement will commence if the County determines that there is sufficient funds to complete an incomplete public improvement; and
- A description of each interfund transfer or loan made from the account.

### 3. Five-Year Reporting

Starting in the fifth fiscal year following the first deposit into the parks and recreation facility development fee account, and every five years thereafter, the Mitigation Fee Act requires the County to make the following findings with respect to funds that have not been spent:

- Identify the purpose to which the fee is to be put;
- Demonstrate a reasonable relationship between the fee and the purpose for which it is charged;
- Identify all sources and amounts of funding anticipated to complete target eligible improvements; and
- Designate the approximate dates on which the additional funds sufficient for completing the target eligible improvements are expected to be deposited into the account.

If the required findings are not made, the County is required to refund the moneys in the account.

### 4. Credits, Reimbursement, and Exemptions

Under certain and limited circumstances, as determined by the County, the Impact Fee Resolution could allow developers subject to the fee to obtain credits, reimbursements, or exemptions. In cases of redevelopment, the demolition of space should provide a fee credit. In other words, the gross fee obligation should be calculated based on the scale of the proposed new development, with a fee credit to be applied for existing square footage to be removed (or retained) using the applicable fee for the existing square footage (land uses). Residential units that are being replaced due to a natural disaster are also exempt from the impact fees.

All other fee credits and/or reimbursements should not be allowed by right but rather should be subject to review by County staff and the Board of Supervisors to ensure that such credits or reimbursements are warranted and appropriate. Potential examples where fee credits and reimbursements might be considered include: (1) cases where a Development Agreement specifically envisions extraordinary, direct investments in parks and recreation facilities of equal to or greater value to the County than the parks and recreation facility development impact fees; and (2) exemptions where the County elects not to impose fees for certain categories of development.

### 5. Securing Supplemental Funding

The maximum, supportable development impact fees are set to cover the parks and recreation facilities investments that will maintain countywide capital facilities levels as new growth occurs. To the extent that the adopted fees are less than the maximums and/or the County's goals envision an overall increase in parks and recreation facility standards, supplemental funding will be required to fund new facilities. In addition, to the extent that exemptions are provided for particular types of development, supplemental funding will be required to make up for this lost funding.

### 6. Inflation Adjustment

The funding capacity of the fee will erode over time due to inflation. To mitigate this impact, the fee should be adjusted annually using a reputable source, such as the Engineering News Record. The selected inflation index should be identified in the fee ordinance.

### 7. Periodic Review

Because of the dynamic nature of growth and capital equipment requirements, the County should monitor inventory activity, the need for improvements, and the adequacy of the fee revenues and other available funding. To the extent particular issues are identified, adjustments to the fee program may be required. We recommend that the fee levels be reviewed every five years.



### Appendix Table A-1 Current Park Fee Schedule, Santa Cruz County

### PARK DEDICATION FEES

PARK DEDICATION FEES							
ZONE 1							
#1 LA SELVA - SFD	\$1000.00	per bedroom					
#1 LA SELVA - MULTI FAMILY	\$750.00	per bedroom					
#18 LA SELVA REC. DISTRICT - SFD	\$1000.00						
#18 LA SELVA REC. DISTRICT - MULTI FAMILY	\$750.00	per bedroom					
#2 APTOS - SFD	\$1000.00	per bedroom					
#2 APTOS- MULTI FAMILY	\$750.00	per bedroom					
#3 LIVE OAK - SFD	\$1000.00	per bedroom					
#3 LIVE OAK - MULTI FAMILY	\$750.00	per bedroom					
#19 OPAL CLIFFS REC. DISTRICT - SFD	\$1000.00	per bedroom					
#19 OPAL CLIFFS REC. DISTRICT - MULTI FAMILY	\$750.00	per bedroom					
#4 PAJARO VALLEY - SFD	\$1000.00	per bedroom					
#4 PAJARO VALLEY - MULTI FAMILY	\$750.00	per bedroom					
ZONE 2		-					
#5 SAN ANDREAS - SFD	\$800.00	per bedroom					
#5 SAN ANDREAS - MULTI FAMILY	\$600.00	per bedroom					
#6 CARBONERA - SFD	\$800.00	per bedroom					
#6 CARBONERA - MULTI FAMILY	\$600.00	•					
#7 SOQUEL - SFD	\$800.00	per bedroom					
#7 SOQUEL - MULTI FAMILY	\$600.00	per bedroom					
#8 SAN LORENZO - SFD	\$800.00	per bedroom					
#8 SAN LORENZO - MULTI FAMILY	\$600.00	per bedroom					
#16 ALBA REC. DISTRICT - SFD	\$800.00	per bedroom					
#16 ALBA REC. DISTRICT - MULTI FAMILY	\$600.00	per bedroom					
#17 BOULDER CREEK REC SFD	\$800.00	per bedroom					
#17 BOULDER CREEK REC MULTI FAMILY	\$600.00	per bedroom					
ZONE 3		·					
#9 APTOS HILLS - SFD	\$578.00	per bedroom					
#9 APTOS HILLS - MULTI FAMILY	\$434.00	per bedroom					
#10 SKYLINE - SFD	\$578.00	per bedroom					
#10 SKYLINE - MULTI FAMILY	\$434.00	per bedroom					
#11 SUMMIT - SFD	\$578.00	per bedroom					
#11 SUMMIT - MULTI FAMILY	\$433.00	per bedroom					
#12 EUREKA CANYON - SFD	\$578.00	per bedroom					
#12 EUREKA CANYON - MULTI FAMILY	\$434.00	per bedroom					
#13 NORTH COAST - SFD	\$578.00	per bedroom					
#13 NORTH COAST - MULTI FAMILY	\$434.00	per bedroom					
#14 BONNY DOON - SFD	\$578.00	per bedroom					
#14 BONNY DOON - MULTI FAMILY	\$434.00	per bedroom					
#15 SALSIPUEDES- SFD	\$578.00	per bedroom					
#15 SALSIPUEDES - MULTI FAMILY	\$434.00	per bedroom					
Fees for land-divisions, which create additional residen	1						
hadroom for associated with the corresponding Zone T	•						

Fees for land-divisions, which create additional residential parcels, are three times the bedroom fee associated with the corresponding Zone Type (Planning Area). Fees shall be determined and paid as of the date of the issuance of a building permit, or, in case of a land division, at the time the final map or parcel map is filed with the County.

Figure 7-3 Park Acreage Needed at General Plan Buildout*									
Planning Area	Population at Buildout	Neighborhood	Community	Rurai	Total Acres				
Aptos	20,500	62	41-62		103-124				
Aptos Hills	6,550			33-39	33-39				
Bonny Doon	4,200			21-25	21-25				
Carbonera	11,150	12	8-12	36-43	56-67				
Eureka Canyon	6,300			32-38	32-38				
La Selva	4,150			21-25	21-25				
Live Oak	29,850	90	60-90		150-180				
North Coast	1,350			7-8	7-8				
Pajaro Valley	21,300	51	34-51	22-27	107-129				
Salsipuedes	2,700			14-16	14-16				
San Andreas	3,100			16-19	16-19				
San Lorenzo Valley	28,000			140-168	140-168				
Skyline	4,200			21-25	21-25				
Soquel	11,850	36	24-36		60-72				
Summit	6,800			34-41	34-41				
Total	162,000	251	167-251	397-474	815-976				

The park acreage needed is intended to show the total net usable park acreage required at buildout to meet General Plan Park Standards of:

Neighborhood Park Land = 3 acres per 1,000 population

Community Park Land = 2 to 3 acres per 1,000 population

Local Rural Park Land = 5 to 6 acres per 1,000 population

### 7.1.10 Design Criteria

(LCP) Require all recreation and visitor-serving developments to be consistent with the Zoning ordinance.

### 7.1.11 Private Local Parks

Encourage continued use of private recreation facilities that have traditionally served local communities, such as:

- Arroyo Verde
- Boulder Creek Country Club
- Brookdale Club
- Evergreen Estates
- Drew Lake
- Forest Lakes
- La Selva Beach Improvement Assoc.
- Las Cumbres

- Los Barrancos
- Mission Springs
- Mt. Hermon
- Pajaro Dunes North
- Pajaro Dunes South
- Paradise Park
- Seascape Greens

Table A-3 Park Inventory Santa Cruz County

Park ID	<u>Park Name</u>	<u>Owner</u>	<u>Primary</u> <u>APN</u>	<u>Acres</u>	Acres with Facilities	Year Acquired	<u>Primary</u> <u>Classification</u>	Alternate Classification	<u>BOS</u>	Planning Area
	PARKS									
P19	Aptos Village Park	County Parks	039-471-11	11.8	3.2	1970	Community		2	APTOS
P12	Brommer	County Parks	029-201-15	7.7	5.3	1980	Neighborhood		1	LIVE OAK
P42	Chanticleer	County Parks	029-071-38	4.5	4.5	1998	Neighborhood		1	LIVE OAK
P18	Coffee Lane	County Parks	031-031-54	2.2	1.1	1997	Neighborhood		1	LIVE OAK
P44	Felt Street	County Parks	028-041-70	1.8	1.8	1985	Neighborhood		1	LIVE OAK
P05	Floral	County Parks	032-301-02	0.9	0.9	1988	Neighborhood		1	LIVE OAK
P47	Heart of Soquel	County Parks	030-153-24	1.8	1.3		Neighborhood		1	SOQUEL
P15	Hestwood	County Parks	026-201-04	0.6	0.6	1987	Neighborhood		1	LIVE OAK
P03	Hidden Beach	County Sanitation	043-131-39	5.8	1.2	1990	Neighborhood		2	APTOS
P17	Jose Avenue	County Parks	043-131-39	5.8	3.5	1993	Neighborhood		1	LIVE OAK
P07	Mesa Village	County Parks	051-532-25	2.1	2.1	1971	Neighborhood		4	PAJARO VALLEY
P41	Pleasure Point	County Parks	032-251-19	0.2	0.1		Neighborhood		1	LIVE OAK
P24	Richard Vessey	County Parks	037-311-41	0.5	0.5	1978	Neighborhood		1	SOQUEL
P28	Santa Cruz Gardens	County Parks	102-362-10	1.8	1.8	1968	Neighborhood		1	LIVE OAK

Table A-3 Park Inventory Santa Cruz County

Park ID	<u>Park Name</u>	<u>Owner</u>	<u>Primary</u> <u>APN</u>	<u>Acres</u>	Acres with Facilities	Year Acquired	Primary Classification	Alternate Classification	BOS	<u>Planning Area</u>
P40	Seacliff Village	County Parks	038-081-40	1.3	1.3		Neighborhood		2	APTOS
P49	Seascape	County Parks	054-551-02	8.5	8.5	1993	Neighborhood		2	APTOS
P21	Soquel Lions	County Parks	030-231-55	0.4	0.2	1966	Neighborhood		1	SOQUEL
P45	The Farm	County Parks	037-101-58	5.5	3.4		Neighborhood	Community	1	SOQUEL
P04	The Hook	County Parks	032-181-04	0.7	0.7		Neighborhood		1	LIVE OAK
P09	Twin Lakes	County Parks	027-051-29	1.4	1.0	1990	Neighborhood		1	LIVE OAK
P23	Willowbrook	County Parks	037-381-34	2.5	1.6	1987	Neighborhood		2	SOQUEL
P25	Winkle Farm	County Parks	025-351-19	6.4	5.2	1983	Neighborhood		1	LIVE OAK
P79	Felton Deck	Caltrans	N/A	0.0	0.0		Park Facility		5	SAN LORENZO VALLEY
P27	Valencia Hall	County Parks	105-211-14	1.6	1.6	1977	Park Facility		2	APTOS HILLS
P69	Veterans Memorial Building	County	005-052-35	0.2	0.2		Park Facility		3	CITY OF SANTA CRUZ
P26	Anna Jean Cummings	County Parks	030-341-09	96.0	21.0	1989	Regional	Community	1	SOQUEL
P08	Freedom Lake	County Parks	049-071-39	34.6	8.2	1976	Regional		2	APTOS HILLS
P43	Graham Hill Showgrounds	County Parks	061-431-02	19.3	4.6		Regional		5	CARBONERA
P35	Greyhound Rock Beach	State Parks	057-131-11	68.6	16.3		Regional		3	NORTH COAST

Table A-3 Park Inventory Santa Cruz County

-	ruz County								<u> </u>	
Park ID	<u>Park Name</u>	<u>Owner</u>	<u>Primary</u> <u>APN</u>	<u>Acres</u>	Acres with Facilities	<u>Year</u> Acquired	<u>Primary</u> <u>Classification</u>	Alternate Classification	BOS	Planning Area
P02	Moran Lake	County Parks	028-451-01	10.0	1.7	1975	Regional	Neighborhood	1	LIVE OAK
P06	Pinto Lake	County Parks	050-141-11	183.9	25.1	1974	Regional	Community	2	PAJARO VALLEY
P20	Polo Grounds	County Parks	041-201-04	61.4	24.2	1987	Regional	Community	2	APTOS
P37	Quail Hollow Ranch	County Parks	074-181-10	227.0	10.1	1987	Regional	Rural	5	SAN LORENZO VALLEY
P11	Simpkins Swim Center	County Parks	027-241-04	10.2	10.2		Regional		1	LIVE OAK
P22	Aldridge Lane	County Parks	108-071-26	3.0	3.0	1990	Rural		2	EUREKA CANYON
P36	Ben Lomond Park	County Parks	077-141-13	1.7	1.0	1976	Rural		5	SAN LORENZO VALLEY
P31	Felton Covered Bridge	County Parks	065-091-04	5.6	3.0	1989	Rural		5	SAN LORENZO VALLEY
P33	Highlands	County Parks	072-061-16	25.6	15.6		Rural		5	SAN LORENZO VALLEY
P30	Michael Gray Field	County Probation	061-371-16	27.9	3.8		Rural	County Facility	5	SAN LORENZO VALLEY
P10	Scott Park	County Parks	049-071-45	4.2	4.2	1971	Rural		2	APTOS HILLS
Total					203.4		•	•		•
Rural 29					40.7					
Community				354.9	75.3					
Neighborhood				72.2	48.0					
Regional				<u>132.7</u>	<u>39.3</u>					
Total					203.4					

Table A-4 Land Sales (2015 through 2020) Santa Cruz County

Property Address	City	Zip code	Location - (City or Uninc.)	Sale Date	Land Area AC	Sale Price	Price Per SF Land	Zoning
1575 38th Ave	Santa Cruz	95062	City of Capitola	7/27/2015	0.7	\$1,150,000	\$37.61	PD
2617 17th Ave	Santa Cruz	95065-1807	City of Santa Cruz	7/31/2019	0.16	\$360,000	\$51.65	
100 Laurel St	Santa Cruz	95060	City of Santa Cruz	5/23/2016	0.21	\$1,176,000	\$128.55	
217 Potrero St	Santa Cruz	95060-2717	City of Santa Cruz	10/9/2019	0.21	\$600,000	\$65.59	
108 Eastgate Ave	Santa Cruz	95060	City of Santa Cruz	11/17/2017	0.22	\$445,950	\$46.32	
170 Belvedere Ter	Santa Cruz	95062	City of Santa Cruz	5/5/2015	0.27	\$1,190,000	\$101.55	Commercial
3555 Mission Dr	Santa Cruz	95065-1630	City of Santa Cruz	5/15/2020	0.27	\$422,000	\$35.88	
920 Ocean St	Santa Cruz	95060	City of Santa Cruz	11/7/2018	0.3	\$1,895,000	\$145.01	
318 Water St	Santa Cruz	95060	City of Santa Cruz	8/9/2016	0.34	\$1,150,000	\$76.66	CC
1547-1549 Pacific Ave	Santa Criz	95060	City of Santa Cruz	10/9/2015	0.56	\$6,250,000	\$257.59	CBD/HDO
429 Pacific Ave	Santa Cruz	95060	City of Santa Cruz	4/12/2016	0.82	\$1,343,000	\$68.50	CBD-E
525 Ocean St	Santa Cruz	95060	City of Santa Cruz	8/12/2016	0.85	\$1,970,000	\$53.21	, , , , , , , , , , , , , , , , , , ,
135 Dubois St	Santa Cruz	95060	City of Santa Cruz	10/31/2017	1.85	\$1,830,000	\$22.71	I-G
175 W Cliff Dr	Santa Cruz	95060	City of Santa Cruz	12/20/2017	2.21	\$460,909	\$4.79	
419 May Ave, 908 Ocean, 457 May, 449 May, 435 May (Part of Multi-Property Sale)	Santa Cruz	95060	City of Santa Cruz	10/6/2017	3.21	\$6,800,000	\$48.63	
600 Encinal St	Santa Cruz	95060	City of Santa Cruz	2/26/2016	13.23	\$1,554,300	\$2.70	
2 Locke Way	Scotts Valley	95066-3975	City of Scotts Valley	7/15/2020	0.74	\$685,000	\$21.25	R-1-10
4627 Scotts Valley Dr	Scotts Valley	95066	City of Scotts Valley	6/12/2015	0.92	\$565,000	\$14.10	
364 Collado Dr	Scotts Valley	95066	City of Scotts Valley	2/23/2017	1.09	\$1,225,000	\$25.73	R-1-10
4990 Scotts Valley Dr	Scotts Valley	95066	City of Scotts Valley	7/31/2018	1.4	\$950,000	\$15.59	cs
27 Mt Hermon Rd	Santa Cruz	95066	City of Scotts Valley	9/1/2017	2.03	\$1,400,000	\$15.83	
Scotts Valley Dr	Scotts Valley	95066	City of Scotts Valley	8/25/2017	2.62	\$2,250,000	\$19.71	
La Madrona Ave @ Silverwood Dr	Scotts Valley	95066	City of Scotts Valley	8/4/2015	17.67	\$2,704,000	\$3.51	C-S,OS
1280 Conference Center Dr	Scotts Valley	95066	City of Scotts Valley	1/16/2020	321.83	\$1,475,000	\$0.11	SU
531 Main St (Part of Multi- Property Sale)	Watsonville	95076	City of Watsonville	7/27/2018	0.51	\$159,386	\$7.25	
29 Aspen Way (Part of Multi- Property Sale)	Watsonville	95076	City of Watsonville	4/5/2016	0.74	\$653,659	\$20.17	
1630 W Beach St	Watsonville	95076	City of Watsonville	6/22/2018	0.88	\$475,000	\$12.39	CV
31 Harkins Slough Rd (Part of Multi-Property Sale)	Watsonville	95076	City of Watsonville	5/24/2017	0.91	\$1,266,922	\$31.96	
Hangar Way	Watsonville	95076	City of Watsonville	6/29/2016	1.15	\$775,000	\$15.47	
nangar way and o meison	Watsonville	95076	City of Watsonville	2/4/2020	1.15	\$1,260,000	\$25.15	LI
1482 Freedom Blvd	Watsonville	95076	City of Watsonville	5/14/2020	1.77	\$2,160,000	\$28.02	СТ
113 Jennings Dr	Watsonville	95076	City of Watsonville	9/4/2019	6.17	\$2,045,000	\$7.61	IP
511 Ohlone Pky (Part of Multi-Property Sale)	Watsonville	95076	City of Watsonville	5/24/2017	10.7	\$3,133,078	\$6.72	
Volver Ave	Felton	95018	Unincorporated County	5/19/2019	0.10	\$4,495	\$1.03	Residential
4007 Cordelia Ln	Soquel	95073	Unincorporated County	7/22/2019	0.24	\$665,000	\$63.61	C-2
6325 Highway 9	Felton	95018	Unincorporated County	2/3/2016	0.27	\$900,000	\$77.97	C-4
270 North Ave	Aptos	95003	Unincorporated County	2/25/2019	0.32	\$245,000	\$17.58	VA; Aptos
2851 41st Ave (Part of Multi- Property Sale)	Soquel	95073	Unincorporated County	7/5/2017	0.37	\$1,932,000	\$119.87	C-2
720 Capitola Rd	Santa Cruz	95062	Unincorporated County	8/26/2016	0.41	\$750,000	\$42.10	C-1
720 Capitola Ru								
3912 Soquel Dr (Part of Multi-Property Sale)	Soquel	95073	Unincorporated County	7/5/2017	0.43	\$828,000	\$44.21	C-2

Table A-4 Land Sales (2015 through 2020) Santa Cruz County

Property Address	City	Zip code	Location - (City or Uninc.)	Sale Date	Land Area AC	Sale Price	Price Per SF Land	Zoning
665 Henry Cowell Dr	Santa Cruz	95060	Unincorporated County	12/31/2018	0.51	\$600,000	\$27.01	Single Family
3173 N Polo Dr	Aptos	95003-4131	Unincorporated County	7/2/2019	0.56	\$1,150,000	\$47.14	R-1-6
2831 Daubenbiss Ave	Soquel	95073	Unincorporated County	12/9/2019	0.57	\$1,250,000	\$50.34	C-2-GH
2606 Paul Minnie Ave	Santa Cruz	95062	Unincorporated County	7/27/2016	0.63	\$800,000	\$29.35	PA
1615 17th Ave	Santa Cruz	95062	Unincorporated County	3/20/2018	0.71	\$1,270,000	\$41.05	C-1
9041 Soquel Dr	Aptos	95003	Unincorporated County	11/7/2018	0.74	\$410,000	\$12.72	PA
3820 Soquel Dr (Part of Multi-Property Sale)	Soquel	95073	Unincorporated County	2/28/2017	0.82	\$3,537,936	\$99.17	C-2
1260 7th Ave	Santa Cruz	95062-2717	Unincorporated County	12/13/2019	0.95	\$1,580,000	\$38.18	RM-4
210 Shady Ln	Aptos	95003	Unincorporated County	11/10/2015	1.09	\$2,250,100	\$47.39	C-1
1010 Rodriquez St	Santa Cruz	95062	Unincorporated County	11/25/2015	1.6	\$1,600,000	\$22.96	R-1-6
Soquel Dr	Soquel	95073	Unincorporated County	6/24/2016	1.82	\$1,200,000	\$15.16	R-1-6
725 Travers Ln	Watsonville	95076-8633	Unincorporated County	3/11/2020	2.95	\$200,000	\$1.56	Res/Ag
25100 Highland Way	Los Gatos	95033	Unincorporated County	5/1/2017	3.37	\$325,000	\$2.21	
5930 Highway 9	Felton	95018	Unincorporated County	12/29/2015	4	\$186,509	\$1.07	C-4
9	Watsonville	95076	Unincorporated County	1/24/2020	4.51	\$440,000	\$2.24	
223 W Bel Mar Dr	Watsonville	95076	Unincorporated County	4/26/2019	13.50	\$725,000	\$1.23	R-1
126 Hughes Rd	Watsonville	95076-9403	Unincorporated County	9/17/2020	20.00	\$5,000,000	\$5.74	Ag
617 Buena Vista Rd	Watsonville	95076	Unincorporated County	4/23/2015	39.6	\$850,000	\$0.49	R-1-6
420 Brisa Del Mar	Santa Cruz	95060	Unincorporated County	12/2/2015	47	\$1,999,000	\$0.98	AG
2484 Beach Rd	Watsonville	95076-9504	Unincorporated County	10/8/2019	62.40	\$3,100,000	\$1.14	CA
631 Quail Road	Aptos	95003	Unincorporated County	4/4/2016	63.75	\$3,000,000	\$0.98	
465 Amesti Rd	Watsonville	95076	Unincorporated County	8/13/2018	80	\$4,600,000	\$1.32	CA
227 Valley View Rd	Watsonville	95076-9730	Unincorporated County	1/21/2020	145.68	\$851,000	\$0.13	
County-wide Sales, 2015-20	) 020							
Simple average of sales re				68			\$35.59	
Sales of sites with fewer th	an 26 acres							
Simple average of sales re				61			\$39.87	
Unincorporated	All sales		Average	31			\$27.74	
Unincorp. Sales less than 2	26 acres		Average	25			\$34.20	

Table A-5
Park Facility Development Costs
Park Impact Fee Analysis
Santa Cruz County

Park Site Gross Acres Usable Acres Year Acquired		<u>Simpkins</u> 10.2 10.2	Anna Jean 96 21 1989	1.8 1.8 1.8 1985	<u>s</u>	eacliff Village 1.3 1.3	_	4.5 4.5 4.5 1996/2004	
Acquisition Cost	\$	308,000	\$ 4,060,000	\$ 300,263	\$	500,870	\$	2,688,782	
Development Cost									
Planning/Permits	\$	15,018	\$ 141,115	\$ 69,972	\$	14,975	\$	73,791	
Predevelopment			\$ 333,048				\$	816,812	
Design	\$	2,157,690	\$ 361,394	\$ 146,099	\$	258,481	\$	428,564	
Construction	\$	11,047,719	\$ 4,396,824	\$ 238,050	\$	843,536	\$	4,597,409	
Public Art	\$	62,600	\$ 50,000	\$ 26,250	\$	13,100	\$	86,000	
Total	\$	13,591,027	\$ 9,342,381	\$ 780,634	\$	1,630,962	\$	8,691,358	
Completion Year		2010	2010	2011		2016		TBD	
ENR Index in Completion Year		1.18	1.18	1.16		1.04		1	
Adjusted Cost	\$1	6,039,709.33	\$ 11,025,588.85	\$ 908,194.75	\$	1,689,812.33	\$	8,691,358	
Total Price Per Acre		\$1,572,521	\$114,850	\$504,553		\$1,299,856		\$1,931,413	
Total Price Per Usable Acre		\$1,572,521	\$525,028	\$504,553		\$1,299,856		\$1,931,413	
Improvement Costs		\$15,676,217	\$6,234,103	\$558,867		\$1,170,869		\$6,002,576	\$29,642,632
Improvement Costs Per Acre		\$1,536,884	\$64,939	\$310,482		\$900,669		\$1,333,906	\$260,480
									Average
Improvement Costs Per Usable Acre		\$1,536,884	\$296,862	\$310,482		\$900,669		\$1,333,906	\$764,000
Including Lifecycle sinking fund									\$879,000

APPENDIX B: Park User Survey

#### **APPENDIX B: Park User Survey**

The worker demand weightings for park facilities were developed using park user intercept surveys carried out by County Parks staff in October 2018. The following appendix describes the methods used to arrive at the worker demand weighting factors.

#### **Park Survey**

The parks Intercept survey was administered to all willing park-goers at seven park locations throughout the County Parks system in 2018 on Wednesday, October 3<sup>rd</sup>, and Saturday, October 6<sup>th</sup>. The parks surveyed and the results are listed in Tables 1 and 2. Park users were asked if they live in the County, work in the County or were staying in visitor accommodation in the County.

If a park user responded that they both worked and lived in the County, their response was counted as 0.5 in each category. If a park user responded saying that they both worked and are staying in visitor accommodation in the County, their response was counted as 0.5 in each category.

Results of the weekday survey were multiplied by five to represent the five weekdays, and the results from the weekend survey were multiplied by 2 to represent the two weekend days (Table 3).

Park visits per resident, employee and visitor were calculated using Countywide estimates (Table 3). The total worker responses from the survey were divided by the current estimate of employees working within Santa Cruz County<sup>1</sup> to derive park visits per worker. Park visits per resident were estimated by dividing the resident responses by the current estimate of residents in the County<sup>2</sup>. Park visits per visitor staying in visitor accommodation were estimated by dividing the responses by the estimate of the total number of visitors staying in visitor accommodation per night.<sup>3</sup>

Weighting factors for worker park visits and visitor park visits were derived in the following ways. To get a weighting factor for worker park use relative to resident park use, the park visits per worker ratio was divided by the park visits per resident ratio (Table 4). To get a weighting factor for visitor park use relative to resident park use, the park visits per visitor ratio was divided by the park visits per resident ratio (Table 5).

Based on survey results and the calculations described above, it is estimated that workers use the parks 1.1 times that of a resident, and visitors staying in visitor accommodation use the parks 3.8 times that of a resident. To be conservative, a worker weighting factor of .5, and a visitor weighting factor of .5 are used in the study.

#### **Note Regarding Proximity**

The intercept survey included a question about which specific neighborhood and on what street park users live, work or stay, to provide more detailed geographic information than merely whether the location was in the County or outside the County. These results were tabulated by existing Park Dedication Areas to determine if park users live, work, or were staying in the same Park Dedication Area as the park. Using the same weighting methods described above, the results are shown in Table 6. Most park users (69%) do not live, work or stay in the same Park Dedication Area as the park they are visiting. Most County Park users (87%) do live, work or stay somewhere in Santa Cruz County. For this reason, it is

<sup>1</sup> According to the "2018 Regional Growth Forecast Technical Documentation" from Association of Monterey Bay Area Governments, June 2018, the most recent model year was 2015, when there were an estimated 116,050 jobs in the County.

<sup>&</sup>lt;sup>2</sup> According to the "2018 Regional Growth Forecast Technical Documentation" from Association of Monterey Bay Area Governments, June 2018, the most recent model year was 2015, when there were an estimated 273,594 residents in the County.

<sup>&</sup>lt;sup>3</sup> According to personal communication with Denise Harris, Visit Santa Cruz County, on November 20<sup>th</sup>, 2018. There are 4,150 lodging rooms (hotel/motel/B&B) and 530 vacation rentals in the County, and in 2017 the average occupancy rate was 70.8%. To estimate the number of visitors on any given day staying in visitor accommodation, we conservatively estimated 2 people per lodging room and 4 people per vacation rental, times an occupancy rate of 70.8%.

assumed that the County Parks system works as an integrated network for people within the County, and that people are not likely to only visit the parks that are in the same Park Dedication Area that they are working, living or staying in. Based on this assumption, the weighting factors for workers and visitors are more appropriately based on the number of park users living, working and staying anywhere within the County rather than within the same Park Dedication Area as the park.

TABLE 1: SURVEY RESULTS: WEDNESDAY OCTOBER 3							
Park	Resident	Worker	Visitor	Other	Valid Surveys		
Brommer	13.5	5.5	0	0	19		
East Cliff Parkway	43.5	18.5	9	11	82		
Felton Covered Bridge	29	12	3	2	46		
Greyhound Rock	4	1	1	16	22		
Pinto Lake	31	15	0	7	53		
Seascape	6.5	1.5	1	0	9		
Simpkins Family Swim Center	29.5	10.5	0	2	42		
Total	157	64	14	38	273		
Adjustment Factor	5	5	5	5			
Weighted Weekday Visits	785	320	70	190			

TABLE 2: SURVEY RESULTS: SATURDAY	TABLE 2: SURVEY RESULTS: SATURDAY OCTOBER 6							
Park	Resident	Worker	Visitor	Other	Valid Surveys			
Brommer	21	8	0	1	30			
East Cliff Parkway	21	12	3	3	39			
Felton Covered Bridge	43.5	18	7.5	15	84			
Greyhound Rock	8	5	5	32	50			
Pinto Lake	130	81	0	4	215			
Seascape	33	15	17	5	70			
Simpkins Family Swim Center	29.5	20.5	2	4	56			
Total	286	159.5	34.5	64	544			
Adjustment Factor	2	2	2	2				
Weighted Weekend Visits	572	319	69	128				

TABLE 3: COMBINED AND WEIGHTED SURVEY RESULTS						
Park	Resident	Worker	Visitor	Other		
Weekend and Weekday Weighted Visits	1357	639	139	318		
Service Population	273,594	116,050	7,377			
1000 visits per worker, resident or visitor	5.0	5.5	19.1			

TABLE 4: WORKER WEIGHTING FACTOR				
	1,000 visits per capita			
Workers	5.5			
Residents	5.0			
Worker Weighting Factor	1.1			

TABLE 5: VISITOR WEIGHTING FACTOR				
	1,000 visits per capita			
Visitors	18.8			
Residents	5.0			
Visitor Weighting Factor	3.8			

TABLE 6: WEIGHTED TOTALS		
	Number	Percent
Live in Same District as Park	545	23%
Work in Same District as Park	126	5%
Visitor Staying in Same District as Park	66	3%
Don't live, work or stay in same district as Park	1620	69%
Total weighted surveys	2357	



# 2020/21 Capital Improvement Program County of Santa Cruz

5-Year Capital Improvement Program Summary for Roads, Drainage, Sanitation, Flood Control, Roadside Betterments, Parks and County Facilities.

Summary of Identified Capital Improvement Projects Needed at Build-Out of the County's General Plan.



Prepared by the Department of Public Works in conjunction with the County Administrative Office and the Planning Department.



Photo: LEO's Haven Playground at Chanticleer County Park. Photo credit to Diev Hart.

# CAPITAL IMPROVEMENT PROGRAM FISCAL YEAR 2020/21

The 2020/21 Capital Improvement Program was compiled by the County Department of Public Works in conjunction with the County Administrative Office and the Planning Department.

Capital Improvement project information was also provided by the Health Services Agency,
Probation Department, Sheriff's Office, General Services, Agricultural Commissioner
and Parks, Open Space and Cultural Services.

Electronic copies of this document are available on the Public Works website located at <a href="http://dpw.co.santa-cruz.ca.us">http://dpw.co.santa-cruz.ca.us</a>

The content of this book was compiled and prepared with pre-COVID-19 estimated budgets. Funding for these projects may no longer be accurate due to anticipated revenue losses. Updated project funding will be provided in the 2021-2022 CIP.

#### **HOW TO READ PROJECT PAGES**

CIP Number: Unique CIP project numbers for each project that help identify the type of project.

Master Project Number: The main project number or Job Ledger number assigned to the project.

Other Project Numbers: Any other project or identifying numbers associated with the project.

Supervisorial District(s): Contains all Board of Supervisor Districts affected by the project.

District/CSA: Only used if the project is for a Special District or County Service Area.

Strategic Plan: Identifies how the project relates to the County's strategic plan.

Map showing general

location of the project.

Location: The general area of the County

project.

Planning Area:

Department.

Based on Planning

Estimated Completion

Date: Estimated date

Background: Provides

a brief history and/or

explanation of the

Funding Sources:

to date, and any

Shows actual funding

sources for the project

remaining funding yet

to be identified. Some

funding sources are

currently pending.

at time of printing.

Description &

project.

#### COUNTY OF SANTA CRUZ 2020/21 CAPITAL IMPROVEMENT PROGRAM

Contains the official name of the project.

Photo, floor plan, or rendering of the project.

Project type: Shows type of the project.

Funding Status: Current funding status at time of printing.

Project Status: Current project status at time of printing.

Impact to Operations: Shows the fiscal and personnel impacts the project will have.

Contains the original estimated cost as a stand-alone number. Then shows the breakdown of the estimated costs of the project as the project implementation has progressed.

All prior year costs at time of printing.

Prior Fiscal Year Actual Costs.

CIP NUMBER: SW-P-4

MASTER PROJECT NUMBER: P51841

OTHER PROJECT NUMBERS: N/A

SUPERVISORIAL DISTRICT(S): 3 DISTRICT/CSA: DCSD STRATEGIC PLAN: 4.B

#### DAVENPORT RECYCLED WATER PROJECT



PROJECT TYPE: Sanitation
FUNDING STATUS: Fully Funded
PROJECT STATUS: Complete

PLANNING AREA: North Coast
ESTIMATED COMPLETION DATE: Complete

#### **DESCRIPTION & BACKGROUND:**

This construction project upgraded the treatment facility to disinfected tertiary treated water, constructed a new storage pond and truck fill station and dredged the existing wastewater storage lagoon.

#### IMPACT TO OPERATIONS:

The existing treatment plant used spray fields to discharge treated effluent and when the fields were overly saturated of a new recycled water pond and truck fill station allows for a local farmer to use the recycled water, thus removing the need for the spray fields. Additionally, dredging the lagoon allows for approximately 8 feet of additional storage. By dredging the existing lagoon and increasing the wastewater volume capacity of the lagoon by 800,000 gallons the project eliminated any future incident of the lagoon reaching overcapacity and the requiring hauling of the wastewater with a cost of approximately \$500,000.

ESTIMATED PROJECT COSTS					
Initial Estimate	\$	4,334,584			
Preliminary	\$	598,294			
Design	\$	349,933			
Acquisition	\$				
Construction	\$	4,205,257			
Other	\$	10,124			
Total Estimated Cost	\$	5,163,608			

FUNDING SO	UKCES	
DWR Grant	\$	178,662
CDBG Grant	\$	1,395,349
SWRCB Grant	\$	3,165,867
District Funds	\$	423,730
	\$	-
	\$	
Total Project Funding	\$	5,163,608
Funding Not Yet Identified	\$	-

Total project costs.

Current Fiscal Year Estimated Actuals.

New Proposed Budget Amount.

Future Years shows amounts that will be added in the Adjusted Budget or are being planned for future budgets.

### This Page Intentionally Left Blank

TABLE OF CONTENTS	
Section I Executive Summary	1 to 7
Section II County Facilities and Programmed Projects	8
Agricultural Weights and Measures, Mosquito and Vector Control Office Remodel	9
Capital Projects: Animal Services - Animal Shelter Renovation Project	10
Capital Projects: Highway 1 Mar Vista Bicycle and Pedestrian Overcrossing	11
Capital Projects: Monterey Bay Scenic Sanctuary Trail Segments 10-11	12
Capital Projects: Library Project - Aptos Branch Library	13
Capital Projects: Library Project - Boulder Creek Branch Library	14
Capital Projects: Library Project - Felton Branch Library	15
Capital Projects: Library Project - La Selva Beach Branch Library	16
Capital Projects: Library Project - Live Oak Branch Library	17
Capital Projects: Library Project - Live Oak Library Annex	18
General Services Department: County Office Building Improvements	19
General Services Department: Solar Installation Project	20
Health Services Agency: 1060/1070 Emeline Various - Emeline Campus	21
Health Services Agency: 1060 Emeline and 1430 Freedom Blvd, Ste B Window Replace	22
Health Services Agency: 1080 Emeline Remodel - Emeline Campus	23
Health Services Agency: 1430 Freedom Boulevard, Suite D Reception	24
Health Services Agency: Behavioral Health Office Building - Freedom Campus Watsonv	25
Health Services Agency: Front Street	26
Health Services Agency: Harbor Vet Remodel (Behavioral Health Unit)	27
Health Services Agency: Various Buildings	28
Public Safety and Justice: Juvenile Hall Multi-Use Recreation Building	29
Public Safety and Justice: Juvenile Hall Renovation and Upgrades (Seed to Table)	30
Public Safety and Justice: Rountree Rehabilitation and Re-Entry Project	31
County Facilities Fund 40 Financing Summary	32
Section III Public Works Programmed Projects	33
Public Works Projects in Multiple Districts	34
2018 Measure D Resurfacing Project	35 - 36
2019 Measure D Resurfacing Project	37 - 38
2020 Measure D Resurfacing Project	39 - 40
2021 Measure D Resurfacing Project	41
2020 RSTP-STIP Resurfacing Projects	42
Enhanced Rainfall Monitoring Equipment X-Band Radar Facility	43
Freedom Sewer Rehabilitation Phase I	44
Freedom Sewer Rehabilitation Phase II	45
Green Valley Road at Casserly Creek Tributary Bridge Replacement	46
La Madrona Drive, El Rancho Road and Swanton Road Guardrail Replacement	47
Pajaro River Flood Risk Reduction Project Design and Construction	48
Striping and Guardrail Improvements	49
Swanton Road and Old Santa Cruz Highway Clean / Paint Steel Bridge Members	50

TABLE OF CONTENTS	
Public Works Projects in District 1	51
2018 Full Depth Recycle and Overlay Project	52
East Cliff Drive from 7th Avenue to 14th Avenue Pedestrian Improvements	53
East Cliff 17th Avenue to Palisades Avenue Pedestrian Improvements	54
Main Street Improvements	55
Soquel Drive to 41st Avenue Dedicated Right Turn Lane	56
Soquel Drive to Soquel Avenue Dedicated Right Turn Lane	57
Soquel Drive at Robertson Street Intersection Signalization	58
Widen Capitola Road from 7th Avenue to 17th Avenue from Two Lanes to Four Lanes	59
Widen Capitola Road from Chanticleer Avenue to 30th Avenue from Two Lanes to Four	60
Public Works Projects in District 2	61
Aptos Village Plan Improvements Phase I and II	62
Buena Vista Drive Road Rehabilitation Project	63
Buena Vista Landfill Mini-Flare	64
Buena Vista Landfill Organics Processing Facility	65
Buena Vista Landfill Transfer Station	66
Coastal Ecosystem Resiliency Project for the Lower Watsonville Slough USACE Cap	67
Monument Avenue Sewer Extension	68
Pinehurst and Greenbrier Pedestrian Improvements	69
Place De Mer (CSA 2) Stair Repair	70
Redwood Road at Brown's Creek Tributary Bridge Replacement	71
Rio Del Mar Flats Drainage Project	72
State Park Drive Improvements Seacliff Village	73
Valencia Road at Valencia Creek and Spreckels Drive at Aptos Creek Bridge Embank	74
Public Works Projects in District 3	75
Davenport Drinking Water Improvements Phase III	76
Davenport Recycled Water Project	77
Swanton Road at Big Creek Bridge Replacement	78
Public Works Projects in District 4	79
Holohan Road at Highway 152 Intersection Improvements	80
Los Arboles Pump Station Drainage Improvements	81
Trembley Lane Lift Station Pump Replacement/Relocation	82
Public Works Projects in District 5	83
Ben Lomond Transfer Station Lighting Retrofit Project	84
Ben Lomond Sediment Pond Repair	85
Boulder Creek Wastewater Treatment Plant Equalization Tank and Mixer Replace	86
Brimblecom Road at San Lorenzo River Bridge Replacement	87
Conference Drive at Zayante Creek Bridge Scour Mitigation	88
East Zayante Road at Zayante Creek Concrete Bridge Spall repair	89
Either Way at San Lorenzo River Bridge Replacement	90
Fern Drive at San Lorenzo River Bridge Replacement	91

TABLE OF CONTENTS	
Forest Hill Drive at Bear Creek Bridge Replacement	92
La Madrona Drive Guardrail Replacement	93
Larkspur Street at San Lorenzo River Bridge Replacement	94
Lompico Road at Lompico Creek Bridge Replacement	95
Pleasant Way at San Lorenzo River Bridge Replacement	96
Quail Hollow Road at Zayante Creek Bridge Replacement	97
Rancho Rio Avenue at Newell Creek Bridge Replacement	98
San Lorenzo Way at San Lorenzo River Bridge Replacement	99
Two Bar Road at Two Bar Creek Bridge Rehabilitation	100
Public Works Disaster Recovery Projects	101
March 2011 Storm Damage Various Projects	102
2016 Storm Damage Various Projects	103
Winter 2017 Storm Damage Various Projects	104
Storm Damage Individual Project Lists	105 - 114
Public Works Financing Summary for Various Funds	115 - 119
Section IV Parks, Open Space and Cultural Services Programmed Projects	120
2016 and 2017 Storm Disasters	121
Aldridge Lane Park - Park Improvements	122
Aptos Village Park Deferred Maintenance	123
Bert Scott Estate Deferred Maintenance	124
Brommer Park - Park Improvements	125
Carmichael Trail Park Improvements	126
Chanticleer Park Phase 1 Improvements	127
Chanticleer Park Phase 2 Improvements	128
Davenport Landing Restroom Replacement	129
Felton Discovery Park - Park Development	130
Freedom Lake Restoration	131
Heart of Soquel Phase 2 and 3 Improvements	132
Hidden Beach Playground Replacement	133
Highland Parks Deferred Maintenance	134
Merk Road Property Roof Replacement	135
Mesa Village Park Deferred Maintenance and Park Improvements	136
Moran Lake Park - Park Improvements	137
Ocean Street Extension Trail	138
Pinto Lake Park Bike Pump Track	139
Pinto Lake Park Deferred Maintenance and Improvements	140
Quail Hollow Ranch Deferred Maintenance	141
Rockview Coastal Access Improvements	142
Scott Park Deferred Maintenance and Improvements	143
Seacliff Village Park Phase 2 Improvements	144
Seacliff Village Park Phase 3 Improvements	145

TABLE OF CONTENTS	
Seascape Beach Coastal Access (via Palo Alto Stairway) Deferred Maintenance	146
Shore Trail / Beach Island Pathway Access Improvements	147
Simpkins Family Swim Center Deferred Maintenance and Improvements	148
Soquel Lions Park - Park Improvements	149
South County Parks	150
The Farm Park Phase 2 Improvements	151
Veteran's Memorial Building Deferred Maintenance	152
Willowbrook Park - Park Improvements	153
Parks Financing Summary for Various Parks Funds	154 - 158
Section V Unprogrammed Projects	159 - 171
Section VI Appendix	172
The County of Santa Cruz Strategic Plan 2018-2024	173 - 174
County Planning Areas Map	175
CIP Numbering System	176
Glossary of Terms	177 - 178
Alphahetical Project Listing	170 - 182

# 2020/21 Capital Improvement Program County of Santa Cruz

**Executive Summary** 





#### **EXECUTIVE SUMMARY**

The 2020/21 Capital Improvement Program (CIP) presents a five-year financing implementation plan for capital improvement projects within the unincorporated County; Parks, Open Space and Cultural Services; and County Facilities located countywide. The CIP is an outgrowth of cooperative planning, programming and financing efforts through the County Administrative Office and by the County's land use departments including Planning, Public Works, and Parks, Open Space and Cultural Services, as well as non-land use departments including the Health Services Agency, General Services Department, Probation, and the Sheriff's department. The content of this book was compiled and prepared with pre-COVID-19 estimated budgets. Funding for these projects may no longer be accurate due to anticipated revenue losses. Updated project funding will be provided in the 2021-2022 CIP. This document is organized as follows:

#### **Section I: Executive Summary and Overview**

#### Section II: County Facilities and Programmed Projects

This section contains individual project pages for programmed current and upcoming projects for County facilities, as well as recently completed projects to present the final project costs upon completion. These project pages include expenditure plans that provide prior year expenditures, actual expenditures for fiscal year (FY) 2018/19, total estimated actual (EA) costs for the current FY 2019/20, budgets for the second year of the two-year budget cycle for FYs 2019/20 and 2020/21, and the planned expenditures for FY 2021/22 and beyond. The section concludes with a financing summary of the County facilities Fund 40 budget as submitted in the proposed 2020/21 budget. The Fund 40 Financial Summary in the appendix is a list of all available appropriations for capital projects, whether programmed or unprogrammed. The project pages in this section generally reflect the entire budgeted amounts for each individual project, regardless of whether the funds have been appropriated.

#### Section III: Public Works Programmed Projects

This section contains individual project pages for programmed current and upcoming projects for Public Works, as well as recently completed projects to present the final project costs upon completion. These project pages are separated by Supervisorial District that include expenditure plans that provide prior year expenditures, actual expenditures for FY 2018/19, total EA costs for the current FY 2019/20, budgets for the second year of the two-year budget cycle for FYs 2019/20 and 2020/21, and the planned expenditures for FY 2021/22 and beyond. As directed by the Board of Supervisors, funding continues to be included for disability access projects in a number of planning areas. Additionally, Public Works is expected to receive \$2.7 million in Measure D funds for County road resurfacing for each FYs 2019/20 and 2020/21. Measure D projects for FYs 2017/18 and 2018/19 have been completed and total project costs are being finalized. Any funding that is not used on a Measure D project year will be applied to future paving projects. The final portion of this section contains storm damage project information and lists, which have been revised to provide more detailed information including status, original damage estimates, estimated construction years, and additional financial information. This section concludes with financing summaries for several funds utilized by Public Works to finance portions of their projects.

#### Section IV: Parks, Open Space and Cultural Services Programmed Projects

This section contains individual project pages for programmed current and upcoming projects for the Parks, Open Space and Cultural Services department, as well as recently completed projects to present the final project costs upon completion. These project pages include expenditure plans that provide prior year expenditures, actual expenditures for FY 2018/19, total EA costs for the current FY 2019/20, budgets for the second year of the two-year budget cycle for FYs 2019/20 and 2020/21, and the planned expenditures for FY 2021/22 and beyond. This section concludes with financing summaries for several funds utilized by Parks, Open Space and Cultural Services to finance portions of their projects.

#### **Section V: Unprogrammed Projects**

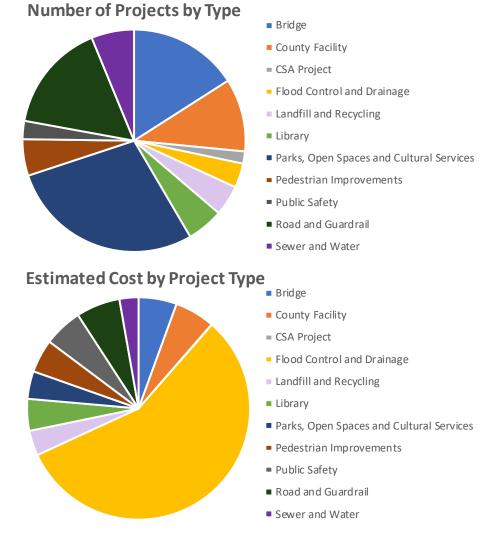
A list of unprogrammed road, roadside, sanitation, flood control, parks, and recycling and solid waste projects are provided in section five of this document. These projects currently have no funding or limited funding available but may be considered for future projects in the next five years and meets requirements of unincorporated County service level needs at build-out under the 1994 General Plan.

#### **Section VI: Appendix**

Includes the County Strategic Plan for 2018 through 2024, all projects in alphabetical order, a map of the County General Plan areas, CIP project ID codes, and a glossary of terms.

The 2020/21 Capital Improvement Program includes 113 capital projects, excluding the Public Works and Parks storm damage projects, at an estimated cost of \$803.4 million for planning, design, right-of-way acquisition and construction.

Projects by Type	Number of Projects	Total Est. Costs
Bridge	18	\$44,480,211
County Facility	12	\$46,879,844
CSA Project	2	\$419,987
Flood Control and Drainage	4	\$455,456,631
Landfill and Recycling	5	\$29,307,898
Library	6	\$37,217,907
Parks, Open Spaces and Cultural Services	32	\$32,340,037
Pedestrian Improvements	6	\$38,848,156
Public Safety	3	\$45,065,197
Road and Guardrail	18	\$51,240,709
Sewer and Water	7	\$22,181,684
Grand Total	113	\$803,438,261



The estimated damages for Parks during the 2016 and 2017 winter storm events are \$799,196. Estimated damages for the Public Works winter storm events of 2016 and 2017 are \$119,025,000. Public Works is also continuing to work on repairs that occurred during winter storms of March 2011, which caused a total of \$18,750,000 in damages.

Disaster recovery projects are reimbursed at a rate of 75% for FEMA and 88.53% for FHWA, with an additional 18.75% by CalOES for the portion that is not reimbursed by FEMA or FHWA. An average of 6.25% of matching funds are contributed by the County of Santa Cruz.

Public Works staff continue to work closely with the Federal Emergency Management Agency (FEMA), the Federal Highway Administration (FHWA), and the California Office of Emergency Services (CalOES) to calculate anticipated repair costs and obtain all available funding.

Storm Damage Disaster Recovery	Total Est. Costs
Public Works March 2011 Storm Damage Projects	\$18,750,000
Public Works 2016 Storm Damage Projects	\$9,025,000
Public Works Winter 2017 Storm Damage Projects	\$110,000,000
Parks 2016 and 2017 Storm Damage Projects	\$799,196
Grand Total	\$138,574,196

The content of this book was compiled and prepared with pre-COVID-19 estimated budgets. Funding for these projects may no longer be accurate due to anticipated revenue losses. Updated project funding will be provided in the 2021-2022 CIP.

#### **Goals of the Capital Improvement Program**

The Capital Improvement Program (CIP) is developed to address elements of the County's General Plan as well as other planning documents and master plans. The goals for the CIP include:

- Maintain and upgrade infrastructure to support rural, suburban and business communities.
- Develop capital projects to meet community needs.
- Align capital budgets with adopted policies and plans.
- Link the County's development and fiscal planning processes.

#### **Preparation**

This CIP is prepared in conjunction with the annual proposed budget. All proposed project worksheets are submitted to the Department of Public Works Department to be compiled and published in this document. The CIP is accepted and filed by the Board of Supervisors during a regular meeting in May and then referred to the Planning Commission to conduct a study session of the document to ensure conformance with the General Plan. The CIP is then reviewed by the Board of Supervisors during a June study session. Comments made during both study sessions may either impact the current year projects or be incorporated into future capital projects as appropriate. Throughout the year individual projects are taken to the Board of Supervisors to provide project updates.

#### **Funding Sources**

Funds for capital improvement projects are provided through a variety of sources including: State and Federal funding, Special Revenue Funds and Enterprise Funds. Many revenue categories are restricted, with expenditures limited to certain types of projects. The next section highlights some of the funding sources that were utilized by the projects listed in this CIP.

#### **Special Revenue Funding**

A Special Revenue Fund is used to account for the proceeds of revenue sources that are restricted to expenditures for specific purposes. Special Revenue Funds include entitlement or subvention funds and developer fee funds. An example of an entitlement fund is the Gas Tax, whereby funds are distributed based on population. Special revenue funding includes:

**Transportation Improvement Fees:** Collected as development impact fees to finance traffic-related improvements needed at General Plan build-out and within specific planning areas.

**Roadside Improvement Fees:** Collected as development impact fees to finance identified roadside improvements needed at General Plan build-out and within specific planning areas.

**Gas Taxes:** Funds support the overall planning, maintenance, and operation of the County's transportation system. Funds may be used for development review, transportation modeling, traffic signal operation and coordination, and streetlight system maintenance. Gas Tax use must comply with State and Federal regulations and must be directly related to street construction or maintenance. Revenue is distributed by the State according to established formulas, based on road miles maintained and number of registered vehicles.

**Highway Safety Improvement Program:** A Federal program that funds safety improvement projects to reduce the number and severity of collisions at hazardous highway locations, sections and elements on any public road, any public surface transportation facility, or any publicly owned bicycle or pedestrian pathway or trail.

**Highway Bridge Program:** Part of the Federal Highway Act whose funds are to be used for the reconstruction and rehabilitation of our County bridges.

**Federal Emergency Management Agency (FEMA):** Funds are made available to the County through the Stafford Act when a disaster occurs and there is a presidential declaration of a disaster area. These monies are to be spent on debris removal and repairing roads to their pre-disaster condition on non-federal routes.

California Office of Emergency Services Disaster Relief Funds (CalOES): Funds are made available to the County from the State government through the California Disaster Assistance Act when a disaster has occurred and there is a Governor's proclamation of a disaster area.

**Federal Highway Administration Emergency Relief (FHWA):** Funds are available for the repair of Federal-aid highways or roads on Federal lands that have been significantly damaged by natural disasters.

**Measure D Funds:** Countywide 1/2 cent sales tax measure to fund local streets and road maintenance, bicycle and pedestrian projects (especially near schools), safety projects, transit and paratransit service, and numerous essential transportation projects and programs throughout the County.

**Senate Bill 1 (SB1):** The Road Repair and Accountability Act of 2017. This bill invests \$52 billion over the next decade to fix roads, freeways and bridges in communities across the State of California. This funding is split, with \$26 billion for state highways and \$26 billion for local needs.

**Measure S Funds:** Voter approved Measure S authorized \$67 million bond funds to finance capital improvements throughout the entire Santa Cruz City/County Public Library system. The County of Santa Cruz's share of this fund is \$32.5 million. The remaining funds are allocated to the libraries located within the surrounding cities, excluding Watsonville.

#### **Enterprise Funds**

Enterprise Funds are proprietary funds used to account for activities with an associated user charge. Enterprise Funds are maintained by adopted rates and are not subsidized by the General Fund. User rates support the full cost of operations, maintenance, capital, and reserve requirements. Enterprise Funds used for the 2020/21 Capital Improvement Program include:

**Sewer Service Fund:** Established to maintain, rehabilitate, and replace sewer infrastructure. Revenue is derived from sewer service charges collected from residents and businesses with connections to the County-maintained sewer lines. Capital projects include rebuilding sewer lift stations, pump station improvements, and the maintenance or replacement of sewer lines.

**County Service Area/Special Districts:** The County Service Area (CSA)/Special Districts are created by local communities who desire expanded service levels in areas where residents agree to pay an annual benefit assessment for the specified service(s) identified at the time of the formation of the CSA. CSAs can be authorized to provide a wide variety of services, including expanded road maintenance, fire protection, park and recreation facilities, libraries, landscaping, and parking services.

**Park Dedication Funds:** These funds are derived from fees collected on new residential construction or remodels, to offset the impacts of increased population. Funds are restricted for capital projects in parks.



#### **Grants and Minor CIP Funds**

Each year, County departments apply for and receive funding from various grant awards. Many of the grant funds received are specified to assist in development or improvements to infrastructure. By pursuing grant opportunities, the County is able to maximize local project funds. Some of the grants used to fund CIP projects include:

- California Boating and Waterways Grants: provides funding for coastal improvement projects
- Bridge Preventative Maintenance Program Grants: used to extend useful life of the County's bridges
- Safe Routes to Schools Grant: part of the Active Transportation Program that addresses traffic safety issues near schools
- Regional Surface Transportation Program
- Surface Transportation Block Grant
- Air Quality Control Grants per AB 2766

#### **Types of CIP Projects**

**Bridges:** This category highlights improvements to the County's bridge system. Projects may include maintenance, repairs, and complete replacements of County bridges.

**County Facilities:** This category includes the establishment of solar power to several County facilities located throughout Santa Cruz County by the General Services Department, Improvements to Juvenile Hall and Rountree detention centers, upgrades to County facilities, and library projects including branches located in Aptos, Boulder Creek, Felton, La Selva Beach, and Live Oak.

**Disaster Recovery Projects:** Capital projects that were created by a disaster such as a storm, earthquake, or other event.

**Drainage Improvements:** Drainage projects include storm drain line construction or rehabilitation, drainage pump station construction, and drainage system facilities.

**Flood Control Improvements:** Flood Control projects include reconstruction of levees and pump station upgrades on the Pajaro River and Salsipuedes Creek.

**Parks, Open Space and Cultural Services:** Projects include both new construction and rehabilitation of existing park facilities.

**Pedestrian Safety Improvements:** Improvements to the Countywide transportation system include ADA access ramps, sidewalks, street trees, and streetscapes. Projects are intended to improve safe pedestrian access throughout the County.

**Road Improvements and Traffic Safety:** This category highlights improvements to the County's road system. Projects may include guardrails, street and intersection widening, bike and bus facilities, parking, traffic signals, pavement rehabilitation, pavement and concrete replacement, road widening, and grade adjustments.

**Sanitation:** Sanitation improvements include sewer needs that are located in the Freedom County Sanitation District (FCSD), and water/sewer needs located in the Davenport County Sanitation District (DCSD). Sewer services are also provided to five small sanitation county service areas (CSAs).



#### **Conclusion**

This summary presents only some of the highlights of the 2020/21 Capital Improvement Program. Due to the large number of projects, it is not possible to discuss each project individually. For more information on specific projects, individuals are encouraged to contact the appropriate department who is responsible for coordinating the work.

The 2020/21 CIP has been reviewed for conformance with the 1994 General Plan/Local Coastal Program by the Planning Department, as required in Santa Cruz County Code §13.01.130(c). The Planning Department has confirmed all of the improvements listed in this CIP are consistent with the General Plan/Local Coastal Program Land Use Plan.

# 2020/21 Capital Improvement Program County of Santa Cruz

County Facilities and Programmed Projects





CIP NUMBER: C-P-1 SUPERVISORIAL DISTRICT(S): 3

MASTER PROJECT NUMBER: GL191051 DISTRICT/CSA: CSA 53
OTHER PROJECT NUMBERS: N/A STRATEGIC PLAN: 6.C

# AGRICULTURAL WEIGHTS AND MEASURES, MOSQUITO AND VECTOR CONTROL: OFFICE REMODEL





**PROJECT TYPE:** Ag. Weights and Measures, Mosq. and Vector

**FUNDING STATUS:** Fully Funded **PROJECT STATUS:** Complete

LOCATION: Mid County
PLANNING AREA: Live Oak

**ESTIMATED COMPLETION DATE:** Complete

#### **DESCRIPTION & BACKGROUND:**

Remodel of the existing building, including the addition of laboratories, meeting rooms, additional storage, and upgrades to the electrical and mechanical systems.

#### **IMPACT TO OPERATIONS:**

The project will provide an updated facility for delivering services for protection of public health, safety and welfare. The construction of a laboratory will improve surveillance-based vector control activities. The laboratory will provide the Mosquito and Vector Control District the capability for rapid identification and testing of mosquitoes for viruses and pesticide resistance, the ability to test for disease prevalence in mosquitoes and ticks, and the ability to improve current integrated pest management practices through better monitoring and understanding of our local mosquito populations.

ESTIMATED PROJECT COSTS											
Initial Estimate	\$	989,000									
Preliminary	\$	-									
Design	\$	124,295									
Acquisition	\$	-									
Construction	\$	1,480,960									
Other	\$	121,215									
Total Estimated Cost	\$	1,726,470									

FUNDING SOURCES											
CSA 53 Fund Balance	\$	1,726,470									
	\$	-									
	\$	-									
	\$	-									
	\$	-									
	\$	-									
Total Project Funding	\$	1,726,470									
Funding Not Yet Identified	\$	-									

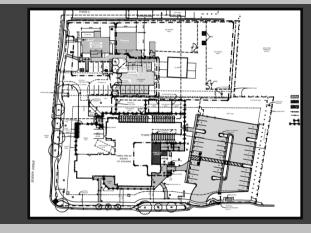
5 YEAR EXPENDITURE PLAN																	
Prior Years 2018/19 Act 2			2019/20 EAs 20		2020	/21	2021/22		2022/23		2023/24		2024/25		Future Years		Total
\$1,567,971	\$	78,704	\$	79,795	\$	-	\$	-	\$	-	\$	-	\$	-	\$	-	\$1,726,470

CIP NUMBER: C-P-2 SUPERVISORIAL DISTRICT(S): 1

MASTER PROJECT NUMBER: GL 191024 DISTRICT/CSA: N/A

OTHER PROJECT NUMBERS: N/A STRATEGIC PLAN: 6.A, 6.C

# CAPITAL PROJECTS: ANIMAL SERVICES - ANIMAL SHELTER RENOVATION PROJECT



BOSTWICK
LN

N SWYNGOOX

NOONICUEZ ST

LOLA WY

**PROJECT TYPE:** Capital Projects **FUNDING STATUS:** Fully Funded

**PROJECT STATUS:** Design and Permitting Phase

LOCATION: Mid County
PLANNING AREA: Live Oak

**ESTIMATED COMPLETION DATE:** 06/2022

#### **DESCRIPTION & BACKGROUND:**

General interior renovation of existing primary animal shelter facility, conversion of accessory structure to cat café, and construction of new volunteer training building, and related site improvements.

#### **IMPACT TO OPERATIONS:**

Renovation of the existing facility will improve overall operational efficiencies and allow for expansion of existing volunteer programs and animal support related programs. Operating costs will be provided by the Santa Cruz County Animal Shelter who operates this branch.

ESTIMATED PROJECT COSTS											
Initial Estimate	\$	3,603,684									
Preliminary	\$	22,915									
Design	\$	1,291,793									
Acquisition	\$	-									
Construction	\$	2,288,976									
Other	\$	-									
Total Estimated Cost	\$	3,603,684									

FUNDING SOURCES										
Other Bond Funds	\$	1,371,477								
	\$	-								
	\$	-								
	\$	-								
	\$	-								
	\$	-								
Total Project Funding	\$	1,371,477								
Funding Not Yet Identified	\$	2,232,207								

	5 YEAR EXPENDITURE PLAN															
Prior Years 2018/19 Act		2019/20 EAs		2020/21	2021/22		2022/23	2023/24		2024/25		Future Years		Total		
\$	-	\$	22,915	\$	278,103	\$ 1,070,459	\$ 2,232,207	\$	-	\$	-	\$	-	\$		\$3,603,684

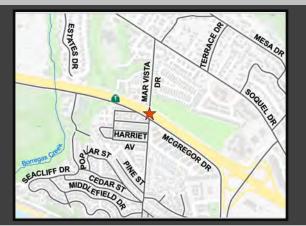
CIP NUMBER: C-P-3 SUPERVISORIAL DISTRICT(S): 2

MASTER PROJECT NUMBER: GL 601000 DISTRICT/CSA: N/A

OTHER PROJECT NUMBERS: P63060 STRATEGIC PLAN: 3.B, 4.A

# CAPITAL PROJECTS: HIGHWAY 1 MAR VISTA BICYCLE AND PEDESTRIAN OVERCROSSING





**PROJECT TYPE:** Capital Projects **FUNDING STATUS:** Partially Funded

**PROJECT STATUS:** Project Approval and Environmental Document

**LOCATION:** South County **PLANNING AREA:** Aptos

**ESTIMATED COMPLETION DATE: 2024** 

#### **DESCRIPTION & BACKGROUND:**

The Highway 1 Mar Vista Bicycle and Pedestrian Overcrossing will provide a safe link between schools, the beach, residential neighborhoods and retail centers on each side of Highway 1. The Mar Vista crossing will reduce travel distances for bicyclists and pedestrians traveling between Mar Vista Drive at McGregor Drive in Seacliff to Mar Vista Elementary School by up to 1.6 miles and minimize travel through the busy State Park Drive interchange.

#### **IMPACT TO OPERATIONS:**

Continued maintenance of the bicycle and pedestrian overcrossing are anticipated but estimates of these costs are difficult to quantify at this time. Estimates will be provided upon completion of this project.

ESTIMATED PROJECT COSTS												
Initial Estimate	\$	12,915,000										
Preliminary	\$	625,000										
Design	\$	1,260,000										
Acquisition	\$	1,200,000										
Construction	\$	12,000,000										
Other	\$	-										
Total Estimated Cost	\$	15,085,000										

ESTIMATED PROJECT COSTS

FUNDING SOU	FUNDING SOURCES												
RSTPX	\$	525,481											
STIP	\$	6,779,000											
Measure D	\$	300,000											
	\$	-											
	\$	-											
	\$	-											
Total Project Funding	\$	7,604,481											
Funding Not Yet Identified	\$	7,480,519											

	5 YEAR EXPENDITURE PLAN													
Prior \	Years	2018/19 Act	2019/20 EAs	2020/21	2021/22	2022/23	2023/24	2024/25	Future Years	Total				
\$	-	\$ -	\$ 100,000	\$ 525,000	\$ 1,600,000	\$ 3,360,000	\$ 9,500,000	\$ -	\$ -	\$ 15,085,000				

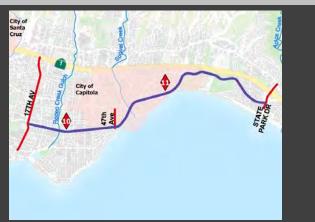
CIP NUMBER: C-P-4 SUPERVISORIAL DISTRICT(S): 1, 2

MASTER PROJECT NUMBER: GL 601000 DISTRICT/CSA: N/A

OTHER PROJECT NUMBERS: P63061 STRATEGIC PLAN: 3.B, 4.A

# CAPITAL PROJECTS: MONTEREY BAY SCENIC SANCTUARY TRAIL SEGMENTS 10-11





PROJECT TYPE: Capital Projects

FUNDING STATUS: Partially Funded

**PROJECT STATUS:** Preliminary Design & Environmental Review

**LOCATION:** Mid and South County

PLANNING AREA: Live Oak, Capitola, Seacliff

**ESTIMATED COMPLETION DATE: 2023** 

#### **DESCRIPTION & BACKGROUND:**

This project will conduct the preliminary design and environmental approval for segments 10 and 11 of the RTC-funded regional rail-trail project. This project spans from 17th Avenue in Live Oak to State Park Drive.

#### **IMPACT TO OPERATIONS:**

Construction of new rail-trail segments will improve multi-modal transportation opportunities. Increased maintenance costs are anticipated for vegetation management and trail resurfacing, although estimates of these costs are difficult to quantify at this time.

ESTIMATED PR	ESTIMATED PROJECT COSTS													
Initial Estimate	\$	3,500,000												
Preliminary	\$	-												
Design	\$	3,500,000												
Acquisition	\$	-												
Construction	\$	-												
Other	\$	-												
Total Estimated Cost	\$	3,500,000												

FUNDING SOURCES											
RTC - Measure D	\$	3,500,000									
	\$	-									
	\$	-									
	\$	-									
	\$	-									
	\$	-									
Total Project Funding	\$	3,500,000									
Funding Not Yet Identified	\$	-									

	5 YEAR EXPENDITURE PLAN																
Prior Years 2018/19 Act 2019/20 EAs 2020/21						2020/21	2021/22 2022/23 2023/24					2024	/25	Futur	e Years	Total	
\$	-	\$	-	\$	25,000	\$1,000,000	\$ 1,00	00,000	\$	1,475,000	\$	-	\$	-	\$	-	\$3,500,000

CIP NUMBER: C-P-5 SUPERVISORIAL DISTRICT(S): 2

MASTER PROJECT NUMBER: GL 191401 DISTRICT/CSA: N/A

OTHER PROJECT NUMBERS: P19521 STRATEGIC PLAN: 5.B, 5.D

## CAPITAL PROJECTS: LIBRARY PROJECT - APTOS BRANCH LIBRARY





**PROJECT TYPE:** Capital Projects **FUNDING STATUS:** Fully Funded

PROJECT STATUS: Design-Build Team Selection

**LOCATION:** South County **PLANNING AREA:** Aptos

**ESTIMATED COMPLETION DATE: 2022** 

#### **DESCRIPTION & BACKGROUND:**

Constructed in 1975, the approximately 8,000-square foot Aptos Branch Library is due for a complete rebuild to address accessibility requirements, upgrade building systems, improve data and connectivity, and to enhance user experience. Project funding provided by the Santa Cruz Libraries Facilities Financing Authority, Measure S for Libraries and County Library Fund.

#### **IMPACT TO OPERATIONS:**

A complete rebuild of the building should result in a reduction of maintenance and operational costs due to the installation of new and more efficient building systems. Operating costs and the majority of maintenance costs will be provided by the Santa Cruz Public Libraries who operate this branch. Planning for a long term maintenance cost share plan is still in development.

	00010
Initial Estimate	\$ 10,000,000
Preliminary	\$ 12,000
Design	\$ 2,482,200
Acquisition	\$ •
Construction	\$ 9,928,800
Other	\$ 1,720,419
Total Estimated Cost	\$ 14,143,419

**ESTIMATED PROJECT COSTS** 

FUNDING SOUI	RCES	
Leonard Trust	\$	600,000
County Library Funds	\$	604,680
Measure S for Libraries	\$	12,938,739
	\$	-
	\$	-
	\$	-
Total Project Funding	\$	14,143,419
Funding Not Yet Identified	\$	-

	5 YEAR EXPENDITURE PLAN															
Pri	Prior Years 2018/19 Act 2019/20 EAs 2020					2020/21	L 2021/22 2022/23 2023/24 2024/25 Future Years							re Years	Total	
\$	18,677	\$	317,979	\$	115,737	\$ 2,618,211	\$ 10,083,309	\$	989,506	\$	-	\$	-	\$	-	\$ 14,143,419

CIP NUMBER: C-P-6 SUPERVISORIAL DISTRICT(S): 5

MASTER PROJECT NUMBER: GL 191402 DISTRICT/CSA: N/A

OTHER PROJECT NUMBERS: P19522 STRATEGIC PLAN: 5.B, 5.D

# CAPITAL PROJECTS: LIBRARY PROJECT - BOULDER CREEK BRANCH LIBRARY





PROJECT TYPE: Capital Projects
FUNDING STATUS: Fully Funded
PROJECT STATUS: Bidding

**LOCATION:** North County

PLANNING AREA: San Lorenzo Valley
ESTIMATED COMPLETION DATE: 2021

#### **DESCRIPTION & BACKGROUND:**

This project consists of renovation of an existing 4,600-square-foot facility that serves the northern San Lorenzo Valley community of Boulder Creek. Improvements to include renovation of the existing restrooms for ADA compliance, reconfiguration and renovation of the central reading room, replacement of septic tank, plus new shelving, lighting, finishes and acoustic improvements as feasible.

#### **IMPACT TO OPERATIONS:**

Replacement of the septic tank and new restrooms should result in a reduction of maintenance and operations costs. The branch is operated by Santa Cruz Public Libraries. Operating costs and the majority of maintenance costs will be provided by the Santa Cruz Public Libraries who operate this branch. Planning for a long term maintenance cost share plan is still in development.

LOTHWINTEDTIK	ESTIMATED I NOTECT COSTS												
Initial Estimate	\$	500,000											
Preliminary	\$	3,600											
Design	\$	300,938											
Acquisition	\$	-											
Construction	\$	1,161,133											
Other	\$	196,263											
Total Estimated Cost	\$	1 661 934											

**ESTIMATED PROJECT COSTS** 

FUNDING SOU	RCES	
County Library Funds	\$	30,234
Measure S for Libraries	\$	1,631,700
	\$	-
	\$	-
	\$	-
	\$	-
Total Project Funding	\$	1,661,934
Funding Not Yet Identified	\$	-

	5 YEAR EXPENDITURE PLAN																
Pr	Prior Years 2018/19 Act 2019/20 EAs 2020						2021/22 2022/23 2023/24 2024/25 Future Years							Total			
\$	48,395	\$	86,106	\$	86,351	\$ 1,441,082	\$	-	\$	-	\$	-	\$	-	\$	-	\$1,661,934

14

CIP NUMBER: C-P-22 SUPERVISORIAL DISTRICT(S): 5

MASTER PROJECT NUMBER: GL 191402 DISTRICT/CSA: N/A

OTHER PROJECT NUMBERS: P19522 STRATEGIC PLAN: 5.B, 5.D

## CAPITAL PROJECTS: LIBRARY PROJECT - FELTON BRANCH LIBRARY





**PROJECT TYPE:** Capital Projects **FUNDING STATUS:** Fully Funded

**PROJECT STATUS:** Construction Close-Out

**LOCATION:** North County

PLANNING AREA: San Lorenzo Valley
ESTIMATED COMPLETION DATE: 2020

#### **DESCRIPTION & BACKGROUND:**

This project consists of construction of a new 8,990-square-foot, one-story library. Includes open floor plan with adult and children's collections, community room, teen room, and study room. Site improvements include a new patio, parking lot, replacement of a culvert with a pedestrian bridge on Bull Creek, and landscape and riparian planting.

#### **IMPACT TO OPERATIONS:**

Operating costs and the majority of maintenance costs will be provided by the Santa Cruz Public Libraries who operate this branch. Planning for a long term maintenance cost share plan is still in development.

Initial Estimate	\$	10,000,000
		·
Preliminary	\$	12,000
Design	\$	1,465,577
Acquisition	\$	-
Construction	\$	9,145,400
Other	\$	1,574,703
Total Estimated Cost	Ś	12.197.680

**ESTIMATED PROJECT COSTS** 

FUNDING SOU	RCES	
Measure S for Libraries	\$	11,493,000
County Library Funds	\$	604,680
Donations	\$	100,000
	\$	-
	\$	-
	\$	-
Total Project Funding	\$	12,197,680
Funding Not Yet Identified	\$	-

	5 YEAR EXPENDITURE PLAN														
<b>Prior Years</b>	2018/19 Act	2019/20 EAs	2020/21	2021/22	2022/23	2024/25	1/25 Future Years								
\$ 1,145,370	\$ 5,998,500	\$ 4,156,741	\$ 897,069	\$ -	\$ -	\$ -	\$ -	\$ -	\$12,197,680						

CIP NUMBER: C-P-7 SUPERVISORIAL DISTRICT(S): 2

MASTER PROJECT NUMBER: GL 191404 DISTRICT/CSA: N/A

OTHER PROJECT NUMBERS: P19524 STRATEGIC PLAN: 5.B, 5.D

# CAPITAL PROJECTS: LIBRARY PROJECT - LA SELVA BEACH BRANCH LIBRARY





**PROJECT TYPE:** Capital Projects **FUNDING STATUS:** Fully Funded **PROJECT STATUS:** Construction

**LOCATION:** South County **PLANNING AREA:** La Selva

**ESTIMATED COMPLETION DATE: 2020** 

#### **DESCRIPTION & BACKGROUND:**

This project consists of the renovation of an existing 2,000-square-foot library. Full renovation of the building interior is planned to include reconfiguration of the entry, circulation desk, adult and children's collections. New windows, doors, flooring and finishes, mechanical, electrical and data systems, shelving and furnishings are planned. Patio improvements will be included as feasible.

#### **IMPACT TO OPERATIONS:**

Improvements should result in some operational improvements for Santa Cruz Public Libraries. The branch is operated by Santa Cruz Public Libraries in space leased from the La Selva Beach Recreation District. Operating costs and the majority of maintenance costs will be provided by the Santa Cruz Public Libraries who operate this branch. Planning for a long term maintenance cost share plan is still in development.

	 ~
Initial Estimate	\$ 500,000
Preliminary	\$ 5,100
Design	\$ 300,938
Acquisition	\$ -
Construction	\$ 1,161,133
Other	\$ 194,763
Total Estimated Cost	\$ 1,661,934

**ESTIMATED PROJECT COSTS** 

FUNDING SOU	RCES	
County Library Funds	\$	30,234
Measure S for Libraries	\$	1,631,700
	\$	-
	\$	-
	\$	-
	\$	-
Total Project Funding	\$	1,661,934
Funding Not Yet Identified	\$	-

	5 YEAR EXPENDITURE PLAN															
Pri	or Years	2018/19	٩ct	2019/20 EAs	019/20 EAs   2020/21   2021/22   2022/23   2023/24   2024/25						24/25	Futu	re Years	Total		
\$	54,335	\$ 189,8	73	\$ 1,106,120	\$ 311,606	\$	-	\$	-	\$	-	\$	-	\$	-	\$1,661,934

CIP NUMBER: C-P-8 SUPERVISORIAL DISTRICT(S): 1

MASTER PROJECT NUMBER: GL 191405 DISTRICT/CSA: N/A

OTHER PROJECT NUMBERS: P19525 STRATEGIC PLAN: 5.B, 5.D

# CAPITAL PROJECTS: LIBRARY PROJECT - LIVE OAK BRANCH LIBRARY





**PROJECT TYPE:** Capital Projects **FUNDING STATUS:** Fully Funded **PROJECT STATUS:** Permitting

LOCATION: Mid County
PLANNING AREA: Live Oak

**ESTIMATED COMPLETION DATE: 2021** 

#### **DESCRIPTION & BACKGROUND:**

This project consists of minor upgrades to an existing 13,500-square-foot library. Improvements to include upgrades to children's and teen areas and furnishings, site signage to improve visibility, miscellaneous interior and exterior repairs, new self-check stations and HVAC repairs.

#### **IMPACT TO OPERATIONS:**

Repairs to HVAC should improve operations. The branch is operated by Santa Cruz Public Libraries. Operating costs and the majority of maintenance costs will be provided by the Santa Cruz Public Libraries who operate this branch. Planning for a long term maintenance cost share plan is still in development.

ESTIMATED PROJECT COSTS													
Initial Estimate	\$	500,000											
Preliminary	\$	12,565											
Design	\$	72,735											
Acquisition	\$	-											
Construction	\$	414,700											
Other	\$	-											
Total Estimated Cost	\$	500,000											

FUNDING SOURCES												
Measure S for Libraries	\$	500,000										
	\$	-										
	\$	-										
	\$	-										
	\$	-										
	\$	-										
Total Project Funding	\$	500,000										
Funding Not Yet Identified	\$	-										

	5 YEAR EXPENDITURE PLAN																
Pr	ior Years	201	L8/19 Act	201	19/20 EAs	2020/21		2021/22		2022/23	20	23/24	202	24/25	Futu	re Years	Total
\$	31,561	\$	44,017	\$	30,000	\$ 394,422	\$	-	\$	-	\$	-	\$	-	\$	-	\$ 500,000

CIP NUMBER: C-P-9 SUPERVISORIAL DISTRICT(S): 1

MASTER PROJECT NUMBER: GL 191406 DISTRICT/CSA: N/A

OTHER PROJECT NUMBERS: P19526 STRATEGIC PLAN: 5.B, 5.D

## CAPITAL PROJECTS: LIBRARY PROJECT - LIVE OAK LIBRARY ANNEX





**PROJECT TYPE:** Capital Projects **FUNDING STATUS:** Fully Funded

**PROJECT STATUS:** Design

LOCATION: Mid County
PLANNING AREA: Live Oak

**ESTIMATED COMPLETION DATE: 2022** 

#### **DESCRIPTION & BACKGROUND:**

The concept of the Live Oak Library Annex is to provide a library annex-learning center with library technology, access to materials, and learning spaces at the Simpkins Family Swim Center and Live Oak Community Center. It is anticipated that this will include construction of a building addition and some renovation of existing building and site facilities.

#### **IMPACT TO OPERATIONS:**

Operational and maintenance impacts to be determined. Operating costs and the majority of maintenance costs will be provided by the Santa Cruz Public Libraries who operate this branch. Planning for a long term maintenance cost share plan is still in development.

	31.0	
Initial Estimate	\$	4,500,000
Preliminary	\$	24,944
Design	\$	740,363
Acquisition	\$	•
Construction	\$	5,440,600
Other	\$	847,033
Total Estimated Cost	\$	7,052,940

**ESTIMATED PROJECT COSTS** 

FUNDING SOU	RCES	
County Library Funds	\$	302,340
Parks - Simpkins Center	\$	1,000,000
Measure S for Libraries	\$	5,750,600
	\$	-
	\$	-
	\$	-
Total Project Funding	\$	7,052,940
Funding Not Yet Identified	\$	-

	5 YEAR EXPENDITURE PLAN																
P	Prior Years 2018/19 Act 2019/20 EA			19/20 EAs	2020/21 2021/22 2022/23						2023/24	202	24/25	Fut	ure Years	Total	
\$	95,295	\$	11,814	\$	247,449	\$ 6,060,000	\$	550,000	\$	88,382	\$	-	\$	-	\$	-	\$ 7,052,940

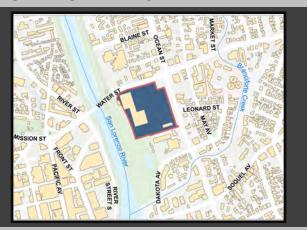
CIP NUMBER: C-P-10 SUPERVISORIAL DISTRICT(S): 3

MASTER PROJECT NUMBER: GL191051 DISTRICT/CSA: N/A

OTHER PROJECT NUMBERS: N/A STRATEGIC PLAN: 6.A, 6.C

## GENERAL SERVICES DEPARTMENT: COUNTY OFFICE BUILDING IMPROVEMENTS





PROJECT TYPE: General Services
FUNDING STATUS: Fully Funded
PROJECT STATUS: Not Yet Started

**LOCATION:** Mid County

**PLANNING AREA:** City of Santa Cruz

**ESTIMATED COMPLETION DATE:** 12/2020

#### **DESCRIPTION & BACKGROUND:**

Building sealing would include removal of old sealants, caulking, mastic and backer rods and installation of new as well as application of building sealant \$803,000 Restroom Pipe Replacement: replacement of all original piping in the men's and women's restrooms \$75,000. The balance of \$153,649 will be used to offset the cost of a replacement generator.

#### **IMPACT TO OPERATIONS:**

The existing sealant, caulking, mastic and backer rod have deteriorated throughout the building causing extensive leaks and damage to walls, carpets and furniture. Funding of this repair will prolong the building interior space and preserve newly remodeled offices. The original piping has deteriorated and necessitated costly emergency repairs. The remaining balance will offset the cost of a generator which will be able to support building activities during power losses including future public safety power shutoffs.

ESTIMATED PROJECT COSTS										
Initial Estimate	\$	1,031,649								
Preliminary	\$	-								
Design	\$	200,000								
Acquisition	\$	-								
Construction	\$	831,649								
Other	\$	-								
Total Estimated Cost	\$	1,031,649								

FUNDING SOURCES											
General Fund	\$	1,031,649									
	\$	-									
	\$	-									
	\$	-									
	\$	-									
	\$	-									
Total Project Funding	\$	1,031,649									
Funding Not Yet Identified	\$	-									

5 YEAR EXPENDITURE PLAN																		
Prior Years 2018/19 Act		2019/20 EAs		2020	/21	2021/22		2022/23		2023/24		2024/25		Future Years		Total		
<b>\$</b> -		\$	85,804	\$	305,000	\$ 640	,845	\$	-	\$	-	\$	-	\$	-	\$	-	\$ 1,031,649

CIP NUMBER: C-P-11 SUPERVISORIAL DISTRICT(S): 1,2,3,4

MASTER PROJECT NUMBER: 16C1-009 DISTRICT/CSA: N/A
OTHER PROJECT NUMBERS: N/A STRATEGIC PLAN: 6.C

# GENERAL SERVICES DEPARTMENT: SOLAR INSTALLATION PROJECT





**PROJECT TYPE:** General Services **FUNDING STATUS:** Fully Funded **PROJECT STATUS:** Complete

**LOCATION:** Mid and South County

**PLANNING AREA:** Various

**ESTIMATED COMPLETION DATE:** Complete

### **DESCRIPTION & BACKGROUND:**

Since June 2015 the General Services Department has served as the lead agency in the Monterey Bay Region Solar Collaborative Procurement Initiative and the Sustainable Energy and Economic Development fund program to establish solar power at County facilities. Installation sites include the Main County Building, 1080 and 1040 Emeline, Simpkins Swim Center, Brommer Yard, Animal Services, Center for Public Safety and Men's Detention.

# **IMPACT TO OPERATIONS:**

This project which includes rooftop, parking lot and ground mount arrays is anticipated to offset the County facility utility use by nearly half, producing nearly 3.5 million kilowatts of energy and saving 637 tons of carbon emissions annually. Net savings to the County of the expected 25-year useful life of the equipment is \$17.5 million.

ESTIMATED PROJECT COSTS										
Initial Estimate	\$	7,642,312								
Preliminary	\$	1								
Design	\$	-								
Acquisition	\$	1								
Construction	\$	7,599,815								
Other	\$	142,497								
Total Estimated Cost	Ś	7,742,312								

FUNDING SOURCES										
Clean Renewable Energy Bonds	\$	7,742,312								
	\$	-								
	\$	-								
	\$	-								
	\$	-								
	\$	-								
Total Project Funding	\$	7,742,312								
Funding Not Yet Identified	\$	-								

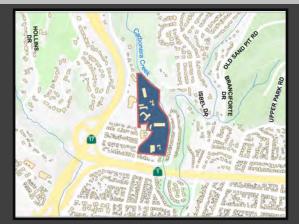
	5 YEAR EXPENDITURE PLAN												
Prior Years 2018/19 Act		2019/20 EAs	2020/21	2021/22	2022/23	2023/24	2024/25	<b>Future Years</b>	Total				
\$ 7,536,676	\$ 170,326	\$ -	\$ 35,310	\$ -	\$ -	\$ -	\$ -	\$ -	\$7,742,312				

CIP NUMBER: C-P-12 SUPERVISORIAL DISTRICT(S): 1

MASTER PROJECT NUMBER: 191015 DISTRICT/CSA: N/A
OTHER PROJECT NUMBERS: N/A STRATEGIC PLAN: 6.C

# HEALTH SERVICES AGENCY: 1060/1070 EMELINE VARIOUS - EMELINE CAMPUS





**PROJECT TYPE:** Health Services Agency

**FUNDING STATUS:** Fully Funded **PROJECT STATUS:** Complete

**LOCATION:** Mid County

PLANNING AREA: City of Santa Cruz

**ESTIMATED COMPLETION DATE:** Complete

### **DESCRIPTION & BACKGROUND:**

This budget unit consists of two projects. The first project is the HSA Water Lab Relocation Project under which HSA relocated its Environmental Health Water Lab from 1080 Emeline to 1060 Emeline in order to provide space for more clinic exam rooms. The second project, the 1070 Siding and Windows Replacement Project, was added during fiscal year 2017/18 and is necessary due to significant deterioration of the current siding and failure of window components.

# **IMPACT TO OPERATIONS:**

Operations conducted in both 1060 Emeline and 1070 Emeline are completed. The Water Lab Relocation Project was completed on November 19, 2018. The 1070 Emeline Siding and Windows Project was completed on January 18, 2019.

ESTIMATED PROJECT COSTS										
Initial Estimate	\$	250,000								
Preliminary	\$	15,000								
Design	\$	35,000								
Acquisition	\$	1								
Construction	\$	496,411								
Other	\$	-								
Total Estimated Cost	\$	546,411								

FUNDING SOURCES									
Inter-Govt. Transfer Funds	\$	546,411							
	\$	-							
	\$	-							
	\$	-							
	\$	-							
	\$	-							
Total Project Funding	\$	546,411							
Funding Not Yet Identified	\$	-							

	5 YEAR EXPENDITURE PLAN											
Prior Years   2018/19 Act   2019/20 EAs   2020/21   2021/22   2022/23   2023/24   2024/25   Future Years   Total								Total				
\$ 538,689	\$ 7,722	\$ -	\$ -	\$ -	\$ -	\$ -	\$ -	\$ -	\$ 546,411			

CIP NUMBER: C-P-13 SUPERVISORIAL DISTRICT(S): 1, 4

MASTER PROJECT NUMBER: 191076 DISTRICT/CSA: N/A
OTHER PROJECT NUMBERS: N/A STRATEGIC PLAN: 6.C

# HEALTH SERVICES AGENCY: 1060 EMELINE AND 1430 FREEDOM BLVD, STE B WINDOW REPLACEMENT PROJECT



GRANAW INLESS CROSS CROS

**PROJECT TYPE:** Health Services Agency **FUNDING STATUS:** Fully Funded

**PROJECT STATUS:** Design

**LOCATION:** Mid and South County

**PLANNING AREA:** Various

**ESTIMATED COMPLETION DATE:** 06/2021

# **DESCRIPTION & BACKGROUND:**

This is a Windows Replacement Project for 1060 Emeline Avenue and 1430 Freedom Boulevard, Suite B.

# **IMPACT TO OPERATIONS:**

Reduction of maintenance and operational costs and increase employee comfort. Studies have found that replacing single pane windows with double pane can save between 21% to 31% off of heating and cooling costs.

ESTIMATED PROJECT COSTS										
Initial Estimate	\$	250,000								
Preliminary	\$	-								
Design	\$	-								
Acquisition	\$	-								
Construction	\$	250,000								
Other	\$	-								
<b>Total Estimated Cost</b>	\$	250,000								

FUNDING SOURCES									
Inter-Govt. Transfer Funds	\$	250,000							
	\$	-							
	\$	-							
	\$	-							
	\$	-							
	\$	-							
Total Project Funding	\$	250,000							
Funding Not Yet Identified	\$	-							

	5 YEAR EXPENDITURE PLAN																
Prior Years 2018/19 Act 2019/20 EAs 2020/21 2021/22 2022/23 2023/24 2024/25 Future Years Total							Total										
\$ -		\$ -		\$ 250,000	\$ -	\$	-	\$	-	\$	-	\$	-	\$	-	\$	250,000

CIP NUMBER: C-P-14 SUPERVISORIAL DISTRICT(S): 1

MASTER PROJECT NUMBER: 191020 DISTRICT/CSA: N/A

OTHER PROJECT NUMBERS: N/A STRATEGIC PLAN: 1.A, 6.C

# HEALTH SERVICES AGENCY: 1080 EMELINE REMODEL - EMELINE CAMPUS





**PROJECT TYPE:** Health Services Agency

**FUNDING STATUS:** Fully funded **PROJECT STATUS:** Construction

**LOCATION:** Mid County

PLANNING AREA: City of Santa Cruz
ESTIMATED COMPLETION DATE: 01/2021

### **DESCRIPTION & BACKGROUND:**

This project consists of the completed remodel of HSA's Santa Cruz Health Center located on the first floor of 1080 Emeline Avenue to expand operations with the addition of 14 new exam rooms. As part of the renovation, all flooring, walls, lighting, heating and cooling systems, and exam and office room furnishings were replaced. Phase 2 of the project is now in construction for the 1080 Emeline HVAC and Lighting Project which includes replacement of ceilings, lights and HVAC systems in the basement and second floor at 1080 Emeline Avenue; and a secure reception area on the second floor.

# **IMPACT TO OPERATIONS:**

This expansion provided capacity for approximately 5,000 additional patient visits per year for the clinic's primarily Medi-Cal and indigent populations. Phase 2 of the project will reduce future maintenance and operations costs and increase efficiencies and employee comfort and safety.

Initial Estimate	\$	5,250,735
Preliminary	\$	100,000
Design	\$	150,000
Acquisition	\$	-
Construction	\$	11,563,032
Other	\$	500,735
Total Estimated Cost	Ġ	12 212 767

FUNDING SOURCES										
CCAH, HIP, HRSA Grants	\$	2,500,000								
Inter-Govt. Transfer Funds	\$	9,813,767								
	\$	-								
	\$	-								
	\$	-								
	\$	-								
Total Project Funding	\$	12,313,767								
Funding Not Yet Identified	\$	-								

	5 YEAR EXPENDITURE PLAN											
Prior Years   2018/19 Act   2019/20 EAs   2020/21   2021/22   2022/						2023/24	2024/25	<b>Future Years</b>	Total			
\$ 460,221	\$ 3,557,447	\$ 2,780,720	\$ 5,515,379	\$ -	\$ -	\$ -	\$ -	\$ -	\$12,313,767			

CIP NUMBER: C-P-15 SUPERVISORIAL DISTRICT(S): 4

MASTER PROJECT NUMBER: 191075 DISTRICT/CSA: N/A

OTHER PROJECT NUMBERS: N/A STRATEGIC PLAN: 1.A, 6.C

# HEALTH SERVICES AGENCY: 1430 FREEDOM BOULEVARD, SUITE D RECEPTION





**PROJECT TYPE:** Health Services Agency

FUNDING STATUS: Fully Funded

**PROJECT STATUS:** Design

**LOCATION:** South County

**PLANNING AREA:** Freedom Campus

**ESTIMATED COMPLETION DATE:** 06/2021

# **DESCRIPTION & BACKGROUND:**

Remodel of reception and lobby area: including new reception furniture, bathroom renovation, new flooring and painting.

# **IMPACT TO OPERATIONS:**

Project would improve marketing efforts to retain and attract new patients in an increasingly competitive environment by improving main entrance space of clinic, improving patient flow, and upgrading patient bathrooms. This would also reduce annual maintenance of current bathrooms for GSD.

ESTIMATED PROJECT COSTS											
Initial Estimate	\$	500,000									
Preliminary	\$	-									
Design	\$	-									
Acquisition	\$	-									
Construction	\$	500,000									
Other	\$	-									
Total Estimated Cost	\$	500,000									

FUNDING SOURCES												
Inter-Govt. Transfer Funds	\$	500,000										
	\$	-										
	\$	-										
	\$	-										
	\$	-										
	\$	-										
Total Project Funding	\$	500,000										
Funding Not Yet Identified	\$	-										

	5 YEAR EXPENDITURE PLAN																	
Prior Years 2018/19 Act 2019/20 EAs 2020/21							20	2021/22 2022/23 2023/24 2024/25 Future Year					re Years	Total				
\$	-	\$	-	\$	500,000	\$	-	\$	-	\$	-	\$	-	\$	-	\$	-	\$ 500,000

CIP NUMBER: C-P-16 SUPERVISORIAL DISTRICT(S): 4

MASTER PROJECT NUMBER: 191075 DISTRICT/CSA: N/A

OTHER PROJECT NUMBERS: N/A STRATEGIC PLAN: 1.D, 6.C

# HEALTH SERVICES AGENCY: BEHAVIORAL HEALTH OFFICE BUILDING - FREEDOM CAMPUS WATSONVILLE





**PROJECT TYPE:** Health Services Agency

**FUNDING STATUS:** Fully Funded **PROJECT STATUS:** Complete

**LOCATION:** South County

**PLANNING AREA: Freedom Campus** 

**ESTIMATED COMPLETION DATE:** Complete

### **DESCRIPTION & BACKGROUND:**

This project involved construction of an approximately 13,500-square-foot Behavioral Health Office Building providing office space for 50 staff for provision of behavioral health services. Services were transitioned from 1430 Freedom Boulevard, Suite B, to this new facility.

# **IMPACT TO OPERATIONS:**

HSA expanded access to behavioral health services in the south county area. Project was completed on October 1, 2019. The new facility more than doubles the space to 13,000 square feet and increases the number of offices from 12 to 44. The building has also doubled the amount of psychiatric space.

ESTIMATED PROJECT COSTS											
Initial Estimate	\$	7,000,000									
Preliminary	\$	100,000									
Design	\$	150,000									
Acquisition	\$	-									
Construction	\$	5,000,000									
Other	\$	2,568,903									
Total Estimated Cost	\$	7,818,903									

ESTIMATED PROJECT COSTS

FUNDING SOURCES											
CCAH Grant	\$	2,500,000									
Inter-Govt. Transfer Funds	\$	5,318,903									
	\$	-									
	\$	-									
	\$	-									
	\$	-									
Total Project Funding	\$	7,818,903									
Funding Not Yet Identified	\$	-									

	5 YEAR EXPENDITURE PLAN													
<b>Prior Years</b>	2018/19 Act	2019/20 EAs	2020/21	2021/22	2022/23	2023/24	2024/25	<b>Future Years</b>	Total					
\$ 156,046	\$ 3,744,577	\$ 3,295,356	\$ 622,924	\$ -	\$ -	\$ -	\$ -	\$ -	\$ 7,818,903					

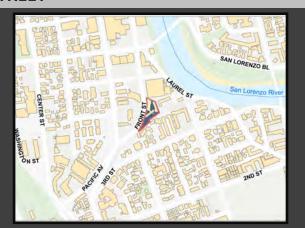
25

CIP NUMBER: C-P-17 SUPERVISORIAL DISTRICT(S): 1

MASTER PROJECT NUMBER: 191079 DISTRICT/CSA: N/A
OTHER PROJECT NUMBERS: N/A STRATEGIC PLAN: 1.D

# HEALTH SERVICES AGENCY: FRONT STREET





**PROJECT TYPE:** Health Services Agency

FUNDING STATUS: Fully Funded

**PROJECT STATUS:** Ready for Requests for Proposals

**LOCATION:** Mid County

**PLANNING AREA:** City of Santa Cruz

**ESTIMATED COMPLETION DATE:** 06/2020

### **DESCRIPTION & BACKGROUND:**

Site improvements to include replacement of stairs, rebuild of deck, exterior siding and remodel of bathrooms. The plans and specifications have been created, and the project will soon go out for Requests for Proposals.

# **IMPACT TO OPERATIONS:**

Project would reduce the liability risk to the County by improving walkways, stairwells, and bathrooms. This adult living facility is restricted to community members with special needs that otherwise could expose the county to higher liability risks.

ESTIMATED PROJECT COSTS												
Initial Estimate	\$	250,000										
Preliminary	\$	-										
Design	\$	7,908										
Acquisition	\$	-										
Construction	\$	250,000										
Other	\$	-										
Total Estimated Cost	\$	257,908										

FUNDING SOURCES												
Inter-Govt. Transfer Funds	\$	257,908										
	\$	-										
	\$	-										
	\$	-										
	\$	-										
	\$	-										
Total Project Funding	\$	257,908										
Funding Not Yet Identified	\$	-										

	5 YEAR EXPENDITURE PLAN																		
Prior Years   2018/19 Act   2019/20 EAs   2020/21   2021/22   2022/23   2023/24   2024/25   Future Ye									re Years	Total									
\$		-	\$	-	\$	257,908	\$	-	\$	-	\$	-	\$	-	\$	-	\$	-	\$ 257,908

CIP NUMBER: C-P-18 SUPERVISORIAL DISTRICT(S): 1

MASTER PROJECT NUMBER: 191154 DISTRICT/CSA: N/A

OTHER PROJECT NUMBERS: N/A STRATEGIC PLAN: 1.D, 6.C

# HEALTH SERVICES AGENCY: HARBOR VET REMODEL (BEHAVIORAL HEALTH UNIT)





**PROJECT TYPE:** Health Services Agency **FUNDING STATUS:** Fully Funded

**PROJECT STATUS:** Design

LOCATION: Mid County
PLANNING AREA: Live Oak

**ESTIMATED COMPLETION DATE: TBD** 

### **DESCRIPTION & BACKGROUND:**

Health Services Agency (HSA) is conducting planning analyses for demolishing the building previously occupied by Harbor Veterinary Hospital and replacing it with a two-story building to maximize the space available for services and staffing in conjunction with operations of HSA's adjacent Behavioral Health Center (BHC).

# **IMPACT TO OPERATIONS:**

HSA is exploring several options for locating clinical services to this site, including creating a new crisis program, relocating the Sobering Center, and relocating the Crisis Stabilization Program from the BHC to potentially increase the number of inpatient beds. The costs for inpatient care are rising at a level of approximately \$2 million per year, with increase in HSA's Institutions for Mental Disease (IMD) also approaching those same levels of increases. The 16-bed crisis residential program envisioned for this project would allow HSA to reduce those costs significantly by as much as an estimated 50%.

ESTIMATED PROJECT COSTS												
Initial Estimate	\$	3,000,000										
Preliminary	\$	100,000										
Design	\$	150,000										
Acquisition	\$	-										
Construction	\$	8,750,000										
Other	\$	124,768										
Total Estimated Cost	\$	9,124,768										

FUNDING SOURCES												
Inter-Govt. Transfer Funds	\$	2,624,768										
	\$	-										
	\$	-										
	\$	-										
	\$	-										
Total Project Funding	\$	2,624,768										
Funding Not Yet Identified	\$	6,500,000										

	5 YEAR EXPENDITURE PLAN														
	Prior Years	2018/19 Act	2019/20 EAs	2020/21	2021/22	2022/23	2023/24	2024/25	<b>Future Years</b>	Total					
9	124,768	\$ -	\$ -	\$ 2,500,000	\$ -	\$ -	\$ -	\$ -	\$ 6,500,000	\$ 9,124,768					

CIP NUMBER: C-P-19 SUPERVISORIAL DISTRICT(S): 1, 4

MASTER PROJECT NUMBER: 191076 DISTRICT/CSA: N/A

OTHER PROJECT NUMBERS: N/A STRATEGIC PLAN: 1.A, 6.C

# HEALTH SERVICES AGENCY: VARIOUS BUILDINGS



PROJECT TYPE: Health Services Agency

**FUNDING STATUS:** Fully Funded **PROJECT STATUS:** Construction

**LOCATION:** Mid and South County

**PLANNING AREA:** Various

**ESTIMATED COMPLETION DATE:** 06/2021

### **DESCRIPTION & BACKGROUND:**

This Budget unit consists of multiple projects within HSA including the completed partial remodel of the Watsonville Health Center (WHC) (\$1,000,000) which created four exam rooms and an additional provider workspace. This budget also includes the remodel of HSA Environmental Health (EH) Division office space at the County Government Center located at 701 Ocean Street (\$350,000) and Security Enhancements to various HSA Building locations (\$489,204).

# **IMPACT TO OPERATIONS:**

Project will provide for improved operational safety, reducing risk exposure. One project will also convert non-billable space into client serving billable space. Another component will create a secondary Health Services Agency emergency operations center in Watsonville, providing access to emergency grant funds to retrofit former staff working areas. Another component will allow for more remote-work force options that will support the elimination of the last 7 years of a \$166k annual lease.

ESTIMATED PROJECT COSTS								
Initial Estimate	\$	1,839,204						
Preliminary	\$	50,000						
Design	\$	140,000						
Acquisition	\$	-						
Construction	\$	1,773,972						
Other	\$	-						
Total Estimated Cost	\$	1,963,972						

FUNDING SOURCES							
Fund Balance	\$	1,963,972					
	\$	-					
	\$	-					
	\$	-					
	\$	-					
	\$	-					
Total Project Funding	\$	1,963,972					
Funding Not Yet Identified	\$	-					

5 YEAR EXPENDITURE PLAN									
Prior Years   2018/19 Act   2019/20 EAs   2020/21   2021/22   2022/23   2023/24					2024/25	<b>Future Years</b>	Total		
\$ 63,781	\$ 1,331,981	\$ 568,210	\$ -	\$ -	\$ -	\$ -	\$ -	\$ -	\$1,963,972

28

CIP NUMBER: C-P-21 SUPERVISORIAL DISTRICT(S): 5

MASTER PROJECT NUMBER: GL 191101 DISTRICT/CSA: N/A

OTHER PROJECT NUMBERS: JJ3002 STRATEGIC PLAN: 1.A, 1.C, 6.C

# PUBLIC SAFETY AND JUSTICE - PROBATION: JUVENILE HALL MULTI-USE RECREATION BUILDING





**PROJECT TYPE:** Public Safety and Justice

FUNDING STATUS: Fully Funded

**PROJECT STATUS:** Final Design & Construction Bid

**LOCATION:** North County

PLANNING AREA: San Lorenzo Valley
ESTIMATED COMPLETION DATE: 2021

### **DESCRIPTION & BACKGROUND:**

Construction of an addition to the Juvenile Hall facility of a multi-use recreation and programs building to provide a required all-weather exercise facility to improve youths' large motor skill physical activities. The building will include a gymnasium with indoor basketball and volleyball courts, program training rooms, and a storage and mechanical room. Project also provides fire protection and security system improvements with onsite habitat restoration.

# **IMPACT TO OPERATIONS:**

Minimal increases of ongoing building operational and maintenance costs are anticipated, estimated at roughly \$25,000 per year, as new building is designed with efficient systems.

LSTIMATED FROJECT COSTS							
Initial Estimate	\$	1,927,400					
Preliminary	\$	25,000					
Design	\$	225,812					
Acquisition	\$	-					
Construction	\$	2,690,000					
Other	\$	625,000					
Total Estimated Cost	\$	3,565,812					

FUNDING SOURCES							
State BSCC SB81 Grant-Round 1	\$	1,355,608					
CFA CERTS Bond 2015B	\$	1,500,000					
CFA CERTS Bond 2016	\$	175,000					
General Fund - Type 40	\$	535,204					
	\$	-					
	\$	-					
Total Project Funding	\$	3,565,812					
Funding Not Yet Identified	\$	-					

5 YEAR EXPENDITURE PLAN									
Prior Years 2018/19 Act 2019/20 EAs 2020/21 2021/22 2022/23 2023/24 2024/25 Future Years						Total			
\$ 357,213	\$ 23,665	\$ 56,190	\$ 704,128	\$ 1,408,480	\$ 992,136	\$ 12,000	\$ 12,000	\$ -	\$3,565,812

CIP NUMBER: C-P-20 SUPERVISORIAL DISTRICT(S): 5

MASTER PROJECT NUMBER: 191102 DISTRICT/CSA: N/A

OTHER PROJECT NUMBERS: JJ3003 STRATEGIC PLAN: 1.C, 6.C

# PUBLIC SAFETY AND JUSTICE - PROBATION: JUVENILE HALL RENOVATION AND UPGRADES (SEED TO TABLE)





**PROJECT TYPE:** Public Safety and Justice

**FUNDING STATUS:** Fully Funded **PROJECT STATUS:** Final Design

**LOCATION:** North County

PLANNING AREA: San Lorenzo Valley
ESTIMATED COMPLETION DATE: 2021

### **DESCRIPTION & BACKGROUND:**

Major renovation and upgrades to the existing Juvenile Hall facility, built in 1968, to improve rehabilitation and educational programming for the youth. Project includes major kitchen and dining area remodel with new garden and greenhouse for "seed to table" programs; control center, day room and accessibility improvements; and electrical, mechanical and security system upgrades. Site work includes parking, landscape, storm drain and security fence improvements.

# **IMPACT TO OPERATIONS:**

Renovation of the building systems should result in a reduction of ongoing operational and maintenance costs anticipated at roughly \$30,000 per year with increased efficiencies, improved safety, and a reduction in emergency repairs.

-	 
Initial Estimate	\$ 12,959,000
Preliminary	\$ 15,000
Design	\$ 860,000
Acquisition	\$ -
Construction	\$ 9,879,000
Other	\$ 2,205,000
Total Estimated Cost	\$ 12,959,000

FUNDING SOURCES							
State BSCC SB81 Grant-Round 2	\$	9,503,000					
CFA CERTS Bond 2015B	\$	684,757					
General Fund - Type 40	\$	2,771,243					
	\$	-					
	\$	-					
	\$	-					
Total Project Funding	\$	12,959,000					
Funding Not Yet Identified	\$	-					

5 YEAR EXPENDITURE PLAN													
Prior Years   2018/19 Act   2019/20 EAs   2020/21   2021/22   2022/23   2023/24   2024/25   Future Years						Total							
\$ 2,538,240	\$ -	\$ 137,760	\$ 5,307,000	\$ 4,940,000	\$	12,000	\$	12,000	\$	12,000	\$	-	\$ 12,959,000

CIP NUMBER: C-P-23 SUPERVISORIAL DISTRICT(S): 2

MASTER PROJECT NUMBER: GL191300 DISTRICT/CSA: N/A

OTHER PROJECT NUMBERS: P63053 STRATEGIC PLAN: 1.C, 6.C

# PUBLIC SAFETY AND JUSTICE - SHERIFF: ROUNTREE REHABILITATION AND RE-ENTRY PROJECT





**PROJECT TYPE:** Public Safety and Justice

**FUNDING STATUS:** Fully Funded **PROJECT STATUS:** Completed

LOCATION: South County

**PLANNING AREA:** San Andreas

**ESTIMATED COMPLETION DATE:** Completed

### **DESCRIPTION & BACKGROUND:**

The project includes the renovation of the existing minimum security building including classroom and training space and the addition of a new 64-bed housing unit. Also included is a new visitation building, and administration addition to the medium security building, new inmate outdoor recreation and garden areas. The unit is operational and is designed as an innovative program to expand housing options and serve as the last step in the incarceration process.

# **IMPACT TO OPERATIONS:**

The project includes approximately 32,000 square feet of renovated and new building construction. Although costs for long-term capital maintenance will be required for the facility, the new energy efficient building systems will support a reduction in annual facility operating costs.

ESTIMATED PROJECT COSTS								
Initial Estimate	\$	28,428,000						
Preliminary	\$	-						
Design	\$	2,603,191						
Acquisition	\$	-						
Construction	\$	22,144,194						
Other	\$	3,793,000						
Total Estimated Cost	\$	28,540,385						

FUNDING SOURCES							
SB-1022 Lease Revenue Bond	\$	24,635,000					
General Fund	\$	3,793,000					
Contributions/Other Funding	\$	112,385					
	\$	-					
	\$	-					
	\$	-					
Total Project Funding	\$	28,540,385					
Funding Not Yet Identified	\$	-					

5 YEAR EXPENDITURE PLAN									
Prior Years   2018/19 Act   2019/20 EAs   2020/21   2021/22   2022/23   2023/24   2024/25   Future Years   To						Total			
\$ 28,038,121	\$ 502,264	\$ -	\$ -	\$ -	\$ -	\$ -	\$ -	\$ -	\$ 28,540,385

# COUNTY OF SANTA CRUZ 2020/21 CAPITAL IMPROVEMENT PROGRAM COUNTY FACILITIES FINANCING SUMMARY

	0						
			REQUESTED			_	
AVAILABLE 2019/20 2019/20	2019/20	FISCAL YEAR	2020/21	2021/22	2022/23	2023/24	2024/25
FUND CIP ESTIMATED	ESTIMATED	FUND BALANCE	\$1,626,003	\$0	\$0	\$0	\$0
BALANCE ESTIMATED ACTUAL	ACTUAL	REVENUES	\$7,567,941	\$0 \$0	\$0 \$0	\$0 \$0	\$0 \$0
06/30/19 REVENUE REVENUE	EXPEND	EXPENDITURES	\$9,193,944	\$0 \$0	\$0 \$0	\$0 \$0	\$0 \$0
\$9,306,815 \$36,935,217 \$35,478,222	\$43,159,034	CARRY OVER	\$9,193,944	\$0 \$0	\$0 \$0	\$0 \$0	\$0 \$0
	ψ+0,100,00+	OTHER OF LIKE	ΨΟ	ΨΟ	ΨΟ	ΨΟ	ΨΟ
DESCRIPTION County Facilities Master Planning	<b>\$900,000</b>		200.000				
County Facilities Master Planning 1020 Emeline	\$800,000 454,835		300,008 \$0				
1040 Emeline	16,139		\$0 \$0				
1060/70 Emeline	203,589		\$0 \$0				
1080 Emeline	5,515,378		\$0				
1400 Emeline	34.387		\$0				
Animal Services 7th Avenue	1,371,477		\$0				
640 Capitola Road	79,975		\$0				
Blaine Street	22,663		\$0				
County Office Buildings	1,031,649		\$0				
1442 Freedom Health Services Agency	266,477		\$0				
Freedom Behavioral Health Unit (BHU)	1,804,021		\$0				
Health Services Agency Buildings Various	834,470		\$0				
Ag Extension 1432 Freedom	26,300		\$0				
Disability Access - Various Locations	1,089		\$0				
Juvenile Hall	10,025		\$0				
Juvenile Hall Gym Renovation Juvenile Hall R2 Renovation	3,349,161		\$0				
Main Jail 259 Water Street	10,187,757 32,455		\$0 \$0				
Chanticleer Park	1,882,122		\$0 \$0				
Felton Library Discovery Park	1,467,830		\$0 \$0				
Farm Park	1,407,000		\$235,000				
Simpkins Center 17th Ave	_		\$75,000				
Watsonville Veterans Building	26,897		\$0				
Santa Cruz Veterans Building	-		\$95,843				
Parks - Parks & Rec Other	219,466		\$924,040				
BHU 2202/80 Soquel Avenue	-		\$2,500,000				
5200 Soquel - Emerg. Oper. Center (EOC)	51,415		\$0				
Center for Public Safety	23,020		\$0				
Parks & Rec 2015B CERTS Projects	105,800		\$445,101				
Energy Efficiency Project	1,031,356		\$0				
Solar Energy Project	35,310		\$0				
Sheriff Rountree Facility Library Projects	30,239		\$0				
Aptos Library - Measure S	3,632,698 828,249		\$1,177,827 \$1,445,739				
Boulder Creek Library - Measure S	352,296		\$1,445,739				
Felton Library - Measure S	5,288,449		\$0 \$0				
La Selva Library - Measure S	1,444,126		\$0 \$0				
Live Oak Library - Measure S	515,086		\$0				
Live Oak Annex- Measure S	(56)		\$0				
Heart of Soquel	176,870		\$305,600				
Parks - Various Park Projects	-		\$1,689,786				
Seismic Upgrades	6,014		\$0				
	\$43,159,034		\$9,193,944	\$0			

# 2020/21 Capital Improvement Program County of Santa Cruz

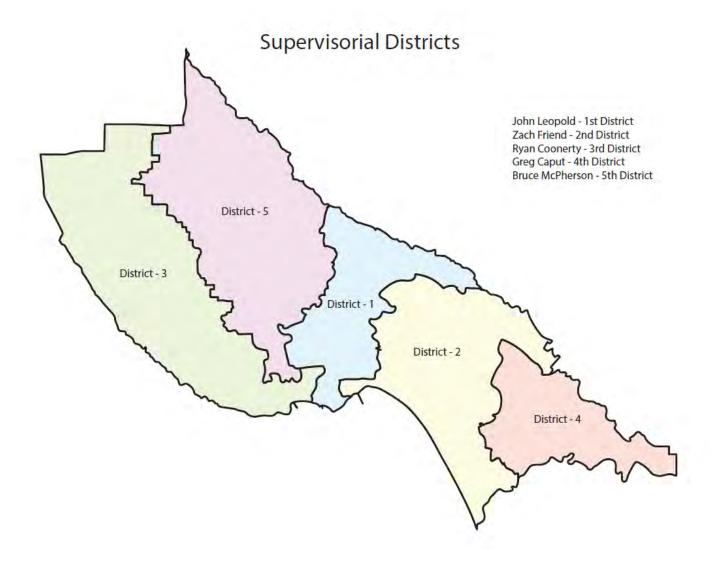
Public Works Programmed Projects





33 Page 7

# **PUBLIC WORKS PROJECTS IN MULTIPLE DISTRICTS**



34 Page 78

CIP NUMBER: PM-P-1 SUPERVISORIAL DISTRICT(S): 1, 2, 3, 5

MASTER PROJECT NUMBER: P13401 DISTRICT/CSA: N/A
OTHER PROJECT NUMBERS: N/A STRATEGIC PLAN: 3.C, 6.C

# 2018 MEASURE D RESURFACING PROJECT



**PROJECT TYPE:** Pavement Management

**FUNDING STATUS:** Fully Funded **PROJECT STATUS:** Completed

**LOCATION:** Countywide

**PLANNING AREA:** Countywide

**ESTIMATED COMPLETION DATE:** Completed

#### **DESCRIPTION & BACKGROUND:**

This project involves pavement preservation of approximately 6.51 miles of County roadways, including 22 different roads. The primary application used will be a rubberized cape seal to the entire roadway surface, then restriping of the work area. Striping enhancements for bicycle facilities were considered and incorporated during the design phase of the project. Any funding that is not used on a Measure D project year will be applied to a future project.

# **IMPACT TO OPERATIONS:**

Pavement preservation projects extend the life of the existing roadway by a minimum of 5 years and address current maintenance needs such as pothole repair, surface protection, and restriping. This project will reduce maintenance needs on project roadways for the life of the resurfacing treatment. This project will seal roadway surfaces. When regular preventative maintenance such as surface sealing is not performed the roadway will continue to degrade until more costly measures are required, ultimately requiring the roadway to be reconstructed at 3 to 4 times the cost of a surface seal.

ESTIMATED PROJECT COSTS						
Initial Estimate	\$	2,400,500				
Preliminary	\$	-				
Design	\$	20,000				
Acquisition	\$	-				
Construction	\$	2,197,269				
Other	\$	-				
Total Estimated Cost	Ś	2.217.269				

FUNDING SOURCES					
Measure D	\$	2,776,680			
Total Project Funding	\$	2,776,680			
Funding Not Yet Identified	\$	-			

I		5 YEAR EXPENDITURE PLAN									
	Prior	r Years	2018/19 Act	2019/20 EAs	2020/21	2021/22	2022/23	2023/24	2024/25	<b>Future Years</b>	Total
	\$	8,912	\$ 2,147,233	\$ 61,124	\$ -	\$ -	\$ -	\$ -	\$ -	\$ -	\$ 2,217,269

CIP NUMBER: PM-P-1 SUPERVISORIAL DISTRICT(S): 1, 2, 3, 5

MASTER PROJECT NUMBER: P13401 DISTRICT/CSA: N/A
OTHER PROJECT NUMBERS: N/A STRATEGIC PLAN:

# 2018 MEASURE D RESURFACING PROJECT LIST

Road Name	Beginning Location	Ending Location	District	Treatment	Length
Miller Cut-Off	Miller Hill Rd.	Soquel San Jose Rd.	1	Pulverize & Rubber Cape	0.76
Miller Hill Rd.	Soquel San Jose Rd.	Skyland Rd.	1	Pulverize & Rubber Cape	1.00
Playa Blvd.	San Andreas Rd.	Vista Dr.	2	Rubber Cape with 10% Digout	0.46
Palma Ave.	Playa Blvd.	Playa Blvd.	2	Rubber Cape with 5% Digout	0.17
Arbolado Dr.	Playa Blvd.	120' W/O Playa Blvd.	2	Rubber Cape Only	0.02
Arbolado Dr.	120' W/O Playa Blvd.	ECM	2	Pulverize & Rubber Cape	0.03
Arbolado Dr.	Estrella Ave.	Breve Ave.	2	Pulverize & Rubber Cape	0.09
Breve Ave.	Arbolado Dr.	Playa Blvd.	2	Pulverize & Rubber Cape	0.06
Estrella Ave.	San Andreas Rd.	Playa Blvd.	2	Rubber Cape w/ 25% Digout	0.21
Estrella Ave.	Playa Blvd.	Arbolado Dr.	2	Rubber Cape w/10% Digout	0.07
Vista Dr.	Playa Blvd.	Playa Blvd.	2	Rubber Cape w/10% Digout	0.48
Loma Ave.	Altivo Dr.	San Andreas Rd.	2	Rubber Cape w/5% Digout	0.23
Elena Rd.	Altivo Dr.	E End	2	Rubber Cape w/10% Digout	0.13
Martin Rd.	Pine Flat Rd	Alta Vista	3	Rubber Cape w/15% Digout	1.10
Harmon St.	Pine St.	Oak	5	Rubber Cape w/5% Digout	0.05
Harmon St.	100' W/O Laurel St.	ECM	5	Rubber Cape w/15% Digout	0.07
Lomond St.	Laurel St. (East Edge)	Hwy 9	5	Rubber Cape w/10% Digout	0.14
Oak St.	Lorenzo St.	Harmon St.	5	Rubber Cape w/10% Digout	0.29
Pine St.	Lorenzo St.	Harmon St.	5	Rubber Cape w/10% Digout	0.28
Laurel St.	Hwy 236	Harmon St.	5	Rubber Cape w/15% Digout	0.23
Forest St.	Hwy 9	Pine St.	5	Pulverize & 3" AC Rebuild	0.03
Forest St.	East Lomond St.	Hwy 9	5	Pulverize & 3" AC Rebuild	0.06
East Lomond St.	Hwy 9	200' E/O Hwy 9	5	Pulverize & 3" AC Rebuild	0.04
East Lomond St.	200' E/O Hwy 9	Irwin Way	5	Rubber Cape w/5% Digout	0.16
Middleton	Hwy 9	Junction Ave.	5	Rubber Cape w/5% Digout	0.13
Junction	Middleton Ave.	Lomond St.	5	Rubber Cape w/15% Digout	0.09
Railroad Ave.	Lomond St.	Middleton Ave.	5	Rubber Cape w/15% Digout	0.13

Total: 6.51

36 Page 80

CIP NUMBER: R-P-2 SUPERVISORIAL DISTRICT(S): 1, 2, 3, 5

MASTER PROJECT NUMBER: P13402 DISTRICT/CSA: N/A
OTHER PROJECT NUMBERS: N/A STRATEGIC PLAN: 3.C, 6.C

# 2019 MEASURE D RESURFACING PROJECT





**PROJECT TYPE:** Pavement Management

**FUNDING STATUS:** Fully Funded **PROJECT STATUS:** Completed

**LOCATION:** Countywide

**PLANNING AREA:** Countywide

**ESTIMATED COMPLETION DATE:** Completed

### **DESCRIPTION & BACKGROUND:**

This project involves pavement preservation of County roadways, to be selected from the approved Measure D 5-year plan. The project will involve resurfacing selected roadways, then restriping of the work area. Striping enhancements for bicycle facilities will be considered and incorporated during the design phase of the project. The 2019 funding share for District 4 was reserved for use in the 2020 Measure D Project.

# **IMPACT TO OPERATIONS:**

Pavement preservation projects extend the life of the existing roadway by a minimum of 5 years and address current maintenance needs such as pothole repair, surface protection, and restriping. This project will reduce maintenance needs on project roadways for the life of the resurfacing treatment. This project will seal roadway surfaces. When regular preventative maintenance such as surface sealing is not performed the roadway will continue to degrade until more costly measures are required, ultimately requiring the roadway to be reconstructed at 3 to 4 times the cost of a surface seal.

ESTIMATED PROJECT COSTS						
Initial Estimate	\$	2,086,707				
Preliminary	\$	-				
Design	\$	172,376				
Acquisition	\$	-				
Construction	\$	1,723,755				
Other	\$	202,133				
Total Estimated Cost	\$	2,098,264				

FUNDING SOURCES						
Measure D	\$	2,700,000				
Total Project Funding	\$	2,700,000				
Funding Not Yet Identified	\$	-				

5 YEAR EXPENDITURE PLAN									
Prior Years	2018/19 Act	2019/20 EAs	2020/21	2021/22	2022/23	2023/24	2024/25	<b>Future Years</b>	Total
\$ -	\$ 100,935	\$ 1,997,329	\$ -	\$ -	\$ -	\$ -	\$ -	\$ -	\$ 2,098,264

CIP NUMBER: R-P-2 SUPERVISORIAL DISTRICT(S): 1, 2, 3, 5

MASTER PROJECT NUMBER: P13402 DISTRICT/CSA: N/A
OTHER PROJECT NUMBERS: N/A STRATEGIC PLAN:

# 2019 MEASURE D RESURFACING PROJECT LIST

Road Name	Beginning Location	Ending Location	District	Treatment	Length
Maciel Ave.	Mattison Ln.	Capitola Rd.	1	Rubber Cape	0.32
Reinelt Ave.	Woolpert Way.	Byer Rd.	1	Rubber Cape w/Digouts	0.16
Thomas Ave.	Chanticleer Ave.	Reinelt Ave.	1	Rubber Cape w/Base Treatment	0.05
Rodriguez St.	17th Ave.	Chanticleer Ave.	1	Rubber Cape w/Base Treatment	0.13
Del Mar Ct.	17th Ave.	End	1	Rubber Cape	0.02
Catalina Dr.	Axford Rd.	N. End	1	Rubber Cape w/Base Treatment	0.12
Malibu Dr.	Lotman Dr.	Catalina Dr.	1	Rubber Cape w/Digouts	0.11
Axford Rd.	W. End	Lotman Dr.	1	Rubber Cape w/Digouts	0.14
Newport Ave.	Malibu Dr.	W. End	1	Rubber Cape	0.08
Thompson Ave.	78' S/Capitola Rd.	Brommer St.	1	Rubber Cape w/Base Treatment	0.20
Thompson Ave.	Brommer St.	S. End	1	Rubber Cape w/Base Treatment	0.18
Bulb Ave.	Garden St.	Brommer St.	1	Rubber Cape w/Base Treatment	0.04
Bulb Ave.	Brommer St.	1030' N/Brommer St.	1	Rubber Cape w/Base Treatment	0.20
Dee St.	Thompson Ave.	W. End	1	Rubber Cape w/Base Treatment	0.05
Rey Ct.	Bulb Ave.	E. End	1	Rubber Cape	0.03
Miller Hill Rd.	Soquel San Jose Rd.	Skyland Rd.	1	Spot Repairs	0.00
Miller Cutoff	Miller Hill Rd.	Soquel San Jose Rd.	1	Spot Repairs	0.00
Beach Dr.	Aptos Beach Dr.	S. End	2	Rubber Cape w/Base Treatment	0.75
Spreckles Dr.	Treasure Island Ave.	Aptos Beach Dr.	2	Rubber Cape w/Base Treatment	0.16
Bennett Rd.	Aptos Beach Dr.	Moose Head Dr.	2	Rubber Cape w/Digouts	0.09
Bennett Rd.	Venetian Rd.	Aptos Beach Dr.	2	Pulverize & 3" AC Rebuild	0.07
Hainline Rd	Moose Head Dr.	Venetian Rd.	2	Rubber Cape w/Digouts	0.14
Stephen Rd.	Moose Head Dr.	Aptos Beach Dr.	2	Rubber Cape w/Digouts	0.08
Stephen Rd.	Aptos Beach Dr.	Venetian Rd.	2	Rubber Cape	0.10
Venetian Rd.	Stephen Rd.	Aptos Beach Dr.	2	Pulverize & 3" AC Rebuild	0.15
Martin Rd.	Alta Vista Rd.	Ice Cream Grade	3	Rubber Cape w/Digouts	0.60
Brookside Ave.	Love Creek Rd.	Glen Arbor Rd.	5	Rubber Cape w/Digouts	0.47
Live Oak Ave.	Glen Arbor Rd.	Brookside Ave.	5	Rubber Cape w/Digouts	0.16
Pine St.	Live Oak Ave.	Manzanita Ave.	5	Rubber Cape w/Digouts	0.08
Whittier Ave.	Brookside Ave.	Manzanita Ave.	5	Rubber Cape w/Digouts	0.07
Love Creek Rd.	Hwy 9	Brookside Ave.	5	Rubber Cape w/Digouts	0.47
Central Ave.	Fillmore St.	Love Creek Rd.	5	Rubber Cape	0.17
Sunnyside Ave.	Love Creek Rd.	Fairview Ave.	5	Rubber Cape w/Digouts	0.23
Main St.	Sunnyside Ave.	Hwy 9	5	Rubber Cape w/Digouts	0.15

38 Page 82

CIP NUMBER: R-P-3 SUPERVISORIAL DISTRICT(S): All

MASTER PROJECT NUMBER: P13408

DISTRICT/CSA: N/A

OTHER PROJECT NUMBERS: N/A STRATEGIC PLAN: 3.C, 6.C

# 2020 MEASURE D RESURFACING PROJECT





**PROJECT TYPE:** Pavement Management

FUNDING STATUS: Fully Funded

**PROJECT STATUS:** Planning

**LOCATION:** Countywide

**PLANNING AREA:** Countywide

**ESTIMATED COMPLETION DATE:** 12/2020

### **DESCRIPTION & BACKGROUND:**

This project involves pavement preservation of County roadways, to be selected from the approved Measure D 5-year plan. The project will involve resurfacing selected roadways, then restriping of the work area. Striping enhancements for bicycle facilities will be considered and incorporated during the design phase of the project.

# **IMPACT TO OPERATIONS:**

Pavement preservation projects extend the life of the existing roadway by a minimum of 5 years and address current maintenance needs such as pothole repair, surface protection, and restriping. This project will reduce maintenance needs on project roadways for the life of the resurfacing treatment. This project will seal roadway surfaces. When regular preventative maintenance such as surface sealing is not performed the roadway will continue to degrade until more costly measures are required, ultimately requiring the roadway to be reconstructed at 3 to 4 times the cost of a surface seal.

ESTIMATED PROJECT COSTS							
Initial Estimate	\$	2,700,000					
Preliminary	\$	-					
Design	\$	210,000					
Acquisition	\$	-					
Construction	\$	2,090,000					
Other	\$	400,000					
<b>Total Estimated Cost</b>	\$	2,700,000					

FUNDING SOURCES					
Measure D	\$	2,700,000			
Total Project Funding	\$	2,700,000			
Funding Not Yet Identified	\$	-			

	5 YEAR EXPENDITURE PLAN														
Prior Year	s	2018/19 Act	2019/20 EAs	2	2021/22 2022/23 2023/24 2024/25 Future Years						Total				
\$ -		\$ -	\$ 2,700,000	\$ -	\$	-	\$	-	\$	-	\$	-	\$	-	\$ 2,700,000

CIP NUMBER: R-P-3 SUPERVISORIAL DISTRICT(S): All

MASTER PROJECT NUMBER: P13408 DISTRICT/CSA: N/A
OTHER PROJECT NUMBERS: N/A STRATEGIC PLAN:

# 2020 MEASURE D RESURFACING PROJECT

Road Name	Beginning Location	Ending Location	District	Treatment	Length
Benedict Ave.	Cabrillo Ave.	W. End	1	Rubber Cape	0.02
Benson Ave.	Thurber Ln.	N. End / Tiffani Ct.	1	Rubber Cape w/Digouts	0.39
Bowman Ct.	Benson Ave.	S. End	1	Rubber Cape	0.02
Tiffani Ct.	Benson Ave.	S. End	1	Rubber Cape	0.13
Lillian Way	N. End	S. End	1	Rubber Cape w/Digouts	0.09
Sequoia Dr.	Winkle Ave.	Thurber Ln.	1	Rubber Cape w/Base Treatment	0.21
Twin Hills Dr.	Thurber Ln.	Lillian Way	1	Rubber Cape w/Base Treatment	0.16
Chirco Ave.	S. End	Germaine Ave.	1	Rubber Cape w/Base Treatment	0.19
Germaine Ave.	S. End	Cabrillo Ave.	1	Rubber Cape w/Digouts	0.13
Helen Ave.	Thurber Ln.	Pestana Ave.	1	Rubber Cape w/Digouts	0.11
Helen Ct.	Helen Ave.	S. End	1	Rubber Cape w/Digouts	0.06
Pestana Ave.	Helen Dr.	Germaine Ave.	1	Rubber Cape w/Digouts	0.29
Serrell Ave.	Chirco Ave.	W. End	1	Rubber Cape w/Base Treatment	0.10
Seacliff Dr.	Santa Clara Ave.	Broadway	2	Rubber Cape w/Digouts	0.54
Santa Cruz Ave.	Broadway	Seacliff Dr.	2	Rubber Cape w/Digouts	0.29
San Benito Ave.	Seacliff Dr.	Seacliff Dr.	2	Rubber Cape w/Digouts	0.13
East St.	Santa Cruz Ave.	Center Ave.	2	Rubber Cape w/Digouts	0.06
Valencia Ave.	East St.	Seacliff Dr.	2	Rubber Cape w/Digouts	0.23
Santa Clara Ave.	Seacliff Dr.	Center Ave.	2	Rubber Cape w/Digouts	0.17
El Camino Del Mar	Seacliff Dr.	Center Ave.	2	Rubber Cape w/Digouts	0.21
Lakeview Rd.	State Highway 129	College Rd.	4	Rubber Cape w/Digouts	1.14
Plateau Dr.	Hwy 9	Laurel Dr.	5	Rubber Cape w/Digouts	0.30
Valley Dr.	Laurel Dr.	Plateau Dr.	5	Rubber Cape w/Digouts	0.17
Laurel Dr.	Hwy 9	Hillside Dr.	5	Rubber Cape w/Digouts	0.25
Ada Ave.	Valley Dr.	Plateau Dr.	5	Rubber Cape w/Digouts	0.07
Gushee St. N.	Felton Empire Rd.	Hihn St.	5	Rubber Cape w/Digouts	0.25
Gushee St. S.	Hihn St.	Laurel Dr.	5	Rubber Cape w/Digouts	0.19
Russell Ave.	Hwy 9	Valley Dr.	5	Rubber Cape w/Digouts	0.10
Hihn St.	Hwy 9	ECM Marker	5	Rubber Cape w/Digouts	0.22
Kirby St.	Hwy 9	Gushee St.	5	Rubber Cape w/Digouts	0.04

Total	6.26
iotai	6.26

40 Page 84

CIP NUMBER: R-P-4 SUPERVISORIAL DISTRICT(S): All

MASTER PROJECT NUMBER: P13407 DISTRICT/CSA: N/A

OTHER PROJECT NUMBERS: N/A STRATEGIC PLAN: 3.C, 6.C

# 2021 MEASURE D RESURFACING PROJECT





**PROJECT TYPE:** Pavement Management

FUNDING STATUS: Fully Funded

**PROJECT STATUS:** Planning

**LOCATION:** Countywide

**PLANNING AREA:** Countywide

**ESTIMATED COMPLETION DATE:** 12/2021

### **DESCRIPTION & BACKGROUND:**

This project involves pavement preservation of County roadways, to be selected from the approved Measure D 5-year plan. The project will involve resurfacing selected roadways, then restriping of the work area.

# **IMPACT TO OPERATIONS:**

Pavement preservation projects extend the life of the existing roadway by a minimum of 5 years and address current maintenance needs such as pothole repair, surface protection, and restriping. This project will reduce maintenance needs on project roadways for the life of the resurfacing treatment. This project will seal roadway surfaces. When regular preventative maintenance such as surface sealing is not performed the roadway will continue to degrade until more costly measures are required, ultimately requiring the roadway to be reconstructed at 3 to 4 times the cost of a surface seal.

ESTIMATED PRO	JECT (	COSTS
Initial Estimate	\$	2,700,000
Preliminary	\$	-
Design	\$	210,000
Acquisition	\$	-
Construction	\$	2,090,000
Other	\$	400,000
Total Estimated Cost	\$	2,700,000

FUNDING SOUR	RCES	
Measure D	\$	2,700,000
Total Project Funding	\$	2,700,000
Funding Not Yet Identified	\$	-

	5 YEAR EXPENDITURE PLAN																
Prior Years   2018/19 Act   2019/20 EAs   2020/21   2021/22   2022/23   2023/24   2024/25   Future Years										Total							
\$ - \$		\$	-	\$	,	\$ 2,700,000	\$		\$	-	\$	,	\$	-	\$	-	\$ 2,700,000

CIP NUMBER: R-P-11 SUPERVISORIAL DISTRICT(S): 1, 5

MASTER PROJECT NUMBER: P40657 DISTRICT/CSA: 9D1, 9D2, 9D3

**OTHER PROJECT NUMBERS:** P40639, P40640, P40641, P40156 **STRATEGIC PLAN:** 3.C, 6.C

# 2020 RSTP-STIP RESURFACING PROJECTS





**PROJECT TYPE:** Pavement Management

**FUNDING STATUS:** Fully Funded

**PROJECT STATUS:** Planned for Construction in Summer 2020

**LOCATION:** Countywide **PLANNING AREA:** Various

**ESTIMATED COMPLETION DATE: 12/2020** 

### **DESCRIPTION & BACKGROUND:**

This project involves resurfacing of the following County Roadways: Glen Arbor Rd (Hwy 9 to Hwy 9), Hihn Rd (Glen Arbor Rd to End), East Zayante Rd (Quail Hollow Rd to Eagle Tree Ln), Upper Zayante Rd (Eagle Tree Ln to Hwy 35), West Vine Hill Rd (Hwy 17 to Vine Hill Rd), Vine Hill Rd (West Vine Hill Rd to Branciforte Dr), Mountain View Rd (Branciforte Dr to North Rodeo Gulch Rd), North Rodeo Gulch Rd (Spot Repairs), Laurel Glen Rd (North Rodeo Gulch Rd to Soquel San Jose Rd), Mount Hermon Rd (PM 1.31 to SV City Limit), Lockwood Ln (100' N/O Graham Hill Rd to SV City Limit), Graham Hill Rd (Sims Rd to Lockwood Ln), Pioneer Rd (Amesti Rd to Green Valley Rd), Varni Rd (Corralitos Rd to Amesti Rd), Empire Grade (PM 9.37 to PM 10.67).

# **IMPACT TO OPERATIONS:**

Pavement preservation projects extend the life of the existing roadway by a minimum of 5 years and address current maintenance needs such as pothole repair, surface protection, and restriping. When regular preventative maintenance such as surface sealing is not performed the roadway will continue to degrade until more costly measures are required, ultimately requiring the roadway to be reconstructed at 3 to 4 times the cost of a surface seal. We anticipate final project costs to be less than available budget, this will be reconciled upon completion of the project.

ESTIMATED PR	OJECT (	COSTS											
Initial Estimate \$ 5,013,00													
Preliminary	\$	-											
Design	\$	-											
Acquisition	\$	-											
Construction	\$	5,863,407											
Other	\$	2,392,270											
Total Estimated Cost	\$	8,255,677											

FUNDING SOUR	RCES	
GW VEH IMPACT	\$	995,748
STIP	\$	2,582,000
RSTP	\$	4,305,298
SB1	\$	892,322
	\$	-
Total Project Funding	\$	8,775,368
Funding Not Yet Identified	\$	-

	5 YEAR EXPENDITURE PLAN																
Prior Years   2018/19 Act   2019/20 EAs   202						2020/21		2021/22		2022/23	2023/24 2024/25 Future Years						
\$	-	\$	-	\$	21,600	\$8,405,438	\$	-	\$	-	\$	-	\$	-	\$	-	\$8,427,038

CIP NUMBER: FD-P-1 SUPERVISORIAL DISTRICT(S): All

MASTER PROJECT NUMBER: P29065 DISTRICT/CSA: Flood Control and Water Cons.

OTHER PROJECT NUMBERS: P26461 STRATEGIC PLAN: 1.A, 4.D

# ENHANCED RAINFALL MONITORING EQUIPMENT X-BAND RADAR FACILITY





PROJECT TYPE: Flood Control FUNDING STATUS: Fully Funded

**PROJECT STATUS:** Initial Planning and Design

**LOCATION:** Mid County

**PLANNING AREA:** Countywide

**ESTIMATED COMPLETION DATE:** 04/2023

#### **DESCRIPTION & BACKGROUND:**

This project includes building, deploying, and testing/configuring an X-band radar and making precipitation monitoring and short-term forecast products available to appropriate flood and emergency response agencies throughout Santa Cruz County, the Central Coast, and the Bay Area. Data will also be available to the Bay Area Advanced Quantitative Precipitation Information (AQPI) system, to provide Bay Area regional integration of enhanced rainfall monitoring.

# **IMPACT TO OPERATIONS:**

Santa Cruz County Flood Control and Water Conservation District staff will provide in-kind services to manage the project and to administer the State grant awarded for project implementation. Approximately \$20,000 per fiscal year will be required to provide grant administration.

ESTIMATED PRO	JECT (	COSTS
Initial Estimate	\$	1,122,020
Preliminary	\$	-
Design	\$	-
Acquisition	\$	926,730
Construction	\$	137,290
Other	\$	133,709
Total Estimated Cost	\$	1,197,729

FUNDING SOUF	RCES	
DWR FERP Grant	\$	725,468
District Funds	\$	387,261
Outside Agency Contributions	\$	85,000
	\$	-
	\$	-
	\$	-
Total Project Funding	\$	1,197,729
Funding Not Yet Identified	\$	-

	5 YEAR EXPENDITURE PLAN																	
Prior Years   2018/19 Act   2019/20 EAs   2020/21   2021/22   2022/23   2023/24   2024/25   Future Years										Total								
\$	-		\$	-	\$	15,176	\$ 305,953	3	\$ 876,600	\$	-	\$	-	\$	-	\$	0	\$ 1,197,729

CIP NUMBER: SW-P-1 SUPERVISORIAL DISTRICT(S): 2, 4

MASTER PROJECT NUMBER: P52634 DISTRICT/CSA: FCSD
OTHER PROJECT NUMBERS: N/A STRATEGIC PLAN: 6.C

# FREEDOM SEWER REHABILITATION PHASE I



DALTON LN

MELODY LN

LITTLEWAY LN

TREMBLEY LN

PAULSEN RD

S

CELIA DR

S

CELIA DR

MINTO RD

NIATION WY

MERORIT BL

MINTO RD

**PROJECT TYPE:** Sanitation

FUNDING STATUS: Pending USDA Grant Approval

PROJECT STATUS: Out to bid

**LOCATION:** South County

**PLANNING AREA:** Pajaro Valley

**ESTIMATED COMPLETION DATE:** TBD

### **DESCRIPTION & BACKGROUND:**

The project rehabilitates gravity sewer collection pipes in the Freedom County Sanitation District that are beyond their useful life and rehabilitates sewer manholes within the project area. The project has two distinct areas: one is the neighborhood located north of the Watsonville Municipal Airport (near Buena Vista Drive and Freedom Boulevard), and the second is a within a portion of Green Valley Road (GVR).

# **IMPACT TO OPERATIONS:**

Rehabilitating the sewer mains and manholes will serve to reduce infiltration and inflow, thus reducing flows and debris that could lead to sanitary sewer overflows. The amount of flow and debris discharged to the Watsonville treatment plant will likely be reduced, providing the District with lower treatment costs. All 6" mains will be increased to 8" mains, which are easier to inspect and maintain. The main in GVR will be upsized to channel current flows. The project improvements will decrease the costs of maintaining the sewer mains by approximately \$20,000 each year.

Initial Estimate	\$	9,029,628
Preliminary	\$	7,700
Design	\$	51,550
Acquisition	\$	2,580
Construction	\$	8,645,560
Other	\$	322,238
Total Estimated Cost	Ś	9.029.628

FUNDING SOUR	RCES	
USDA Loan Funding	\$	4,497,000
USDA Grant Funding	\$	4,492,628
District Funds	\$	40,000
	\$	-
	\$	-
	\$	-
Total Project Funding	\$	9,029,628
Funding Not Yet Identified	\$	-

	5 YEAR EXPENDITURE PLAN												
F	Prior Years   2018/19 Act   2019/20 EAs   2020/21   2021/22   2022/23   2023/24   2024/25   Future Years   Total												
\$	; -	\$ -	\$ -	\$ 125,000	\$ 8,904,628	\$ -	\$ -	\$ -	\$ -	\$ 9,029,628			

CIP NUMBER: SW-P-8 SUPERVISORIAL DISTRICT(S): 2, 4

MASTER PROJECT NUMBER: P52636 DISTRICT/CSA: FCSD
OTHER PROJECT NUMBERS: N/A STRATEGIC PLAN: 6.C

# FREEDOM SEWER REHABILITATION PHASE II



MESA VERDE DR
PONDEROSA AV
MORA STI
DO
ARROYD DR
DALTON LN

MELODY LN

TREMBLEY LN

**PROJECT TYPE:** Sanitation

FUNDING STATUS: Pending SWRCB Grant Approval

**PROJECT STATUS:** In Design

**LOCATION:** South County

**PLANNING AREA:** Pajaro Valley

**ESTIMATED COMPLETION DATE:** TBD

### **DESCRIPTION & BACKGROUND:**

This project would be the second phase of sewer main and manhole rehabilitation in the Freedom County Sanitation District. Currently existing pipes and manholes are beyond their design life and deteriorating. Their condition leads to inflow and infiltration of ground water, potential exfiltration of sewerage, and possible sanitary sewer overflows. The exact location and extent of work will be determined by the amount of grant funding awarded.

# **IMPACT TO OPERATIONS:**

Rehabilitating the sewer mains and manholes will serve to reduce infiltration and inflow, thus reducing flows and debris that could lead to sanitary sewer overflows. The amount of flow and debris discharged to the Watsonville treatment plant will likely be reduced, providing the District with lower treatment costs. All 6" mains will be increased to 8" mains, which are easier to inspect and maintain. The project improvements will reduce the maintenance of the sewer mains by approximately \$10,000 each year.

ESTIMATED PROJECT COSTS												
Initial Estimate	\$	6,000,000										
Preliminary	\$	-										
Design	\$	50,000										
Acquisition	\$	-										
Construction	\$	5,800,000										
Other	\$	150,000										
Total Estimated Cost	\$	6,000,000										

FUNDING SOURCES												
SWRCB Grant (pending)	\$	6,000,000										
	\$	-										
	\$	-										
	\$	-										
	\$	-										
	\$	-										
Total Project Funding	\$	6,000,000										
Funding Not Yet Identified	\$	-										

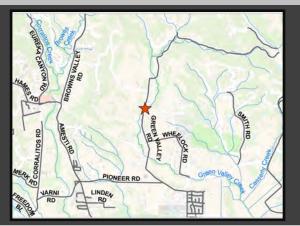
	5 YEAR EXPENDITURE PLAN																
Prior Years   2018/19 Act   2019/20 EAs   2020/21   2021/22   2022/23   2023/24   2024/25   Future Years   7								Total									
\$	-	\$	-	\$	-	\$	-	\$	-	\$	-	\$	-	\$	-	\$6,000,000	\$ 6,000,000

CIP NUMBER: R-P-6 SUPERVISORIAL DISTRICT(S): 2, 4

MASTER PROJECT NUMBER: P40264 DISTRICT/CSA: N/A
OTHER PROJECT NUMBERS: N/A STRATEGIC PLAN: 3.A

# GREEN VALLEY ROAD AT CASSERLY CREEK TRIBUTARY BRIDGE REPLACEMENT





**PROJECT TYPE:** Bridge

**FUNDING STATUS:** Partially Funded

**PROJECT STATUS:** Design and Environmental

**LOCATION:** South County

**PLANNING AREA:** Pajaro Valley

**ESTIMATED COMPLETION DATE:** 12/2022

### **DESCRIPTION & BACKGROUND:**

This project will replace the 25-foot-long concrete arch bridge on Green Valley Road over the Casserly Creek Tributary near Watsonville. The bridge is being replaced due to its structural deficiency. The new bridge will be a two-lane single-span concrete box girder with improved roadway approaches and improved fish passage.

# **IMPACT TO OPERATIONS:**

The existing bridge has scour problems that require a considerable amount of monitoring and repairs. The new bridge will be virtually maintenance-free for the first 25 years of its service life. This will account for a savings of approximately \$100,000 during this 25-year period from cost savings of maintenance of the deck and major scour issues.

ESTIMATED PR	OJECT (	COSTS				
Initial Estimate	\$	2,251,700				
Preliminary	\$	110,000				
Design	\$	340,000				
Acquisition	\$	110,000				
Construction	\$	1,817,200				
Other	\$	-				
Total Estimated Cost	\$	2,377,200				

FUNDING SOUI	RCES	
Highway Bridge Program	\$	2,047,000
State Exchange/Match	\$	7,500
Total Project Funding	\$	2,054,500
Funding Not Yet Identified	\$	322,700

5 YEAR EXPENDITURE PLAN													
<b>Prior Years</b>	2018/19 Act	2019/20 EAs	2020/21	2021/22	2021/22 2022/23 2023/2			3/24 2024/25 Future Years					
\$ 280,455	\$ 5,541	\$ 11,400	\$ 50,000	\$ 200,000	\$ 1,800,000	\$ 29,804	\$ -	\$ 0	\$ 2,377,200				

CIP NUMBER: R-P-7 SUPERVISORIAL DISTRICT(S): 1, 3, 5

MASTER PROJECT NUMBER: P40579 DISTRICT/CSA: N/A

OTHER PROJECT NUMBERS: N/A STRATEGIC PLAN: 3.A, 3.C

# LA MADRONA DRIVE, EL RANCHO ROAD AND SWANTON ROAD GUARDRAIL REPLACEMENT





**PROJECT TYPE:** Transportation and Roads

FUNDING STATUS: Partially Funded

PROJECT STATUS: Design and Environmental, Anticipated

Construction FY 2020/2021

**LOCATION:** Various

PLANNING AREA: Carbonera and North Coast ESTIMATED COMPLETION DATE: 12/2020

### **DESCRIPTION & BACKGROUND:**

This project is to design and construct a new guardrail at multiple locations on La Madrona Drive, El Rancho Road, and Swanton Road at Molino Creek Crossing. The project will replace existing guardrail and bring it up to current standards on approximately 16 sites.

# **IMPACT TO OPERATIONS:**

The existing guardrail is in very poor condition requiring maintenance crews to make difficult repairs on substandard rails that in many instances are infeasible to repair. The new rail will be constructed to current standards and should last many years with little maintenance required. Project will save \$25,000 in maintenance and repair costs.

	<b>3023</b> 1	000.0
Initial Estimate	\$	1,301,520
Preliminary	\$	30,000
Design	\$	195,000
Acquisition	\$	-
Construction	\$	1,076,520
Other	\$	-
Total Estimated Cost	Ś	1.301.520

FUNDING SOUR	CES	
Hwy Safety Improv. Fund	\$	977,845
Transport. Improvement Fund	\$	165,000
Total Project Funding	\$	1,142,845
Funding Not Yet Identified	\$	158,675

	5 YEAR EXPENDITURE PLAN															
Prior Years   2018/19 Act   2019/20 EAs   202				2020/21		2021/22		2022/23	2	023/24	2024/25 Future Years			Total		
\$	-	\$	57,336	\$ 42,845	\$1,100,000	\$	-	\$	-	\$	-	\$	-	\$	101,339	\$1,301,520

CIP NUMBER: FD-P-2 SUPERVISORIAL DISTRICT(S): 2, 4

MASTER PROJECT NUMBER: P26407 DISTRICT/CSA: Flood Control Zone 7

OTHER PROJECT NUMBERS: P26408 STRATEGIC PLAN: N/A

# PAJARO RIVER FLOOD RISK REDUCTION PROJECT DESIGN AND CONSTRUCTION





**PROJECT TYPE:** Flood Control

**FUNDING STATUS:** Partially Funded

**PROJECT STATUS:** Design Phase of Project Begins with Federal

Appropriations in Q4 of FY20/21

**LOCATION:** South County

**PLANNING AREA:** Pajaro Valley

**ESTIMATED COMPLETION DATE:** TBD

### **DESCRIPTION & BACKGROUND:**

The U.S. Army Corps of Engineers' (USACE) levees on the Pajaro River and Salsipuedes Creek were authorized for reconstruction in 1966. The reconstruction project consists of three phases: Feasibility, Design (PED), and Construction. The Design and Construction Phase begins in Q4 of fiscal year 2020/21 with receipt of the Director's Report, completion of the Feasibility Report from USACE, and federal appropriations that were secured in late 2019. The 5-year expenditure plan below is for Design and Construction only.

# **IMPACT TO OPERATIONS:**

Design and Construction will require new sources of funding and a commitment from the federal government to build the project. Additional ongoing staff time and cost-share contributions will be required to secure funding, and support Design and Construction. During fiscal years 2020-21 and 2021-22 approximately \$2,000,000 will be needed to fund both consultant and in-kind services in support of initial design and construction work. Completion of the project will require additional operations and maintenance (O&M) capabilities, currently unspecified.

	 000.0
Initial Estimate	\$ 446,926,000
Preliminary	\$ 5,600,000
Design	\$ 34,269,000
Acquisition	\$ 140,076,000
Construction	\$ 211,378,000
Other	\$ 55,603,000
<b>Total Estimated Cost</b>	\$ 446,926,000

FUNDING SOURCES												
USACE	\$	290,501,900										
State DWR Subventions	\$	109,496,870										
Benefit Assessment	\$	46,927,230										
	\$	-										
	\$	-										
	\$	-										
Total Project Funding	\$	446,926,000										
Funding Not Yet Identified	\$	-										

	5 YEAR EXPENDITURE PLAN															
Prior Years   2018/19 Act   2019/20 EAs   2020/21								2021/22 2022/23			2	023/24	2024/25		<b>Future Years</b>	Total
\$	-	\$	-	\$	484,615	\$ 757,884	\$	-	\$	-	\$	-	\$	-	\$ 445,683,501	\$ 446,926,000

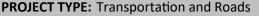
CIP NUMBER: R-P-8 SUPERVISORIAL DISTRICT(S): 1, 2, 4, 5

MASTER PROJECT NUMBER: P40605 DISTRICT/CSA: N/A

OTHER PROJECT NUMBERS: P40606, P40607 STRATEGIC PLAN: 3.A, 3.C

# STRIPING AND GUARDRAIL IMPROVEMENTS





**FUNDING STATUS:** Fully Funded **PROJECT STATUS:** Completed



**LOCATION:** Countywide

**PLANNING AREA:** Countywide

**ESTIMATED COMPLETION DATE:** Completed

### **DESCRIPTION & BACKGROUND:**

This project is comprised of three Federal Highway Safety Improvement Program (HSIP) projects for upgraded guardrail and striping in three geographical areas encompassing the entire county, North, Middle, and South. The three projects will be constructed by 2019. North County, 38.5 striping miles / 1,215 guardrail feet; Central County, 18.6 striping miles / 3,706 guardrail feet; South County, 12.3 striping miles.

# **IMPACT TO OPERATIONS:**

County forces have a yearly program for striping County-maintained roads. This project will use a longer lasting striping on these roads that will save a large amount of time and effort for County maintenance crews for many years. The existing guardrail is in very poor condition requiring maintenance crews to make difficult repairs on substandard rails that in many instances are infeasible to repair. The new rail will be constructed to current standards and should last many years with little maintenance required. Project will save \$32,00 in maintenance and repair costs.

ESTIMATED I ROJECT COSTS											
Initial Estimate	\$	2,866,710									
Preliminary	\$	40,000									
Design	\$	412,500									
Acquisition	\$	-									
Construction	\$	2,023,321									
Other	\$	287,405									
Total Estimated Cost	\$	2,763,226									

**ESTIMATED PROJECT COSTS** 

FUNDING SOUP	RCES	
Hwy Safety Improv. Fund	\$	2,606,100
General Road Fund	\$	417,633
Total Project Funding	\$	3,023,733
Funding Not Yet Identified	\$	-

	5 YEAR EXPENDITURE PLAN													
Prior Years	2018/19 Act	2019/20 EAs	2020/21	2021/22	2022/23	2023/24	2024/25	Future Years	Total					
\$ 486,002	\$ 2,212,540	\$ 64,684	\$ -	\$ -	\$ -	\$ -	\$ -	\$ 0	\$ 2,763,226					

49

CIP NUMBER: R-P-9 SUPERVISORIAL DISTRICT(S): 1, 3

MASTER PROJECT NUMBER: P40595 DISTRICT/CSA: N/A
OTHER PROJECT NUMBERS: N/A STRATEGIC PLAN: 3.C

# SWANTON ROAD AND OLD SANTA CRUZ HIGHWAY CLEAN/PAINT STEEL BRIDGE MEMBERS





**PROJECT TYPE:** Bridge

**FUNDING STATUS:** Partially Funded

**PROJECT STATUS:** Design and Environmental

**LOCATION:** Various

PLANNING AREA: Summit and North Coast ESTIMATED COMPLETION DATE: 12/2022

#### **DESCRIPTION & BACKGROUND:**

The project provides for blast cleaning and painting of steel girders and piling on the Swanton Road Bridge over Scott Creek and the sidehill viaduct on Old Santa Cruz Highway.

# **IMPACT TO OPERATIONS:**

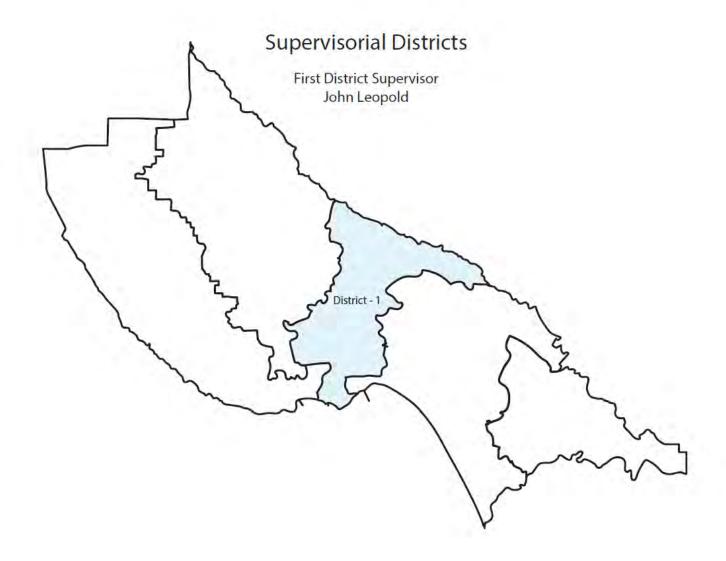
The bridges have been identified by Caltrans as having corrosion issues on the steel members. The project will extend the service life of the bridges and help prevent serious maintenance issues. This will account for a savings of approximately \$30,000 during the remaining life span of the bridges from cost savings of maintenance of the steel members and possible structural damage.

ESTIMATED PR	ESTIMATED PROJECT COSTS												
Initial Estimate	\$	247,500											
Preliminary	\$	40,000											
Design	\$	50,000											
Acquisition	\$	-											
Construction	\$	192,500											
Other	\$	-											
Total Estimated Cost	Ś	282.500											

FUNDING SOURCES										
Highway Bridge Program	\$	199,192								
State Exchange/Match	\$	2,250								
	\$	-								
	\$	-								
	\$	-								
	\$	-								
Total Project Funding	\$	201,442								
Funding Not Yet Identified	\$	81,058								

	5 YEAR EXPENDITURE PLAN																			
Prior Years 20			2018/19 Act		ct 2019/20 EAs		2020/21		2021/22 2022/23		2023/24		2024/25		Future Years		Total			
Ş	\$	41,757	\$	2,828	\$	2,000	\$	15,000	\$	70,000	\$	150,915	\$	-	\$	-	\$	-	\$	282,500

# **PUBLIC WORKS PROJECTS IN DISTRICT 1**



51 Page 95

CIP NUMBER: R-P-5 SUPERVISORIAL DISTRICT(S): 1

MASTER PROJECT NUMBER: P79196 DISTRICT/CSA: N/A
OTHER PROJECT NUMBERS: N/A STRATEGIC PLAN: 3.C, 6.C

# 2018 FULL DEPTH RECYCLE AND OVERLAY PROJECT





**PROJECT TYPE:** Pavement Management **FUNDING STATUS:** Fully Funded

**PROJECT STATUS:** Complete

LOCATION: Mid County
PLANNING AREA: Carbonera

**ESTIMATED COMPLETION DATE:** Complete

### **DESCRIPTION & BACKGROUND:**

This project involves reconstruction of approximately 1.85 miles of Granite Creek Road from PM 0.56 to the Scotts Valley City limits, and 0.62 miles of Branciforte Drive from PM 2.4 to Granite Creek Road. This project will extend the life of this road so that it may continue to benefit the community. Striping enhancements for bicycle facilities were considered and incorporated during the design phase of the project. Any funding that was not used on this project will be applied to a future project.

# **IMPACT TO OPERATIONS:**

Roadway reconstruction projects have a service life of approximately 20 years and reduce current maintenance needs such as pothole repair, surface protection, and restriping on these roads for 10 plus years. This project will seal roadway surfaces. When regular preventative maintenance such as surface sealing is not performed the roadway will continue to degrade until more costly measures are required, ultimately requiring the roadway to be reconstructed at 3 to 4 times the cost of a surface seal.

ESTIMATED PROJECT COSTS											
Initial Estimate	\$	1,534,000									
Preliminary	\$	-									
Design	\$	20,000									
Acquisition	\$	-									
Construction	\$	2,681,087									
Other	\$	48,620									
Total Estimated Cost	\$	2,749,707									

FUNDING SOURCES												
RSTP/X/STBG	\$	2,808,249										
Total Project Funding	\$	2,808,249										
Funding Not Yet Identified	\$	-										

	5 YEAR EXPENDITURE PLAN														
Prior Years	2018/19 Act	018/19 Act   2019/20 EAs   2020/21   2021/22   2022/23   2023/24		2024/25	Future Years	Total									
\$ 70,267	\$ 2,679,441	\$ -	\$ -	\$ -	\$ -	\$ -	\$ -	\$ -	\$ 2,749,707						

CIP NUMBER: R-P-39 SUPERVISORIAL DISTRICT(S): 1

MASTER PROJECT NUMBER: P40546 DISTRICT/CSA: N/A

OTHER PROJECT NUMBERS: P40544 STRATEGIC PLAN: 3.A, 3.B

# EAST CLIFF DRIVE FROM 7TH AVENUE TO 14TH AVENUE PEDESTRIAN IMPROVEMENTS





**PROJECT TYPE:** Pedestrian Safety **FUNDING STATUS:** Partially Funded

**PROJECT STATUS: Planning** 

LOCATION: Mid County
PLANNING AREA: Live Oak

**ESTIMATED COMPLETION DATE: 12/2025** 

### **DESCRIPTION & BACKGROUND:**

This project is located along East Cliff Drive from 7th Avenue to 14th Avenue. The project involves the construction of pedestrian and bike improvements. This project will provide connectivity and improve safety for pedestrian and bicyclists.

# **IMPACT TO OPERATIONS:**

The new curb, gutter and sidewalk will be virtually maintenance-free for the first 50 years of its service life. Pavement will be resurfaced and extend the life of the existing roadway by a minimum of 5 years and address current maintenance needs such as pothole repair, surface protection, and restriping. This project will reduce maintenance costs by \$50,000 on project roadways for the life of the resurfacing treatment.

ESTIMATED PROJECT COSTS											
Initial Estimate	\$	12,000,000									
Preliminary	\$	1,000,000									
Design	\$	1,800,000									
Acquisition	\$	500,000									
Construction	\$	8,500,000									
Other	\$	200,000									
Total Estimated Cost	Ś	12.000.000									

FUNDING SOURCES										
Roadside Improvement Fund	\$	21,587								
Transportation Improv. Fund	\$	10,595								
	\$	•								
	\$	-								
	\$	•								
	\$	-								
Total Project Funding	\$	32,182								
Funding Not Yet Identified	\$	11,967,818								

	5 YEAR EXPENDITURE PLAN																
Prior Years 2018/19 Act		/19 Act	2019/2	20 EAs	s 2020/21		2021/22		2022/23		2023/24		2024/25		<b>Future Years</b>	Total	
\$	-	\$	-	\$	1,587	\$	20,000	\$	20,000	\$	-	\$	-	\$	-	\$ 11,958,413	\$12,000,000

CIP NUMBER: R-P-42 SUPERVISORIAL DISTRICT(S): 1

MASTER PROJECT NUMBER: P40545 DISTRICT/CSA: N/A

OTHER PROJECT NUMBERS: P40547 STRATEGIC PLAN: 3.A, 3.B

# PEDESTRIAN IMPROVEMENTS





**PROJECT TYPE:** Pedestrian Safety **FUNDING STATUS:** Partially Funded

**PROJECT STATUS: Planning** 

LOCATION: Mid County
PLANNING AREA: Live Oak

**ESTIMATED COMPLETION DATE: 12/2025** 

### **DESCRIPTION & BACKGROUND:**

This project is located along East Cliff Drive from 17th Avenue to Palisades Avenue. The project involves the construction of pedestrian and bike improvements. This project will provide connectivity and improve safety for pedestrian and bicyclists.

# **IMPACT TO OPERATIONS:**

The new curb, gutter and sidewalk will be virtually maintenance-free for the first 50 years of its service life. Pavement will be resurfaced and extend the life of the existing roadway by a minimum of 5 years and address current maintenance needs such as pothole repair, surface protection, and restriping. This project will reduce maintenance costs of \$85,000 on project roadways for the life of the resurfacing treatment.

ESTIMATED PR	OJECT C	OSTS
Initial Estimate	\$	7,000,000
Preliminary	\$	500,000
Design	\$	1,000,000
Acquisition	\$	400,000
Construction	\$	5,000,000
Other	\$	100,000
Total Estimated Cost	\$	7,000,000

FUNDING SOURCES										
Roadside Improvement Fund	\$	10,000								
Transportation Improv. Fund	\$	10,000								
	\$	-								
	\$	-								
	\$	-								
	\$	-								
Total Project Funding	\$	20,000								
Funding Not Yet Identified	\$	6,980,000								

		5 YEAR EXPENDITURE PLAN																
Prior Years 2018/		/19 Act	2019/20 EAs		2020/21 2021/22		2022/23 2023/24		2024/25		<b>Future Years</b>	Total						
	\$	-	\$	-	\$	-	\$ 2	20,000	\$	15,000	\$	-	\$	-	\$	-	\$ 6,965,000	\$7,000,000

CIP NUMBER: R-P-12 SUPERVISORIAL DISTRICT(S): 1

MASTER PROJECT NUMBER: P40024 DISTRICT/CSA: N/A

OTHER PROJECT NUMBERS: P40357, P40358 STRATEGIC PLAN: 3.B, 3.C

# MAIN STREET IMPROVEMENTS





PROJECT TYPE: Pedestrian Safety
FUNDING STATUS: Fully Funded
PROJECT STATUS: Complete

LOCATION: Mid County
PLANNING AREA: Soquel

**ESTIMATED COMPLETION DATE:** Complete

### **DESCRIPTION & BACKGROUND:**

This project is located along Main Street from Bridge Street intersection to approximately 600 feet south of Sevilla Drive. The project involves the construction of approximately 730 linear feet of sidewalk, curb ramps, curb and gutter, pavement resurfacing, widening and striping, signing and utility relocations, modifications, and installations along the west side of Main Street.

# **IMPACT TO OPERATIONS:**

Permanent preservation of the existing pavement within the project area, in addition to pavement widening, will extend the design service life of Main Street and Bridge Street. It will also reduce the current maintenance for pothole repair, surface protection, and restriping. This project will reduce maintenance costs of \$3,000 on project roadways for the life of the resurfacing treatment.

ESTIMATED IN	OJECT	CO313
Initial Estimate	\$	1,250,000
Preliminary	\$	50,000
Design	\$	190,500
Acquisition	\$	6,000
Construction	\$	810,000
Other	\$	16,656
Total Estimated Cost	\$	1,073,156

FUNDING SOUR		
Transportation Improve. Fund	\$	193,382
Roadside Improvement Fund	\$	599,116
Soquel Creek Water District	\$	80,000
Road Fund	\$	200,658
	\$	-
	\$	-
Total Project Funding	\$	1,073,156
Funding Not Yet Identified	\$	-

I	5 YEAR EXPENDITURE PLAN														
I	Prior Years 2018/19 Act		2019/20 EAs 2020/2		2021/22	2022/23	2023/24	2024/25	<b>Future Years</b>	Total					
	\$ 200,350	\$ 869,678	\$ 3,128	\$ -	\$ -	\$ -	\$ -	\$ -	\$ -	\$ 1,073,156					

CIP NUMBER: R-P-13 SUPERVISORIAL DISTRICT(S): 1

MASTER PROJECT NUMBER: P40644 DISTRICT/CSA: N/A
OTHER PROJECT NUMBERS: P40642 STRATEGIC PLAN: 3.A

# SOQUEL DRIVE TO 41ST AVENUE DEDICATED RIGHT TURN LANE





PROJECT TYPE: Road
FUNDING STATUS: Partially Funded

**PROJECT STATUS: Planning** 

LOCATION: Mid County
PLANNING AREA: Soquel

**ESTIMATED COMPLETION DATE: 12/2025** 

#### **DESCRIPTION & BACKGROUND:**

This project will add a dedicated right turn lane in the eastbound direction of Soquel Drive to 41st Avenue. This project will improve traffic flow operations and safety through the intersection of Soquel Drive and 41st Avenue.

### **IMPACT TO OPERATIONS:**

This project will add a dedicated right turn lane and therefore will add additional asphalt to the roadway. However, the new asphalt section will have a service life of approximately 20 years and will not require any significant maintenance for 10 plus years.

ESTIMATED PRO	IJECT C	US13
Initial Estimate	\$	550,000
Preliminary	\$	20,000
Design	\$	80,000
Acquisition	\$	30,000
Construction	\$	400,000
Other	\$	20,000
Total Estimated Cost	\$	550,000

FUNDING SOUR	RCES	
Transportation Improv. Fund	\$	5,000
Roadside Improvement Fund	\$	5,000
	\$	-
	\$	-
	\$	-
	\$	-
Total Project Funding	\$	10,000
Funding Not Yet Identified	\$	540,000

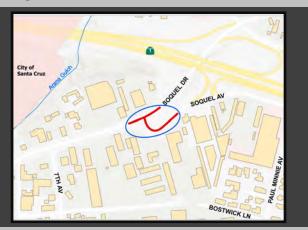
						5	YE/	AR EXPEN	DIT	TURE PLAI	١							
Prior Years 2018/19 Act		9 Act	2019/	20 EAs	2020/21 2021/22			2022/23 2023/24		2	024/25	<b>Future Years</b>			Total			
\$	-	\$	-	\$	-	\$ 10,000	\$	10,000	\$	10,000	\$	20,000	\$	20,000	\$	480,000	\$	550,000

CIP NUMBER: R-P-14 SUPERVISORIAL DISTRICT(S): 1

MASTER PROJECT NUMBER: P40627 DISTRICT/CSA: N/A
OTHER PROJECT NUMBERS: P40624 STRATEGIC PLAN: 3.A

# SOQUEL DRIVE TO SOQUEL AVENUE DEDICATED RIGHT TURN LANE





**PROJECT TYPE:** Road

FUNDING STATUS: Partially Funded

**PROJECT STATUS: Planning** 

LOCATION: Mid County
PLANNING AREA: Live Oak

**ESTIMATED COMPLETION DATE: 12/2025** 

#### **DESCRIPTION & BACKGROUND:**

This project will add a dedicated right turn lane in the eastbound direction of Soquel Drive to Soquel Avenue. This project will improve traffic flow operations and safety through the intersection of Soquel Drive and Soquel Avenue.

#### **IMPACT TO OPERATIONS:**

This project will add a dedicated right turn lane and therefore will add additional asphalt to the roadway. However, the new asphalt section will have a service life of approximately 20 years and will not require any significant maintenance for 10 plus years.

LOTINALEDEN	SILCI	.0313
Initial Estimate	\$	550,000
Preliminary	\$	20,000
Design	\$	80,000
Acquisition	\$	30,000
Construction	\$	400,000
Other	\$	20,000
Total Estimated Cost	\$	550,000

FUNDING SOUR	RCES	
Transportation Improv. Fund	\$	5,000
Roadside Improvement Fund	\$	5,000
	\$	-
	\$	-
	\$	-
	\$	-
Total Project Funding	\$	10,000
Funding Not Yet Identified	\$	540,000

					5`	YE/	AR EXPEN	DI٦	TURE PLAN	١						
Prior Years 2018/19 Act 2019			2019/20 EAs	2019/20 EAs 2020/21				2021/22 2022/23			2023/24	2	024/25	Fut	ture Years	Total
\$ -	\$	-	\$ -	\$	10,000	\$	10,000	\$	10,000	\$	20,000	\$	20,000	\$	480,000	\$ 550,000

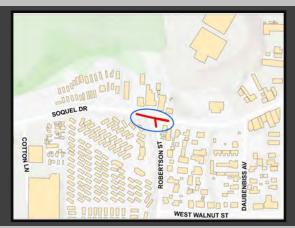
CIP NUMBER: R-P-15 SUPERVISORIAL DISTRICT(S): 1

MASTER PROJECT NUMBER: P40028 DISTRICT/CSA: N/A

**OTHER PROJECT NUMBERS:** P22330, P40635, P40643, P40645 **STRATEGIC PLAN:** 3.A, 3.B

# SOQUEL DRIVE AT ROBERTSON STREET INTERSECTION SIGNALIZATION





PROJECT TYPE: Traffic Safety
FUNDING STATUS: Partially Funded
PROJECT STATUS: Preliminary Design

LOCATION: Mid County
PLANNING AREA: Soquel

**ESTIMATED COMPLETION DATE: 2024** 

#### **DESCRIPTION & BACKGROUND:**

This project involves the installation of a traffic signal to improve traffic flow at the intersection of Soquel Drive at Robertson Street in the Town of Soquel. The intersection currently has three-way stop traffic control. Along with signal installation there will also be improvements to curb ramps and roadway striping. The project will improve traffic flow operations as well as pedestrian access through the area.

#### **IMPACT TO OPERATIONS:**

The new curb, gutter and sidewalk will be virtually maintenance-free for the first 50 years of its service life. The new traffic signal will cost about \$8,000 per year to maintain.

ESTIIVIATED PRO	JEC I	CUSIS
Initial Estimate	\$	1,094,113
Preliminary	\$	10,000
Design	\$	150,000
Acquisition	\$	20,000
Construction	\$	914,113
Other	\$	-
Total Estimated Cost	\$	1,094,113

ESTIMATED DECLECT COSTS

FUNDING SOU	RCES	
Transportation Improv. Fund	\$	10,000
Roadside Improvement Fund	\$	10,000
CSA 9	\$	50,000
Road Fund	\$	100,000
	\$	-
	\$	-
Total Project Funding	\$	170,000
Funding Not Yet Identified	\$	924,113

5 YEAR EXPENDITURE PLAN																	
Prior Years 20		2018/19 Act		2019/20 EAs		2020/21		2021/22		2022/23		2023/24	2024/25		Futu	re Years	Total
\$	-	\$	-	\$	50,000	\$ 25,000	\$	60,000	\$	50,000	\$	909,113	\$	-	\$	-	\$1,094,113

CIP NUMBER: R-P-16 SUPERVISORIAL DISTRICT(S): 1

MASTER PROJECT NUMBER: P40629 DISTRICT/CSA: N/A
OTHER PROJECT NUMBERS: P40626 STRATEGIC PLAN: 3.A

# WIDEN CAPITOLA ROAD FROM 7TH AVENUE TO 17TH AVENUE FROM TWO LANES TO FOUR LANES



ANILAN KOOPMANIS AN ANILAN ANILAN KOOPMANIS AN ANILAN KOOPMANIS ANILAN KOOPMA

PROJECT TYPE: Road

**FUNDING STATUS:** Partially Funded

**PROJECT STATUS: Planning** 

LOCATION: Mid County
PLANNING AREA: Live Oak

**ESTIMATED COMPLETION DATE: 12/2025** 

#### **DESCRIPTION & BACKGROUND:**

This project will widen Capitola Road from 7th Avenue to 17th Avenue from two lanes to four and will improve traffic flow operations on Capitola Road from 7th Avenue to 17th Avenue.

#### **IMPACT TO OPERATIONS:**

Roadway reconstruction projects have a service life of approximately 20 years and reduce current maintenance costs of \$75,000 such as pothole repair, surface protection, and restriping on this road section for 10 plus years.

\$ 1,240,000
\$ 45,000
\$ 190,000
\$ 10,000
\$ 950,000
\$ 45,000
\$ 1,240,000
\$

FUNDING SOU	RCES	
Transportation Improv. Fund	\$	5,000
Roadside Improvement Fund	\$	5,000
	\$	-
	\$	-
	\$	-
	\$	-
Total Project Funding	\$	10,000
Funding Not Yet Identified	\$	1,230,000

						5 YEAR EXPENDITURE PLAN														
Prior Years 2		2018/19 Act 2019/20 EAs			2020/21 2021/22			2022/23 2023/24			12	2024/25	Fut	ture Years	Total					
\$	-	\$	-	\$	-	\$ 10,000	\$	10,000	\$	25,000	\$	80,000	\$	120,000	\$	995,000	\$1,240,000			

CIP NUMBER: R-P-17 SUPERVISORIAL DISTRICT(S): 1

MASTER PROJECT NUMBER: P40625 DISTRICT/CSA: N/A
OTHER PROJECT NUMBERS: P40628 STRATEGIC PLAN: 3.A

# WIDEN CAPITOLA ROAD FROM CHANTICLEER AVENUE TO 30TH AVENUE FROM TWO LANES TO FOUR LANES





PROJECT TYPE: Road

FUNDING STATUS: Partially Funded

**PROJECT STATUS: Planning** 

LOCATION: Mid County
PLANNING AREA: Live Oak

**ESTIMATED COMPLETION DATE: 12/2025** 

#### **DESCRIPTION & BACKGROUND:**

This project will widen Capitola Road from Chanticleer Avenue to 30th Avenue from two lanes to four and will improve traffic flow operations on Capitola Road from Chanticleer Avenue to 30th Avenue.

#### **IMPACT TO OPERATIONS:**

Roadway reconstruction projects have a service life of approximately 20 years and reduce current maintenance costs of \$65,0000 such as pothole repair, surface protection, and restriping on this road section for 10 plus years.

	 333.0
Initial Estimate	\$ 1,050,000
Preliminary	\$ 40,000
Design	\$ 160,000
Acquisition	\$ 10,000
Construction	\$ 800,000
Other	\$ 40,000
Total Estimated Cost	\$ 1,050,000

FUNDING SOU	RCES	
Transportation Improv. Fund	\$	5,000
Roadside Improvement Fund	\$	5,000
	\$	-
	\$	-
	\$	-
	\$	-
Total Project Funding	\$	10,000
Funding Not Yet Identified	\$	1,040,000

	5 YEAR EXPENDITURE PLAN															
Prior Years 2018/19 Act 2019/20 EAs		2020/21 2021/22			2022/23 2023/24			• •	2024/25	Fut	ture Years	Total				
\$	-	\$	-	\$	-	\$ 10,000	\$ 10,000	\$	20,000	\$	60,000	\$	110,000	\$	840,000	\$1,050,000

# **PUBLIC WORKS PROJECTS IN DISTRICT 2**



61 Page 105

CIP NUMBER: R-P-18 SUPERVISORIAL DISTRICT(S): 2

MASTER PROJECT NUMBER: P40591 DISTRICT/CSA: N/A

OTHER PROJECT NUMBERS: P40084, P40090, P22352, P21012, P40655 STRATEGIC PLAN: 3.A, 3.B, 3.C

# APTOS VILLAGE PLAN IMPROVEMENTS PHASE I AND II





**PROJECT TYPE:** Road

FUNDING STATUS: Partially Funded

**PROJECT STATUS:** Phase I Construction Complete

Phase II Design

**LOCATION:** South County **PLANNING AREA:** Aptos

**ESTIMATED COMPLETION DATE: 2020** 

#### **DESCRIPTION & BACKGROUND:**

Phase I - Constructed road and roadside improvements on Soquel Drive and Trout Gulch Road that includes: new traffic signal at Soquel Drive/Trout Gulch Road, modified railroad crossing over Trout Gulch Road, new bus pullout on Soquel Drive, drainage improvements, ADA-compliant pedestrian improvements, and new bike lanes on Trout Gulch Road. Phase II - Construct road and roadside improvements on Soquel Drive from Trout Gulch Road to Aptos Creek Bridge to include: new traffic signal at Soquel Drive/Aptos Creek Road, new railroad crossing over Aptos Creek Road, sidewalk and bike lanes on Soquel Drive.

#### **IMPACT TO OPERATIONS:**

Roadway reconstruction projects have a service life of approximately 20 years and reduce current maintenance costs of \$40,000 on this section road for 10 plus years. The two new traffic signals will cost about \$16,000 per year to maintain.

ESTIMATED PR	ESTIMATED PROJECT COSTS												
Initial Estimate	\$	5,800,000											
		·											
Preliminary	\$	75,000											
Design	\$	600,000											
Acquisition	\$	85,000											
Construction	\$	5,932,194											
Other	\$	700,000											
Total Estimated Cost	\$	7,392,194											

FUNDING SOU	RCES	
RSTPX Grant	\$	3,570,000
TDA Grant	\$	135,000
Transportation Impact Fund	\$	700,000
Roadside Impact Fund	\$	600,000
CSA 9	\$	399,400
Road Fund	\$	1,987,794
Total Project Funding	\$	7,392,194
Funding Not Yet Identified	\$	-

	5 YEAR EXPENDITURE PLAN															
<b>Prior Years</b>	2018/19 Act   2019/20 EAs		2020/21 2021/22			2022/23 2023/24		23/24	202	24/25	Future Years		Total			
\$4,144,576	\$	600,811	\$	500,000	\$ 2,146,807	\$		\$	-	\$	-	\$	-	\$	)	\$ 7,392,194

CIP NUMBER: R-P-25 SUPERVISORIAL DISTRICT(S): 2

MASTER PROJECT NUMBER: P13001 DISTRICT/CSA: 9D3

OTHER PROJECT NUMBERS: N/A STRATEGIC PLAN: 3.C, 6.C

# BUENA VISTA DRIVE ROAD REHABILITATION PROJECT





PROJECT TYPE: Road

FUNDING STATUS: Fully Funded

PROJECT STATUS: Planning

LOCATION: South County
PLANNING AREA: San Andreas

**ESTIMATED COMPLETION DATE: 12/2021** 

#### **DESCRIPTION & BACKGROUND:**

This project will involve the reconstruction of Buena Vista Drive from State Highway 1 to San Andreas Road. This project will use refuse vehicle impact fees for project funding, as the County landfill located on Buena Vista Drive is a primary refuse vehicle destination. The project will also incorporate measures to address existing roadway flooding issues. The current intent is to complete this project by 2021 but details of this project are still pending. As this project is finalized, changes may be made to the proposed budget and/or estimated completion date.

#### **IMPACT TO OPERATIONS:**

Roadway reconstruction projects have a service life of approximately 20 years and reduce current maintenance needs such as pothole repair, surface protection, and restriping on these roads for 10 plus years.

ESTIMATED PRO	DJECT C	OSTS									
Initial Estimate	\$	5,600,000									
Preliminary	\$	-									
Design	\$	400,000									
Acquisition	\$	-									
Construction	\$	4,300,000									
Other	\$	900,000									
Total Estimated Cost	\$	5,600,000									

FUNDING SOURCES											
Green Waste Veh. Impact	\$	5,600,000									
	\$	-									
	\$	-									
	\$	-									
	\$	-									
	\$	-									
Total Project Funding	\$	5,600,000									
Funding Not Yet Identified	\$	-									

	5 YEAR EXPENDITURE PLAN												
	Prior Years   2018/19 Act   2019/20 EAs		s 2020/21	2021/22	2022/23	2023/24	2024/25	<b>Future Years</b>	Total				
٩	<b>&gt;</b> -	\$ -	\$ 3,35	\$ 3,198,083	\$ -	\$ -	\$ -	\$ -	\$ 2,398,558	\$ 5,600,000			

CIP NUMBER: RL-P-1 SUPERVISORIAL DISTRICT(S): 2

MASTER PROJECT NUMBER: P51003 DISTRICT/CSA: N/A

OTHER PROJECT NUMBERS: N/A STRATEGIC PLAN: 4.B, 4.D, 6.C

# BUENA VISTA LANDFILL MINI-FLARE





**PROJECT TYPE:** Landfill **FUNDING STATUS:** Fully Funded

**PROJECT STATUS:** Design

LOCATION: South County

**PLANNING AREA:** San Andreas

**ESTIMATED COMPLETION DATE: 2020** 

#### **DESCRIPTION & BACKGROUND:**

Design and install Landfill gas mini-flare for burning of landfill gases. Watsonville will be sharing 1/3 of the costs of this project as part of their existing agreement with the Buena Vista Landfill. This project number is also used for the maintenance of the existing landfill gas system. The project financial information below reflects the cost for only this project.

#### **IMPACT TO OPERATIONS:**

The new flare will supplement the landfill gas control and conveyance system by adding a third gas destruction device that will work in concert with the co-gen facility and existing flare. It will help to better extract gas from the landfill and control surface emissions and subsurface migration of gas per Federal and State compliance requirements. This in turn will minimize staff time required to monitor gas probes and costs associated with mitigating and implementing gas migration corrective measures.

Initial Estimate	\$ 1,000,000
Preliminary	\$ -
Design	\$ 113,300
Acquisition	\$ -
Construction	\$ 900,000
Other	\$ -
Total Estimated Cost	\$ 1,013,300

**ESTIMATED PROJECT COSTS** 

FUNDING SOURCES												
City of Watsonville	\$	337,767										
Gate Revenue	\$	533,671										
CSA 9C Tax Assessment	\$	141,862										
	\$	-										
	\$	-										
	\$	-										
Total Project Funding	\$	1,013,300										
Funding Not Yet Identified	\$	-										

	5 YEAR EXPENDITURE PLAN																	
Prior Years		2018/19 Act		2019/20 EAs		2020/21 2021/22		21/22	2022/23		2023/24		2024/25		<b>Future Years</b>		Total	
\$	-	\$	46,800	\$	966,500	\$	-	\$	-	\$	-	\$	-	\$	-	\$	-	\$ 1,013,300

64

CIP NUMBER: RL-P-3 SUPERVISORIAL DISTRICT(S): 2

MASTER PROJECT NUMBER: P51053 DISTRICT/CSA: 9C

OTHER PROJECT NUMBERS: N/A STRATEGIC PLAN: 4.B, 4.C

# BUENA VISTA LANDFILL ORGANICS PROCESSING FACILITY





PROJECT TYPE: Landfill

FUNDING STATUS: Partially Funded

**PROJECT STATUS:** Contract Approved for Design and Permitting

**LOCATION:** South County

**PLANNING AREA:** San Andreas

**ESTIMATED COMPLETION DATE: 2021** 

#### **DESCRIPTION & BACKGROUND:**

Design and construct a compost facility at the Buena Vista Landfill. State law mandates that by 2021, all residents and businesses will be required to compost food scraps. In order to comply, the County must locate a facility that can accept and process the anticipated volumes from Santa Cruz County households and businesses. Due to a lack of such facilities across the State, siting a compost facility within our County is within our best interests. Funding for the design costs for this project are within the budget for Disposal Facilities Siting Program - Long Range Planning (625110/62330/P51323).

#### **IMPACT TO OPERATIONS:**

There will be ongoing costs to staff and operate the facility. There will be much greater volumes of trash being diverted out of the landfill and into the compost facility. Costs will likely increase due to increased labor and new marketing costs. The current organics operations cost the County \$1,306,500 per year. We anticipate this cost to go up with the new facility by a minimum of \$200,000 per year.

ESTIMATED PR	OJECIC	.0313
Initial Estimate	\$	6,000,000
Preliminary	\$	-
Design	\$	247,100
Acquisition	\$	-
Construction	\$	5,752,900
Other	\$	-
Total Estimated Cost	\$	6,000,000

FUNDING SOU	RCES	
CSA 9C	\$	51,891
Gate Revenue	\$	195,209
	\$	-
	\$	-
	\$	-
	\$	-
Total Project Funding	\$	247,100
Funding Not Yet Identified	\$	5,752,900

5 YEAR EXPENDITURE PLAN											
	Prior Years 2018/19 Act		2019/20 EAs	2020/21	2021/22	2022/23	2023/24	2024/25	<b>Future Years</b>	Total	
9	; -	\$ -	\$ -	\$ 247,100	\$ -	\$ -	\$ -	\$ -	\$5,752,900	\$ 6,000,000	

CIP NUMBER: RL-P-4 SUPERVISORIAL DISTRICT(S): 2

MASTER PROJECT NUMBER: P51055 DISTRICT/CSA: 9C

OTHER PROJECT NUMBERS: N/A STRATEGIC PLAN: 4.B, 4.C, 6.C, 6.D

# BUENA VISTA LANDFILL TRANSFER STATION





**PROJECT TYPE:** Landfill

II L. Lanann

FUNDING STATUS: Partially funded

**PROJECT STATUS:** Design

LOCATION: South County

**PLANNING AREA:** San Andreas

**ESTIMATED COMPLETION DATE: 2025** 

#### **DESCRIPTION & BACKGROUND:**

Design and construct a transfer station at the Buena Vista Landfill. Per the most recent aerial survey, the Buena Vista Landfill is estimated to be filled to capacity within twelve years at the current rate of disposal. The County does not have any further space to construct a new module, and a transfer station is necessary to ensure that the County will have a local facility to sort and process materials from its' residents and businesses. Funding for the preliminary costs for this project are within the budget for Disposal Facilities Siting Program - Long Range Planning (625110/62330/P51323).

#### **IMPACT TO OPERATIONS:**

During the construction phase, there may be significant disruption due to continuing landfill operations that will need to continue during construction. There will be ongoing costs to staff and operate the facility. During the period in which the transfer station and the landfill are operating simultaneously, there may be increased costs to operations. There will be added costs as well for debt payments that will be part of the necessary funding structure.

Initial Estimate	\$ 20,000,000
Preliminary	\$ 83,806
Design	\$ 2,000,000
Acquisition	\$ -
Construction	\$ 20,000,000
Other	\$ -
Total Estimated Cost	\$ 22,083,806

FUNDING SOUI	RCES	
CSA 9C	\$	17,599
Gate Revenue	\$	66,207
	\$	-
	\$	-
	\$	-
	\$	-
Total Project Funding	\$	83,806
Funding Not Yet Identified	\$	22,000,000

5 YEAR EXPENDITURE PLAN																		
Р	Prior Years 2018/19 Act		2019/20 EAs		2020/21 2021/22		2022/23		2023/24		2024/25		<b>Future Years</b>	Total				
\$	-		\$	-	\$	15,000	\$	68,806	\$	-	\$	-	\$	-	\$	-	\$ 22,000,000	\$ 22,083,806

CIP NUMBER: FD-P-3 SUPERVISORIAL DISTRICT(S): 2

MASTER PROJECT NUMBER: P24811 DISTRICT/CSA: Zone 7/PSDMD

OTHER PROJECT NUMBERS: N/A STRATEGIC PLAN: 4.B, 4.D

# COASTAL ECOSYSTEM RESILIENCY PROJECT FOR THE LOWER WATSONVILLE SLOUGH USACE CAP FEASIBILITY AND DESIGN STUDY





PROJECT TYPE: Flood Control
FUNDING STATUS: Pending (Federal)

**PROJECT STATUS:** Anticipated Start: Summer 2020

**LOCATION:** South County **PLANNING AREA:** Pajaro Valley

**ESTIMATED COMPLETION DATE: 12/2022** 

#### **DESCRIPTION & BACKGROUND:**

The proposed Project is a Coastal Ecosystem Resiliency Project in the Lower Watsonville Slough. The purpose of the Project is to conduct feasibility analysis and initial design for a mostly nature-based infrastructure project that re-establishes and enhances wetland and tidal marsh habitat while providing flood risk reduction, climate change adaptation and recreational opportunities to economically disadvantaged local residents.

#### **IMPACT TO OPERATIONS:**

There are no impacts to operations, since this is a feasibility and initial project design study. Some staff time will be required to provide in-kind support for the project.

Initial Estimate	\$ 1,700,000
Preliminary	\$ 1,470,000
Design	\$ 230,000
Acquisition	\$ -
Construction	\$ -
Other	\$ 27,941
Total Estimated Cost	\$ 1,727,941

FUNDING SOU	IRCES	
OPC Prop 1 Grant Award	\$	850,000
USACE CAP Sec. 1135	\$	850,000
District funds	\$	27,941
	\$	-
	\$	-
	\$	-
Total Project Funding	\$	1,727,941
Funding Not Yet Identified	\$	-

5 YEAR EXPENDITURE PLAN																
ı	Prior Years 2018/19 Act		2019/20 EAs		2020/21	2020/21 2021/22		2022/23		2023/24		2024/25		Future Years	Total	
Ş	-	\$	12,941	\$	15,000	\$ 150,00	00	\$ 50,000	\$	1,500,000	\$	-	\$	-	\$ 0	\$ 1,727,941

CIP NUMBER: SW-P-2 SUPERVISORIAL DISTRICT(S): 2

MASTER PROJECT NUMBER: P52611 DISTRICT/CSA: FCSD
OTHER PROJECT NUMBERS: N/A STRATEGIC PLAN: 6.C

# MONUMENT AVENUE SEWER EXTENSION





PROJECT TYPE: Sanitation
FUNDING STATUS: Fully Funded
PROJECT STATUS: Completed

LOCATION: South County
PLANNING AREA: Pajaro Valley

**ESTIMATED COMPLETION DATE:** Completed

#### **DESCRIPTION & BACKGROUND:**

There was a sanitary sewer overflow along a public sewer main that crossed two private properties. The Freedom County Sanitation District completed this project to abandon the sewer main crossing the private properties and replace it with an extended sewer main that connects the existing main in Monument Avenue to the City of Watsonville's trunk line on the Watsonville Airport property. We anticipate final project costs to be less than the estimated project costs, final costs are being reconciled with the completion of the project.

#### **IMPACT TO OPERATIONS:**

It is far better to maintain a sewer main in a public road, than on private property. This relocation also removes the risk of the sewer main overflowing on the private properties. The new main is a new 8" diameter PVC line that will be easier to maintain and inspect than the old 6" diameter clay line. The improvements to the sanitary sewer main resulted in saving of approximately \$4,000 each fiscal year.

ESTIMATED PRO	OJECT C	OSTS
Initial Estimate	\$	75,000
Preliminary	\$	-
Design	\$	-
Acquisition	\$	-
Construction	\$	127,000
Other	\$	-
Total Estimated Cost	\$	127,000

FUNDING SOU	RCES	
District Funds	\$	127,000
	\$	-
	\$	-
	\$	-
	\$	-
	\$	-
Total Project Funding	\$	127,000
Funding Not Yet Identified	\$	-

I	5 YEAR EXPENDITURE PLAN																			
Prior Years 2018/		8/19 Act	20:	19/20 EAs	2020/21 2021/22			2022/23 2		20	2023/24		2024/25		Future Years		Total			
I	\$ -		\$	5,035	\$	103,847	\$	-	\$	-	\$	-	\$	-	\$	-	\$	18,118	\$	127,000

CIP NUMBER: R-P-20 SUPERVISORIAL DISTRICT(S): 2

MASTER PROJECT NUMBER: P40603 DISTRICT/CSA: N/A

OTHER PROJECT NUMBERS: P21023 STRATEGIC PLAN: 3.A, 3.B, 3.C

# PINEHURST AND GREENBRIER PEDESTRIAN IMPROVEMENTS





**PROJECT TYPE:** Pedestrian Safety **FUNDING STATUS:** Partially Funded

**PROJECT STATUS:** Design

**LOCATION:** South County **PLANNING AREA:** Aptos

**ESTIMATED COMPLETION DATE: 12/2022** 

#### **DESCRIPTION & BACKGROUND:**

This project is located in Rio del Mar at Rio del Mar Elementary School and consists of designing and constructing new ADA ramps, curb, gutter and sidewalk. It will also include restriping the crosswalks and repairing the curb and gutter damaged by tree roots. This project will improve pedestrian operations and disabled access by filling in a gap in the sidewalk system and adding ADA curb ramps.

### **IMPACT TO OPERATIONS:**

The new curb, gutter and sidewalk will be virtually maintenance-free for the first 50 years of its service life.

ESTIMATED I ROSECT COSTS										
Initial Estimate	\$	190,000								
Preliminary	\$	-								
Design	\$	20,000								
Acquisition	\$	25,000								
Construction	\$	130,000								
Other	\$	15,000								
Total Estimated Cost	\$	190,000								

FUNDING SOL		
TDA Grant	\$	90,000
Road Fund	\$	100,000
	\$	-
	\$	-
	\$	-
	\$	-
Total Project Funding	\$	190,000
Funding Not Yet Identified	\$	-

	5 YEAR EXPENDITURE PLAN																		
	Prior Years		2018	/19 Act	2019,	/20 EAs	2020/21		2021/22		2022/23	20	23/24	202	4/25	Future Ye	ars		Total
Ş	<b>;</b>	27,338	\$	-	\$	-	\$ 100,000	\$	62,662	\$	-	\$	-	\$	-	\$	0	\$	190,000

CIP NUMBER: CSA-P-1 SUPERVISORIAL DISTRICT(S): 2

MASTER PROJECT NUMBER: P40067 DISTRICT/CSA: CSA 2
OTHER PROJECT NUMBERS: N/A STRATEGIC PLAN: 4.A

# PLACE DE MER (CSA 2) STAIR REPAIR





**PROJECT TYPE:** 2017 Storm Damage **FUNDING STATUS:** Fully Funded **PROJECT STATUS:** Complete

**LOCATION:** La Selva

**PLANNING AREA:** South County

**ESTIMATED COMPLETION DATE:** Complete

#### **DESCRIPTION & BACKGROUND:**

This project was part of the 2017 winter storms that affected CSA 2 Place de Mer. Heavy rains caused damage to the drainage pipe that runs under the stairs. This CSA is unique in that it includes sanitation, as well as other services such as security and beach access. This project was considered part of the Roads division due to the involvement of the drainage pipe. Project included removing and replacing the existing 15" SD pipe and seepage collars, clearing and grubbing, importing soil, backfilling and recompacting all eroded areas, erosion control and cleaning and connecting the existing outlet structure which will provide safe beach access.

#### **IMPACT TO OPERATIONS:**

This project has extended the service life of the stairs by approximately 20 years. The anticipated costs during the next 20 years are \$3,000 per year for vegetation control and minor repairs as needed. The impact to the community is the restoration of beach access to a location that is popular for fishing, surfing and other beach activities.

ESTIMATED PROJECT COSTS										
Initial Estimate	\$	100,000								
Preliminary	\$	-								
Design	\$	10,000								
Acquisition	\$	-								
Construction	\$	84,987								
Other	\$	-								
Total Estimated Cost	\$	94,987								

FUNDING SOURCES										
General Roads Fund Balance	\$	94,987								
	\$	-								
	\$	-								
	\$	-								
	\$	-								
	\$	-								
Total Project Funding	\$	94,987								
Funding Not Yet Identified	\$	-								

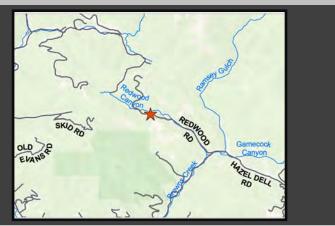
	5 YEAR EXPENDITURE PLAN																			
Prior Years		ars	201	.8/19 Act	201	.9/20 EAs	202	20/21	20	021/22	2	2022/23	20	23/24	202	24/25	Futur	e Years		Total
\$	2,:	140	\$	24,856	\$	67,991	\$	-	\$	-	\$	-	\$	-	\$	-	\$	-	\$	94,987

CIP NUMBER: R-P-21 SUPERVISORIAL DISTRICT(S): 2

MASTER PROJECT NUMBER: P40354 DISTRICT/CSA: N/A
OTHER PROJECT NUMBERS: N/A STRATEGIC PLAN: 3.A

# REDWOOD ROAD AT BROWN'S CREEK TRIBUTARY BRIDGE REPLACEMENT





PROJECT TYPE: Bridge
FUNDING STATUS: Fully Funded

**PROJECT STATUS:** Construction

**LOCATION:** South County

**PLANNING AREA:** Pajaro Valley

**ESTIMATED COMPLETION DATE:** 06/2020

#### **DESCRIPTION & BACKGROUND:**

This project will replace the 28-foot-long single lane Redwood Road Bridge over the Brown's Creek Tributary northeast of the Town of Corralitos. The bridge is being replaced due to its substandard geometry and structural deficiency. The new bridge will be a two-lane, single-span concrete slab to meet current standards with improved roadway approaches.

#### **IMPACT TO OPERATIONS:**

The existing steel bridge, timber deck and rail are in continuous need of maintenance. The rail and timber walkway have been damaged numerous times. The new bridge will be virtually maintenance-free for the first 25 years of its service life. This will account for a savings of approximately \$40,000 during this 25-year period from cost savings of continual maintenance and replacement of boards of the timber walkways and railings as well as the savings from not having to perform maintenance on the deck.

Total Estimated Cost	¢	2 712 81/
Other	\$	-
Construction	\$	3,096,814
Acquisition	\$	55,000
Design	\$	451,000
Preliminary	\$	110,000
Initial Estimate	<b> </b> \$	1,490,500
Initial Cationata	۸ ا	1 400 500

FUNDING SOU		
State Exchange/Match	\$	337,528
Highway Bridge Project	\$	3,375,286
	\$	-
	\$	-
	\$	-
	\$	-
Total Project Funding	\$	3,712,814
Funding Not Yet Identified	\$	-

	5 YEAR EXPENDITURE PLAN												
Prior Years	or Years   2018/19 Act   2019/20 EAs   2		2020/21	2021/22	2022/23 2023/24		2024/25	Future Years	Total				
\$ 680,208	\$ 2,105,598	\$ 589,838	\$ -	\$ 337,170	\$ -	\$ -	\$ -	\$ -	\$3,712,814				

CIP NUMBER: FD-P-5 SUPERVISORIAL DISTRICT(S): 2

MASTER PROJECT NUMBER: P26303 DISTRICT/CSA: N/A

OTHER PROJECT NUMBERS: P40621 STRATEGIC PLAN: 3.A, 4.D, 6.C

# RIO DEL MAR FLATS DRAINAGE PROJECT





**PROJECT TYPE:** Drainage

**FUNDING STATUS:** Partially Funded / Funding Pending

**PROJECT STATUS:** Completed Design, Ready for Construction

**LOCATION:** South County **PLANNING AREA:** Aptos

**ESTIMATED COMPLETION DATE: TBD** 

#### **DESCRIPTION & BACKGROUND:**

This project includes construction of a pump and concrete vault, new storm drain pipes, and inlet and outlet structures. These improvements will help alleviate flooding in the Rio Del Mar Flats area. We are seeking additional grant funding for the construction of the project. Design plans and specifications were completed. Estimated completion date is not yet known, pending funding acquisition.

### **IMPACT TO OPERATIONS:**

Will require funding to maintain the pumps, drainage system, and water quality units. Estimated maintenance cost is \$147,787.

ESTIMATED PROJECT COSTS										
Initial Estimate	\$	4,925,072								
Preliminary	\$	249,326								
Design	\$	709,955								
Acquisition	\$	-								
Construction	\$	4,399,708								
Other	\$	245,972								
Total Estimated Cost	\$	5,604,961								

FUNDING SOU	RCES	
Zone 6	\$	540,820
Road Operations	\$	260,516
FEMA (received)	\$	601,693
FEMA (pending)	\$	3,602,028
Prop 1 (pending)	\$	599,904
	\$	-
Total Project Funding	\$	5,604,961
Funding Not Yet Identified	\$	-

		5 YEAR EXPENDITURE PLAN											
Ī	Prior Years 2018/19 Act 2019/20		2019/20 EAs	2020/21	2021/22	2022/23	2023/24	2024/25	<b>Future Years</b>	Total			
ſ	\$ 733,164	\$ 140,127	\$ 75,000	\$ 340,256	\$ -	\$ -	\$ -	\$ -	\$ 4,316,414	\$ 5,604,961			

CIP NUMBER: R-P-22 SUPERVISORIAL DISTRICT(S): 2

MASTER PROJECT NUMBER: P40237 DISTRICT/CSA: N/A

**OTHER PROJECT NUMBERS:** P40226, P40227, P22407, P21016 **STRATEGIC PLAN:** 3.A, 3.B, 3.C

# STATE PARK DRIVE IMPROVEMENTS SEACLIFF VILLAGE





PROJECT TYPE: Road
FUNDING STATUS: Partially Funded

PROJECT STATUS: Design, Environmental

**LOCATION:** South County **PLANNING AREA:** Aptos

**ESTIMATED COMPLETION DATE: 2021** 

#### **DESCRIPTION & BACKGROUND:**

This project is to design and construct road, roadside, streetscape, lighting, and landscaping improvements per the Seacliff Village Plan on State Park Drive, Santa Cruz Avenue, Broadway, and Center Avenue and coordinate with the utility underground project.

#### **IMPACT TO OPERATIONS:**

Roadway reconstruction projects have a service life of approximately 20 years and reduce current maintenance costs of \$75,000 on these roads for 10 plus years.

ESTIMATED PRO	JEC I	LU313
Initial Estimate	\$	2,000,000
Preliminary	\$	200,000
Design	\$	700,000
Acquisition	\$	-
Construction	\$	3,181,375
Other	\$	-
Total Estimated Cost	\$	4,081,375

FUNDING SOU	RCES	
Transportation Impact Fund	\$	666,515
Roadside Impact Fund	\$	215,292
Road Fund	\$	341,911
	\$	-
	\$	-
	\$	-
Total Project Funding	\$	1,223,718
Funding Not Yet Identified	\$	2,857,657

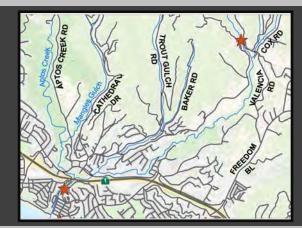
	5 YEAR EXPENDITURE PLAN																
Prior Years 2018/19 Act		2019/20 EAs 2020/21			0/21		2021/22 2022/23			20	23/24	202	4/25	<b>Future Years</b>		Total	
\$ 1,068,950	\$	32,002	\$	37,766	\$ 8	35,000	\$	2,857,657	\$	-	\$	-	\$	-	\$	0	\$ 4,081,375

CIP NUMBER: R-P-23 SUPERVISORIAL DISTRICT(S): 2

MASTER PROJECT NUMBER: P40141 DISTRICT/CSA: N/A
OTHER PROJECT NUMBERS: N/A STRATEGIC PLAN: 3.C

# VALENCIA ROAD AT VALENCIA CREEK AND SPRECKELS DRIVE AT APTOS CREEK BRIDGE EMBANKMENT AND SCOUR PROTECTION





**PROJECT TYPE:** Bridge

**FUNDING STATUS:** Partially Funded

**PROJECT STATUS:** Design and Environmental

LOCATION: Mid County
PLANNING AREA: Aptos

**ESTIMATED COMPLETION DATE:** 12/2022

#### **DESCRIPTION & BACKGROUND:**

The project will consist of providing bridge embankment and scour protection of the abutments of the Valencia Road Bridge at Valencia Creek and the Spreckels Drive Bridge at Aptos Creek.

#### **IMPACT TO OPERATIONS:**

The existing bridges have been identified by Caltrans as having scour issues at the abutments. The project will extend the service life of the bridges and help prevent serious maintenance issues. This will account for a savings of approximately \$30,000 during the remaining life span of the bridge from cost savings of maintenance of the scour issues and possible structural damage.

ESTIMATED PR	OJECT C	OSTS
Initial Estimate	\$	192,500
Preliminary	\$	25,000
Design	\$	30,000
Acquisition	\$	5,000
Construction	\$	160,000
Other	\$	-
Total Estimated Cost	\$	220,000

FUNDING SOUI	FUNDING SOURCES											
Highway Bridge Program	\$	154,928										
State Exchange/Match	\$	25,239										
Public Facilities Fees/RIF/TIF	\$	2,500										
	\$	-										
	\$	-										
	\$	-										
Total Project Funding	\$	182,667										
Funding Not Yet Identified	\$	37,333										

		5 YEAR EXPENDITURE PLAN																
Prior Years			201	.8/19 Act	201	9/20 EAs	2020/21		2021/22		2022/23	2	.023/24	20	24/25	Future `	Years	Total
ĺ	\$	25,239	\$	2,946	\$	2,000	\$ 5,00	0	\$ 5,000	\$	179,815	\$	-	\$	-	\$	0	\$ 220,000

# **PUBLIC WORKS PROJECTS IN DISTRICT 3**



75 Page 119

CIP NUMBER: SW-P-3 SUPERVISORIAL DISTRICT(S): 3

MASTER PROJECT NUMBER: P51842 DISTRICT/CSA: DCSD
OTHER PROJECT NUMBERS: N/A STRATEGIC PLAN: 6.C

# DAVENPORT DRINKING WATER IMPROVEMENTS PHASE III





**PROJECT TYPE:** Water

**FUNDING STATUS:** Pending Grant Approval

**PROJECT STATUS:** In Design

LOCATION: North County

**PLANNING AREA:** North Coast

**ESTIMATED COMPLETION DATE: TBD** 

#### **DESCRIPTION & BACKGROUND:**

This project includes the construction of approximately 320 feet of new water main within Old Coast Road, east of Fair Avenue. The improvements include new domestic water service laterals, water meters, new fire service laterals, and a new fire hydrant. An application for State Water Resources Control Board grant financing has been submitted and is under review.

#### **IMPACT TO OPERATIONS:**

The project replaces an aging existing water main that is undersized to meet the project area's fire service needs. The new water main extends the service life of the water system. The new water meters allow the Davenport County Sanitation District to measure water use for parcels that are currently unmetered. The installation of new water meters would reduce operational costs by approximately \$60,000 over the life expectancy of the new water main.

ESTIMATED PR	OJECT C	OSTS
Initial Estimate	\$	215,000
Preliminary	\$	30,000
Design	\$	25,000
Acquisition	\$	-
Construction	\$	299,700
Other	\$	-
Total Estimated Cost	\$	354,700

FUNDING SOURCES												
State Water Board (pending)	\$	215,000										
	\$	-										
	\$	-										
	\$	-										
	\$	-										
	\$	-										
Total Project Funding	\$	215,000										
Funding Not Yet Identified	\$	139,700										

I		5 YEAR EXPENDITURE PLAN																	
Prior Years 2018/19 Act 201			2019	9/20 EAs	202	0/21		2021/22	:	2022/23	20	23/24	202	4/25	Futu	e Years	Total		
	\$	3,769	\$	-	\$	3,200	\$ 7	70,000	\$	277,731	\$	-	\$	-	\$	-	\$	-	\$ 354,700

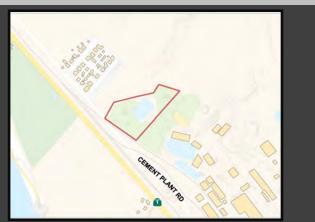
76

CIP NUMBER: SW-P-4 SUPERVISORIAL DISTRICT(S): 3

MASTER PROJECT NUMBER: P51841 DISTRICT/CSA: DCSD
OTHER PROJECT NUMBERS: N/A STRATEGIC PLAN: 4.B

# DAVENPORT RECYCLED WATER PROJECT





PROJECT TYPE: Sanitation
FUNDING STATUS: Fully Funded
PROJECT STATUS: Complete

LOCATION: North County
PLANNING AREA: North Coast

**ESTIMATED COMPLETION DATE:** Complete

#### **DESCRIPTION & BACKGROUND:**

This construction project upgraded the treatment facility to disinfected tertiary treated water, constructed a new storage pond and truck fill station and dredged the existing wastewater storage lagoon.

#### **IMPACT TO OPERATIONS:**

The existing treatment plant used spray fields to discharge treated effluent and when the fields were overly saturated of a new recycled water pond and truck fill station allows for a local farmer to use the recycled water, thus removing the need for the spray fields. Dredging the lagoon allows for approximately 8 feet of additional storage. By dredging the existing lagoon and increasing the wastewater volume capacity of the lagoon by 800,000 gallons the project eliminated any future incident of the lagoon reaching overcapacity and the requiring hauling of the wastewater with a cost between \$20,000 to \$150,000, depending on the duration of rain events.

ESTIMATED PR	OJECIC	.0313
Initial Estimate	\$	4,334,584
Preliminary	\$	598,294
Design	\$	349,933
Acquisition	\$	-
Construction	\$	4,205,257
Other	\$	10,124
Total Estimated Cost	\$	5,163,608

ESTIMATED DECLECT COSTS

FUNDING SOUI	RCES	
DWR Grant	\$	178,662
CDBG Grant	\$	1,395,349
SWRCB Grant	\$	3,165,867
District Funds	\$	423,730
	\$	-
	\$	-
Total Project Funding	\$	5,163,608
Funding Not Yet Identified	\$	-

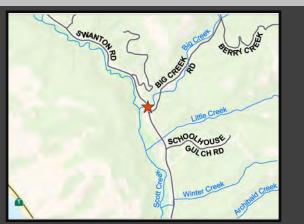
	5 YEAR EXPENDITURE PLAN														
<b>Prior Years</b>	2018/19 Act	2019/20 EAs	2020/21	2021/22	2022/23	2023/24	2024/25	Future Years	Total						
\$ 2,609,959	\$ 2,537,477	\$ 16,173	\$ -	\$ -	\$ -	\$ -	\$ -	\$ -	\$ 5,163,608						

CIP NUMBER: R-P-24 SUPERVISORIAL DISTRICT(S): 3

MASTER PROJECT NUMBER: P49001 DISTRICT/CSA: N/A
OTHER PROJECT NUMBERS: P40394 STRATEGIC PLAN: 3.A

# SWANTON ROAD AT BIG CREEK BRIDGE REPLACEMENT





**PROJECT TYPE:** Bridge

FUNDING STATUS: Partially Funded

**PROJECT STATUS:** Design and Environmental

LOCATION: North County

**PLANNING AREA:** North Coast

**ESTIMATED COMPLETION DATE: 12/2023** 

#### **DESCRIPTION & BACKGROUND:**

This project provides for the replacement of the 80-foot-long Swanton Road Bridge over the Big Creek near the town of Davenport. The bridge is being replaced due to its substandard deck geometry and its vulnerability to scour. The new bridge will be a two-lane, single-span bridge with an improved alignment.

#### **IMPACT TO OPERATIONS:**

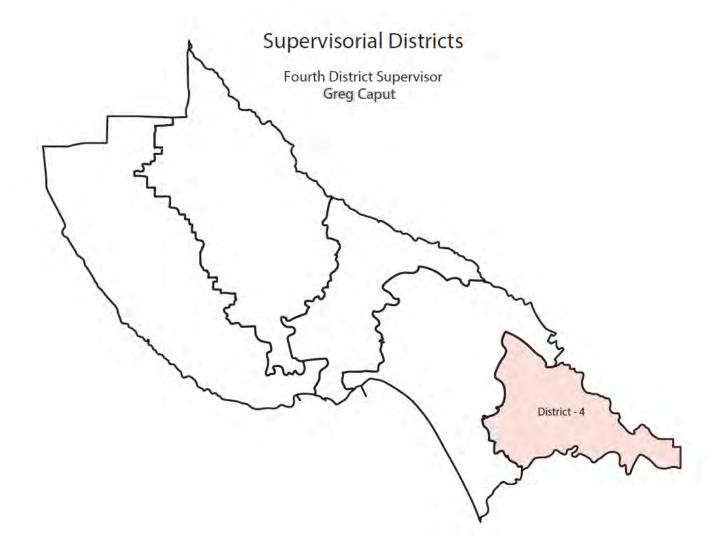
The existing bridge requires periodic maintenance due to poor deck joints, timber bridge posts on railing and scour issues. The new bridge will be virtually maintenance-free for the first 25 years of its service life. This will account for a savings of approximately \$100,000 during this 25-year period from cost savings of maintenance of the deck and major scour issues.

ESTIMATED PROJECT COSTS												
Initial Estimate	\$	2,794,000										
Preliminary	\$	110,000										
Design	\$	440,000										
Acquisition	\$	165,000										
Construction	\$	2,079,000										
Other	\$	-										
Total Estimated Cost	\$	2,794,000										

FUNDING SOURCES											
Highway Bridge Project	\$	2,540,000									
	\$	-									
	\$	-									
	\$	-									
	\$	-									
	\$	-									
Total Project Funding	\$	2,540,000									
Funding Not Yet Identified	\$	254,000									

ĺ	5 YEAR EXPENDITURE PLAN														
Prior Years 2018/19 Act 2019/20 EA		2019/20 EAs	2020/21 2021/22 2022/23			2023/24	2024/25	<b>Future Years</b>	Total						
I	\$ 13,875	\$ 220,707	\$ 383,054	\$ 150,000	\$ 400,000	\$ 1,600,000	\$ 26,364	\$ -	\$ -	\$ 2,794,000					

# **PUBLIC WORKS PROJECTS IN DISTRICT 4**



79 Page 123

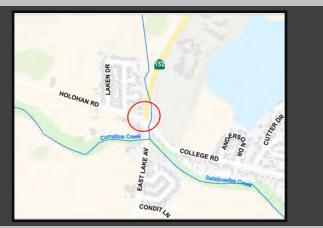
CIP NUMBER: R-P-26 SUPERVISORIAL DISTRICT(S): 4

MASTER PROJECT NUMBER: P40174 DISTRICT/CSA: N/A

**OTHER PROJECT NUMBERS:** P40573, P40288, P22348, P40006 **STRATEGIC PLAN:** 3.A, 3.B, 3.C

# HOLOHAN ROAD AT HIGHWAY 152 INTERSECTION IMPROVEMENTS





**PROJECT TYPE:** Road

FUNDING STATUS: Partially Funded

**PROJECT STATUS:** Design

**LOCATION:** South County

**PLANNING AREA:** Pajaro Valley

**ESTIMATED COMPLETION DATE: 2021** 

#### **DESCRIPTION & BACKGROUND:**

Construct operational and school safety improvements at the intersection of Holohan Road at Highway 152 including: adding a left turn lane, a dedicated right turn lane, and extending existing lanes on the Holohan Road approach, adding a merge lane to Hwy 152 westbound to accommodate the additional left turn lane and pedestrian and bicycle improvements. The project will significantly improve vehicle operations through the intersection and improve safety for bicyclists and pedestrians.

### **IMPACT TO OPERATIONS:**

This project will add additional asphalt to the roadway. However, the new asphalt section will have a service life of approximately 20 years and will not require any significant maintenance for 10 plus years.

ESTIMATED PROJECT COSTS												
Initial Estimate	\$	1,600,000										
Preliminary	\$	605,725										
Design	\$	425,351										
Acquisition	\$	300,000										
Construction	\$	3,198,244										
Other	\$	-										
Total Estimated Cost	\$	4,529,320										

FUNDING SOUR	RCES	
STIP Grant	\$	892,000
RSTX Grant	\$	385,000
Minor A Grant	\$	500,000
Transportation Improv. Fund	\$	87,000
Roadside Improvement Fund	\$	5,000
Road Fund	\$	190,000
Total Project Funding	\$	2,059,000
Funding Not Yet Identified	\$	2,470,320

		5 YEAR EXPENDITURE PLAN														
	Prior Years	2018/19 Act	2019/20 EAs	2020/21	2021/22	2022/23	2023/24	2024/25	<b>Future Years</b>	Total						
ĺ	\$ 820,356	\$ 158,214	\$ 41,076	\$ -	\$ -	\$ -	\$ -	\$ -	\$3,509,674	\$4,529,320						

CIP NUMBER: SW-P-6 SUPERVISORIAL DISTRICT(S): 4

MASTER PROJECT NUMBER: P52623 DISTRICT/CSA: FCSD
OTHER PROJECT NUMBERS: N/A STRATEGIC PLAN: 6.C

# LOS ARBOLES PUMP STATION DRAINAGE IMPROVEMENTS



QUINTA
AMADOR
OMBRA
MELODY LN

KLASSEN LN
DUTCHMAN RD
LITTLEWAY LN

DOERING
LN

PROJECT TYPE: Sanitation
FUNDING STATUS: Fully Funded
PROJECT STATUS: Complete

LOCATION: South County
PLANNING AREA: Pajaro Valley

**ESTIMATED COMPLETION DATE:** Complete

#### **DESCRIPTION & BACKGROUND:**

This project improved drainage at the Los Arboles Pump Station in the Freedom County Sanitation District. Pre-project stormwater entered the pump station's wet well and vaults which could overwhelm the station and cause spills. The project added storm drain inlets as well as culverts to capture and redirect water away from the pump station. The awarded bid came in lower than the expected budget amount of \$200,000.

#### **IMPACT TO OPERATIONS:**

This project has reduced pump run times, thus extending the life of the pumps in this station as well as at the downstream pump station. Additionally, Operations crews will no longer have to sand bag the station or respond frequently during rain events. The probability of a sanitary sewer overflow has been greatly reduced due to these improvements. The drainage improvements reduced the maintenance and operational costs approximately \$4,000 each year.

ESTIMATED PROJECT COSTS											
Initial Estimate	\$	200,000									
Preliminary	\$	-									
Design	\$	5,000									
Acquisition	\$	-									
Construction	\$	148,066									
Other	\$	-									
Total Estimated Cost	\$	153,066									

FUNDING SOURCES											
District Funds	\$	155,000									
	\$	-									
	\$	-									
	\$	-									
	\$	-									
	\$	-									
Total Project Funding	\$	155,000									
Funding Not Yet Identified	\$	-									

	5 YEAR EXPENDITURE PLAN													
Prior Years   2018/19 Act   2019/20 EAs   2020/21   2021/22   2022/23   2023/24   2024/25   Future Years   1									Total					
\$	-	\$ 153,066	\$ -	\$ -	\$ -	\$ -	\$ -	\$ -	\$ -	\$ 153,066				

CIP NUMBER: SW-P-7 SUPERVISORIAL DISTRICT(S): 4

MASTER PROJECT NUMBER: P52635 DISTRICT/CSA: FCSD
OTHER PROJECT NUMBERS: N/A STRATEGIC PLAN: 6.C

# TREMBLEY LANE LIFT STATION PUMP REPLACEMENT/RELOCATION





PROJECT TYPE: Sanitation
FUNDING STATUS: Fully Funded
PROJECT STATUS: Complete

LOCATION: South County
PLANNING AREA: Pajaro Valley

**ESTIMATED COMPLETION DATE:** Complete

#### **DESCRIPTION & BACKGROUND:**

This construction project will replace the existing wet well, pumps, force main, and associated piping and electrical conduits. The new pumps will be installed in a new subsurface wet well to be located in the Trembley Lane roadway, along with a new valve vault and flow meter vault. The existing force main extending from the station to Green Valley Road will be replaced. This project is necessary to improve the reliability and functionality of the sewer system.

#### **IMPACT TO OPERATIONS:**

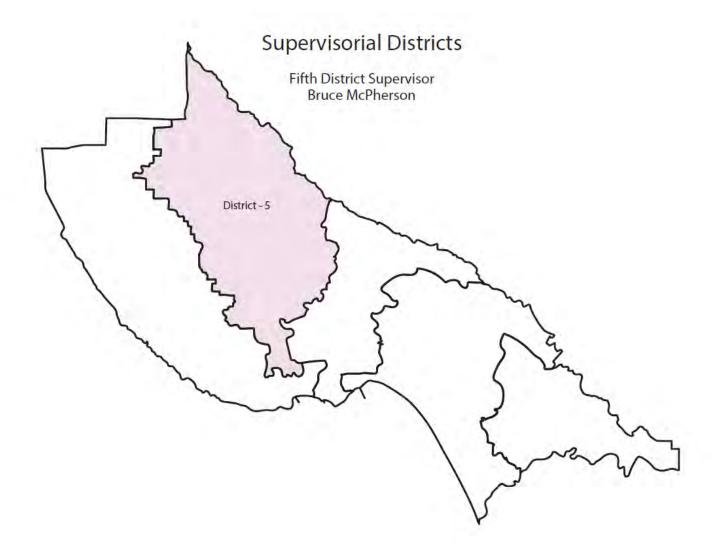
Pre-project the Freedom County Sanitation District operations crew had to modify the system, temporarily, to keep the sewage from overflowing. This fix required close monitoring and crews had to respond to multiple high-water alarms at the facility. This project includes a larger wet well, replaced pumps, and upgrades the system. Operations will no longer have to respond to the alarms caused by the failing system. As the system is new, it will require less maintenance. The improvements to the pump station have decreased the maintenance and operational costs by approximately \$7,000 each year.

ESTIMATED PROJECT COSTS											
Initial Estimate	\$	967,480									
Preliminary	\$	-									
Design	\$	-									
Acquisition	\$	-									
Construction	\$	1,353,682									
Other	\$	-									
Total Estimated Cost	\$	1,353,682									

FUNDING SOURCES											
District Funds	\$	1,353,682									
	\$	-									
	\$	-									
	\$	-									
	\$	-									
	\$	-									
Total Project Funding	\$	1,353,682									
Funding Not Yet Identified	\$	-									

	5 YEAR EXPENDITURE PLAN															
Prior Years 2018		2018/19 Act 2019/20 EAs		19/20 EAs	2020/21 2021/22		2022/23 2023/24		2024/25 F		Future Yea	s Total				
\$	62,562	\$	737,320	\$	553,800	\$ -	\$	-	\$	-	\$	-	\$	-	\$	\$ 1,353,682

# **PUBLIC WORKS PROJECTS IN DISTRICT 5**



83 Page 127

CIP NUMBER: RL-P-4 SUPERVISORIAL DISTRICT(S): 5

MASTER PROJECT NUMBER: P51056 DISTRICT/CSA: 9C

OTHER PROJECT NUMBERS: N/A STRATEGIC PLAN: 4.C, 6.C

# BEN LOMOND TRANSFER STATION LIGHTING RETROFIT PROJECT





**PROJECT TYPE:** Recycling and Solid Waste

**FUNDING STATUS:** Fully Funded **PROJECT STATUS:** Complete

**LOCATION:** North County

**PLANNING AREA:** San Lorenzo Valley

**ESTIMATED COMPLETION DATE:** Complete

#### **DESCRIPTION & BACKGROUND:**

Upgrade lighting inside the transfer station to brighter and more efficient lighting. The lighting system was outdated, dim, and required an upgrade for safety and efficiency. PG&E offered no interest on-bill financing for lighting retrofit projects. Due to the efficiency of the new lighting system, there will not be an increase to our total monthly PG&E bill, and the loan will be completely paid off within 56 months. The loan included \$13,450 incentive from PG&E.

#### **IMPACT TO OPERATIONS:**

The job was completed during business hours, with minimal impact to operations. The estimated annual energy savings per PG&E is \$16,126.40.

Initial Estimate	\$ 100,000
Preliminary	\$ -
Design	\$ -
Acquisition	\$ -
Construction	\$ 73,670
Other	\$ -
Total Estimated Cost	\$ 73,670

FUNDING SOU	RCES	
PG&E On-Bill Financing	\$	87,120
PG&E Incentive	\$	(13,450)
	\$	-
	\$	-
	\$	-
	\$	-
Total Project Funding	\$	73,670
Funding Not Yet Identified	\$	-

				5 YEAR EXPENDITURE PLAN															
Prior Years 2018/19		3/19 Act	201	.9/20 EAs	2020/21 2021/22				2022/23		2023/24		2024/25		Futur	e Years		Total	
\$	-	\$	-	\$	5,262	\$	15,786	\$	15,786	\$	15,786	\$	15,786	\$	5,264	\$	-	\$	73,670

CIP NUMBER: RL-P-2 SUPERVISORIAL DISTRICT(S): 5

MASTER PROJECT NUMBER: P51604 DISTRICT/CSA: 9C

OTHER PROJECT NUMBERS: P51360 STRATEGIC PLAN: 4.B, 6.C

# BEN LOMOND SEDIMENT POND REPAIR





**PROJECT TYPE:** Recycling and Solid Waste

FUNDING STATUS: Fully Funded - Ben Lomond Closure Budget

**PROJECT STATUS:** Complete

**LOCATION:** North County

**PLANNING AREA:** San Lorenzo Valley

**ESTIMATED COMPLETION DATE:** Complete

#### **DESCRIPTION & BACKGROUND:**

This project repaired the existing stormwater discharge sediment pond at the Ben Lomond Landfill. The repair involved removing existing age-deteriorated galvanized pipe and replacing with high-density polyethylene pipe (HDPE), removal and replacement of spillway and hydroseeding of disturbed soil area. There will be a Board action to move additional appropriations to this project to cover the final costs listed below.

#### **IMPACT TO OPERATIONS:**

Project increased capacity of pond and allows increased settling time for sediment to be removed from stormwater before discharging off-site. It also restores ability to manually open valve to discharge settled stormwater as needed between storm events. Restored and properly functioning pond will improve stormwater discharge quality in compliance with the Ben Lomond Transfer Station and Landfill Stormwater Pollution Prevention Plan as required by the State Water Resources Board. This project is considered to be a Best Management Practices (BMPs) and helps to lower costs of maintenance and managing stormwater runoff. Maintaining compliance also saves the potential costs associated with outside litigation and fines from the State.

ESTIMATED PR	OJECT C	OSTS
Initial Estimate	\$	146,500
Preliminary	\$	-
Design	\$	13,000
Acquisition	\$	-
Construction	\$	115,000
Other	\$	9,122
Total Estimated Cost	\$	137,122

FUNDING SOUR	RCES	
CSA 9C	\$	28,796
Gate Revenue	\$	108,326
	\$	-
	\$	-
	\$	-
	\$	-
Total Project Funding	\$	137,122
Funding Not Yet Identified	\$	-

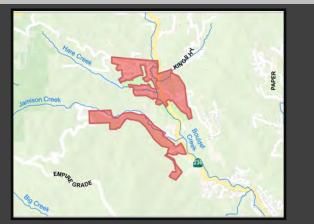
							5	YEAF	R EXPEN	DITU	JRE PLAI	V						
Prio	or Years	20	18/19 Act	2019/2	0 EAs	202	0/21	2021/22		2022/23		2023/24		2024/25		Futur	e Years	Total
\$	2,118	\$	135,004	\$	-	\$	-	\$	-	\$	-	\$	-	\$	-	\$	-	\$ 137,122

CIP NUMBER: CSA-P-2 SUPERVISORIAL DISTRICT(S): 5

MASTER PROJECT NUMBER: P50040 DISTRICT/CSA: CSA 7
OTHER PROJECT NUMBERS: P50042 STRATEGIC PLAN: 6.C

# BOULDER CREEK WASTEWATER TREATMENT PLANT EQUALIZATION TANK AND MIXER REPLACEMENT





PROJECT TYPE: Sanitation
FUNDING STATUS: Fully Funded
PROJECT STATUS: Planning

**LOCATION:** North County

PLANNING AREA: San Lorenzo Valley
ESTIMATED COMPLETION DATE: 05/2021

#### **DESCRIPTION & BACKGROUND:**

The equalization tank is used as a holding basin after the influent leaves the grinder and allows for optimization of the wastewater treatment plant during variation of flows. The equalization tank was designed to include a mixer to mix the equalization effluent and provide a uniform flow and composition to the aeration tank.

#### **IMPACT TO OPERATIONS:**

During high levels of discharge, wastewater is diverted to the equalization tank and is held there before treatment or removed by hauling to prevent a sanitary sewer overflow. Without a mixer in the equalization tank, the grease mats build up. Removing grease mats increases maintenance cost. Replacement of the equalization tank would eliminate the need of hauling wastewater during a rain event or when there are too many solids that could enter the leach pits, putting the treatment plant in violation. Hauling expenses could vary between \$20,000 to \$150,000 depending on the duration of the rain event and how soon the treatment plant could be returned to service.

ESTIMATED PRO	JECT COSTS	
Initial Estimate	\$	325,000
Preliminary	\$	-
Design	\$	-
Acquisition	\$	-
Construction	\$	100,000
Other	\$	225,000
Total Estimated Cost	\$	325,000

FUNDING SOL	JRCES	
CSA 7 Fund Reserves	\$	325,000
	\$	-
	\$	-
	\$	-
	\$	-
	\$	-
Total Project Funding	\$	325,000
Funding Not Yet Identified	\$	-

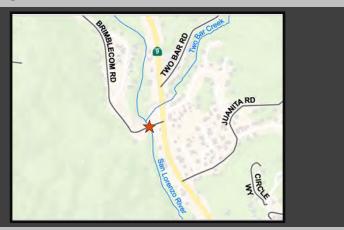
					5 YEAR EXPENDITURE PLAN														
<b>Prior Years</b>		ears	2018/19 Act		2019/20 EAs		2020/21	2021/22		2022/23		2023/24		202	4/25	Future	e Years	Total	
	\$	-	\$	-	\$	-	\$ 325,000	\$	-	\$	-	\$	-	\$	-	\$	-	\$	325,000

CIP NUMBER: R-P-27 SUPERVISORIAL DISTRICT(S): 5

MASTER PROJECT NUMBER: P48047 DISTRICT/CSA: N/A
OTHER PROJECT NUMBERS: N/A STRATEGIC PLAN: 3.A

# BRIMBLECOM ROAD AT SAN LORENZO RIVER BRIDGE REPLACEMENT





**PROJECT TYPE:** Bridge

**FUNDING STATUS:** Partially Funded **PROJECT STATUS:** Preliminary Design

**LOCATION:** North County

PLANNING AREA: San Lorenzo Valley
ESTIMATED COMPLETION DATE: 12/2025

#### **DESCRIPTION & BACKGROUND:**

The project will replace the 105-foot-long single-lane, steel treadway bridge north of the Town of Boulder Creek. The bridge is being replaced due to its substandard deck geometry and corrosion issues on the steel members. The new bridge will be a two-lane, single-span post-tensioned concrete box girder bridge with improved roadway approaches.

#### **IMPACT TO OPERATIONS:**

The existing bridge requires considerable amount of maintenance from crews due to the spalling concrete deck and timber walkways. The new bridge will be virtually maintenance-free for the first 25 years of its service life. This will account for a savings of approximately \$75,000 during this 25-year period from cost savings of continual maintenance and replacement of boards of the timber walkways and railings as well as the savings from not having to perform maintenance on the deck.

ESTIMATED PRO	JLC I C	.0313
Initial Estimate	\$	3,020,600
Preliminary	\$	110,000
Design	\$	506,000
Acquisition	\$	110,000
Construction	\$	2,294,600
Other	\$	-
Total Estimated Cost	\$	3,020,600

FUNDING SOU	RCES	
Highway Bridge Program	\$	2,746,000
Local Road Funds	\$	20,000
	\$	-
	\$	-
	\$	-
	\$	-
Total Project Funding	\$	2,766,000
Funding Not Yet Identified	\$	254,600

								5`	YEA	AR EXPEN	DIT	TURE PLAI	N					
	Prio	r Years	2018	/19 Act	2019	/20 EAs	20	020/21	2021/22		2022/23		2023/24		2024/25		<b>Future Years</b>	Total
I	\$	2,173	\$	-	\$	-	\$	20,000	\$	50,000	\$	50,000	\$	50,000	\$	50,000	\$ 2,798,427	\$ 3,020,600

CIP NUMBER: R-P-28 SUPERVISORIAL DISTRICT(S): 5

MASTER PROJECT NUMBER: P40375 DISTRICT/CSA: N/A
OTHER PROJECT NUMBERS: N/A STRATEGIC PLAN: 3.C

# CONFERENCE DRIVE AT ZAYANTE CREEK BRIDGE SCOUR MITIGATION





**PROJECT TYPE:** Bridge

FUNDING STATUS: Partially Funded

**PROJECT STATUS:** Design and Environmental

**LOCATION:** North County

PLANNING AREA: San Lorenzo Valley

**ESTIMATED COMPLETION DATE:** 12/2022

#### **DESCRIPTION & BACKGROUND:**

This project will repair scour that has developed under an existing pier footing on the Conference Drive Bridge at Zayante Creek. Construction will consist of building a concrete cutoff wall in the front of the existing footing and repairing the scoured area.

#### **IMPACT TO OPERATIONS:**

County crews must currently monitor the scour hole after major storm events. The project will repair the current scour damage as well as prevent future scour to the footing. This will account for a savings of approximately \$30,000 during the remaining life span of the bridge from cost savings of maintenance of the scour issues and possible structural damage.

ESTIMATED PROJECT COSTS												
Initial Estimate	\$	454,300										
Preliminary	\$	75,000										
Design	\$	75,000										
Acquisition	\$	55,000										
Construction	\$	338,800										
Other	\$	-										
Total Estimated Cost	\$	543,800										

FUNDING SOURCES													
Highway Bridge Program	\$	413,000											
	\$	1											
	\$	-											
	\$	-											
	\$	-											
	\$	-											
Total Project Funding	\$	413,000											
Funding Not Yet Identified	\$	130,800											

		5 YEAR EXPENDITURE PLAN														
Prior Years   2018/19 Act   2019/20 EAs   2020/21   2021/22					2021/22	2022/23	2023/24	2024/25	Future Years Total							
	\$ 81,210	\$ -	\$ 2,992	\$ 5,000	\$ 15,000	\$ 439,598	\$ -	\$ -	\$ -	\$ 543,800						

CIP NUMBER: R-P-29 SUPERVISORIAL DISTRICT(S): 5

MASTER PROJECT NUMBER: P40596 DISTRICT/CSA: N/A
OTHER PROJECT NUMBERS: N/A STRATEGIC PLAN: 3.C

# EAST ZAYANTE ROAD AT ZAYANTE CREEK CONCRETE BRIDGE SPALL REPAIR





**PROJECT TYPE:** Bridge

FUNDING STATUS: Partially Funded

**PROJECT STATUS:** Design and Environmental

**LOCATION:** North County

PLANNING AREA: San Lorenzo Valley

**ESTIMATED COMPLETION DATE:** 12/2022

#### **DESCRIPTION & BACKGROUND:**

This project will repair the existing bridge on East Zayante Road at Zayante Creek. The repair will involve chipping away loose materials to get to sound concrete in spalled areas, sandblasting the rebar to remove corrosion, painting a zinc-rich primer onto the exposed rebar, then patching the concrete with a fast-set mortar or other concrete suitable for the application.

#### **IMPACT TO OPERATIONS:**

The bridge has considerable spalling in need of repair before more considerable structural damage occurs to the bridge affecting its serviceability. The project will extend the service life of the bridge. This will account for a savings of approximately \$30,000 during the remaining life of the bridge cost savings of continual maintenance of the deck spalling and possibly future structural damage.

ESTIMATED PR	OJECT CO	OSTS									
Initial Estimate	\$	100,000									
Preliminary	\$	50,000									
Design	\$	20,000									
Acquisition	\$	-									
Construction	\$	71,500									
Other	\$	-									
Total Estimated Cost	\$	141,500									

FUNDING SOURCES											
Highway Bridge Program	\$	79,677									
Local Road Funds	\$	10,323									
	\$	-									
	\$	-									
	\$	-									
	\$	-									
Total Project Funding	\$	90,000									
Funding Not Yet Identified	\$	51,500									

	5 YEAR EXPENDITURE PLAN																	
Pr	ior Years	201	8/19 Act	2019/	/20 EAs	20	020/21	:	2021/22		2022/23	2	023/24	202	24/25	Futu	re Years	Total
\$	42,517	\$	5,445	\$	2,000	\$	10,000	\$	5,000	\$	76,538	\$	-	\$	-	\$	-	\$ 141,500

CIP NUMBER: R-P-30 SUPERVISORIAL DISTRICT(S): 5

MASTER PROJECT NUMBER: P40150 DISTRICT/CSA: N/A
OTHER PROJECT NUMBERS: N/A STRATEGIC PLAN: 3.A

# EITHER WAY AT SAN LORENZO RIVER BRIDGE REPLACEMENT





**PROJECT TYPE:** Bridge

**FUNDING STATUS:** Partially Funded

**PROJECT STATUS:** Design and Environmental

**LOCATION:** North County

PLANNING AREA: San Lorenzo Valley

**ESTIMATED COMPLETION DATE: 12/2025** 

#### **DESCRIPTION & BACKGROUND:**

This project will replace the 59-foot-long Either Way Bridge over the San Lorenzo River, north of Boulder Creek. The bridge is being replaced due to substandard geometry and structural deficiency. The project will consist of completely replacing the narrow, load-limited, single-lane bridge with a new two-lane bridge to meet current standards.

#### **IMPACT TO OPERATIONS:**

The existing bridge needs annual maintenance to the deck and timber walkway as well as addressing scour issues. The new bridge will be virtually maintenance-free for the first 25 years of its service life. This will account for a savings of approximately \$50,000 during this 25-year period from cost savings of continual maintenance and replacement of boards of the timber walkways and railings as well as the savings from not having to perform maintenance on the deck.

LOTHWITCHEDTING	71.0	000.0
Initial Estimate	\$	2,325,400
Preliminary	\$	110,000
Design	\$	209,000
Acquisition	\$	220,000
Construction	\$	1,786,400
Other	\$	-
Total Estimated Cost	\$	2,325,400

FUNDING SOU	RCES	
Highway Bridge Program	\$	2,114,000
State Exchange/Match	\$	9,651
Local Roads Match	\$	158,101
	\$	-
	\$	-
	\$	-
Total Project Funding	\$	2,281,752
Funding Not Yet Identified	\$	43,648

		5 YEAR EXPENDITURE PLAN														
Prior Years 2018/19 Act			2019/20 EAs	:	2020/21		2021/22		2022/23		2023/24	2024/25	<b>Future Years</b>	Total		
	\$ 159,613	\$	2,880	\$ 5,453	\$	50,000	\$	50,000	\$	75,000	\$	150,000	\$ -	\$ 1,832,454	\$ 2,325,400	

CIP NUMBER: R-P-31 SUPERVISORIAL DISTRICT(S): 5

MASTER PROJECT NUMBER: P40353 DISTRICT/CSA: N/A
OTHER PROJECT NUMBERS: N/A STRATEGIC PLAN: 3.A

# FERN DRIVE AT SAN LORENZO RIVER BRIDGE REPLACEMENT





**PROJECT TYPE:** Bridge

FUNDING STATUS: Partially Funded

**PROJECT STATUS:** Design and Environmental

**LOCATION:** North County

PLANNING AREA: San Lorenzo Valley

**ESTIMATED COMPLETION DATE: 12/2023** 

#### **DESCRIPTION & BACKGROUND:**

This project will replace the 72-foot-long Fern Drive Bridge over the San Lorenzo River near Boulder Creek. The bridge is being replaced due to its substandard geometry and structural deficiency. The project will replace the narrow single-lane bridge with a two-lane single-span concrete box girder bridge to meet current standards and improved roadway approaches.

#### **IMPACT TO OPERATIONS:**

The bridge has numerous maintenance issues that require attention from County crews annually. The new bridge will be virtually maintenance-free for the first 25 years if its service life. This will account for a savings of approximately \$50,000 during this 25-year period from cost savings of continual maintenance and replacement of boards of the timber walkways and railings as well as the savings from not having to perform maintenance on the deck.

•	
Initial Estimate	\$ 2,344,100
Preliminary	\$ 90,000
Design	\$ 500,000
Acquisition	\$ 200,000
Construction	\$ 2,012,800
Other	\$ -
Total Estimated Cost	\$ 2,802,800

FUNDING SOU	IRCES	
Highway Bridge Program	\$	2,548,000
State Exchange/Match	\$	23,450
Local Road Funds	\$	231,350
	\$	-
	\$	-
	\$	-
Total Project Funding	\$	2,802,800
Funding Not Yet Identified	\$	-

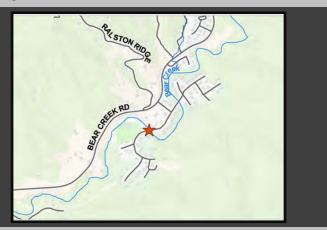
	5 YEAR EXPENDITURE PLAN														
<b>Prior Years</b>		2018/19 Act		2019/20 EAs	2020/21	2021/22		:	2022/23	2023/24		2024/25	2024/25 Future Years		Total
\$	316,012	\$ 3,03	6	\$ 224,265	\$ 50,000	\$ 2	250,000	\$	1,800,000	\$	159,507		\$	0	\$ 2,802,800

CIP NUMBER: R-P-32 SUPERVISORIAL DISTRICT(S): 5

MASTER PROJECT NUMBER: P40352 DISTRICT/CSA: N/A
OTHER PROJECT NUMBERS: N/A STRATEGIC PLAN: 3.A

# FOREST HILL DRIVE AT BEAR CREEK BRIDGE REPLACEMENT





**PROJECT TYPE:** Bridge

FUNDING STATUS: Partially Funded

**PROJECT STATUS:** Design and Environmental

**LOCATION:** North County

PLANNING AREA: San Lorenzo Valley

**ESTIMATED COMPLETION DATE: 12/2023** 

#### **DESCRIPTION & BACKGROUND:**

This project will replace the 70-foot-long Forest Hill Drive Bridge over Bear Creek northeast of the Town of Boulder Creek. The bridge is being replaced due to its structural deficiency. The new bridge will be a two-lane single-span concrete slab bridge to meet current design standards.

### **IMPACT TO OPERATIONS:**

The bridge has numerous deck spalling issues requiring crews to periodically make repairs. There are also scour problems at the abutments that need attention from County forces every few years. The new bridge will be virtually maintenance-free for the first 25 years of its service life. This will account for a savings of approximately \$30,000 during this 25-year period from cost savings of continual maintenance of the deck and railings as well as scour issues.

ESTIMATED PRO	JEC I	CUSIS
Initial Estimate	\$	2,179,100
Preliminary	\$	110,000
Design	\$	203,500
Acquisition	\$	110,000
Construction	\$	1,755,600
Other	\$	-
Total Estimated Cost	\$	2,179,100

ESTIMATED DECLECT COSTS

FUNDING SOU	RCES	
Highway Bridge Program	\$	1,981,000
State Exchange/Match	\$	7,140
Local Road Funds	\$	143,777
	\$	1
	\$	-
	\$	-
Total Project Funding	\$	2,131,917
Funding Not Yet Identified	\$	47,183

						5 YEAR EXPENDITURE PLAN														
F	Prior Years	2018	3/19 Act	2019/20 EA	;	2020/21 2021/22				2022/23	2023/24 2024/2		024/25	Fut	ure Years	Total				
\$	150,173	\$	4,730	\$ 8,214	\$	50,000	\$	50,000	\$	200,000	\$1,700,000	\$	-	\$	15,984	\$2,179,100				

CIP NUMBER: R-P-33 SUPERVISORIAL DISTRICT(S): 5

MASTER PROJECT NUMBER: P48042 DISTRICT/CSA: N/A

OTHER PROJECT NUMBERS: N/A STRATEGIC PLAN: 3.A, 3.C

# LA MADRONA DRIVE GUARDRAIL REPLACEMENT





**PROJECT TYPE:** Traffic Safety **FUNDING STATUS:** Fully Funded **PROJECT STATUS:** Complete

LOCATION: North County
PLANNING AREA: Carbonera

**ESTIMATED COMPLETION DATE:** Complete

#### **DESCRIPTION & BACKGROUND:**

This project is to design and construct a new guardrail on La Madrona Drive at 0.2 miles south of Silverwood Drive and new guardrail at the location of existing substandard guardrail on La Madrona Drive near Via Vinca.

### **IMPACT TO OPERATIONS:**

The existing guardrail is in very poor condition requiring maintenance crews to make difficult repairs on substandard rails that in many instances are infeasible to repair. The new rail will be constructed to meet current standards and should last many years with little maintenance required. This project will save \$2,000 in maintenance costs. Final project costs are being reconciled with the completion of the project.

ESTIMATED PR	OJECT C	OSTS
Initial Estimate	\$	352,000
Preliminary	\$	20,000
Design	\$	45,000
Acquisition	\$	-
Construction	\$	303,044
Other	\$	-
Total Estimated Cost	\$	368,044

FUNDING SOUR	RCES	
HSIP Grant	\$	194,578
Road Fund	\$	173,466
	\$	-
	\$	-
	\$	-
	\$	-
Total Project Funding	\$	368,044
Funding Not Yet Identified	\$	-

						5	ΥE	AR EXPEN	DI٦	TURE PLAN	I							
Prior Years   2018/19 Act   2019/20 EAs   2020/21							2021/22	/22 2022/23 2023/24 2024/25 Future Years To								Total		
\$	9,478	\$	98,920	\$	259,646	\$ -	\$	-	\$	-	\$	-	\$	-	\$	0	\$	368,044

CIP NUMBER: R-P-34 SUPERVISORIAL DISTRICT(S): 5

MASTER PROJECT NUMBER: P40576 DISTRICT/CSA: N/A
OTHER PROJECT NUMBERS: P40396 STRATEGIC PLAN: 3.A

# LARKSPUR STREET AT SAN LORENZO RIVER BRIDGE REPLACEMENT





**PROJECT TYPE:** Bridge

FUNDING STATUS: Partially Funded

**PROJECT STATUS:** Design and Environmental

**LOCATION:** North County

PLANNING AREA: San Lorenzo Valley

**ESTIMATED COMPLETION DATE: 12/2023** 

#### **DESCRIPTION & BACKGROUND:**

The project will replace the Larkspur Street Bridge over the San Lorenzo River in the Town of Brookdale. The bridge is being replaced due to its substandard deck geometry and being scour critical. The project will consist of completely replacing the existing narrow one-lane structure and roadway approaches with a two-lane bridge and standard bridge approaches.

### **IMPACT TO OPERATIONS:**

The timber railing requires continual maintenance by County maintenance personnel. The bridge also has scour issues beneath pier walls that will require major maintenance if the bridge is not replaced. The new bridge will be virtually maintenance-free for the first 25 years of its service life. This will account for a savings of approximately \$30,000 during this 25-year period from cost savings of continual maintenance of the deck and railings as well as scour issues.

ESTIMATED PR	OJECT	.0313
Initial Estimate	\$	4,189,900
Preliminary	\$	110,000
Design	\$	423,500
Acquisition	\$	660,000
Construction	\$	2,996,400
Other	\$	-
Total Estimated Cost	\$	4,189,900

ECTIMATED DECLECT COCTS

FUNDING SOU	RCES	
Highway Bridge Program	\$	3,809,000
State Exchange/Match	\$	10,336
Local Road Funds	\$	146,550
	\$	-
	\$	-
	\$	-
Total Project Funding	\$	3,965,886
Funding Not Yet Identified	\$	224,014

							5 \	5 YEAR EXPENDITURE PLAN														
	Prior Years 2018/19 Act		/19 Act	2019/20 EAs			2020/21 2021/22			2022/23 2023/2			2024/25			ture Years	Total					
I	\$ 166,936	\$	15,998	\$	24,031	\$	50,000	\$	50,000	\$	750,000	\$3,000,000	\$	-	\$	132,935	\$4,189,900					

CIP NUMBER: R-P-35 SUPERVISORIAL DISTRICT(S): 5

MASTER PROJECT NUMBER: P40148 DISTRICT/CSA: N/A
OTHER PROJECT NUMBERS: N/A STRATEGIC PLAN: 3.A

# LOMPICO ROAD AT LOMPICO CREEK BRIDGE REPLACEMENT





**PROJECT TYPE:** Bridge

**FUNDING STATUS:** Partially Funded

**PROJECT STATUS:** Design and Environmental

**LOCATION:** North County

PLANNING AREA: San Lorenzo Valley

**ESTIMATED COMPLETION DATE: 12/2023** 

#### **DESCRIPTION & BACKGROUND:**

This project will replace the 21-foot-long Lompico Road Bridge over Lompico Creek at Creekwood Drive, north of the Town of Felton. The bridge is being replaced due to its substandard geometry and structural deficiency. The new bridge will be a single-span, concrete slab bridge to meet current standards and improve fish passage.

### **IMPACT TO OPERATIONS:**

The existing bridge requires continual maintenance due to scour issues at the bridge and roadway approach retaining wall. The bridge railing has also been hit many times requiring crews to make repairs and replace members. The new bridge will be virtually maintenance-free for the first 25 years of its service life. This will account for a savings of approximately \$30,000 during this 25-year period from cost savings of continual maintenance of the deck and railings as well as scour issues.

ESTIMATED PRO	JECT C	OSTS
Initial Estimate	\$	2,046,440
Preliminary	\$	110,000
Design	\$	312,400
Acquisition	\$	50,600
Construction	\$	1,573,440
Other	\$	-
Total Estimated Cost	\$	2,046,440

FUNDING SOU	IRCES	
Highway Bridge Program	\$	1,860,400
	\$	-
	\$	-
	\$	-
	\$	-
	\$	-
Total Project Funding	\$	1,860,400
Funding Not Yet Identified	\$	186,040

			5 YEAR EXPENDITURE PLAN															
Prior Years 2018/19 Act		2019/20 EAs 2020/21			2021/22 2022/23			2023/24 2024/25			Fut	ture Years	Total					
	\$	46,974	\$	7,143	\$	6,023	\$	75,000	\$	50,000	\$	100,000	\$1,600,000	\$	-	\$	161,300	\$ 2,046,440

CIP NUMBER: R-P-58 SUPERVISORIAL DISTRICT(S): 5

MASTER PROJECT NUMBER: P40662 DISTRICT/CSA: N/A
OTHER PROJECT NUMBERS: N/A STRATEGIC PLAN: 3.A

# PLEASANT WAY AT SAN LORENZO RIVER BRIDGE REPLACEMENT





**PROJECT TYPE:** Bridge

**FUNDING STATUS:** Partially Funded **PROJECT STATUS:** Preliminary Design

**LOCATION:** North County

PLANNING AREA: San Lorenzo Valley
ESTIMATED COMPLETION DATE: 12/2025

#### **DESCRIPTION & BACKGROUND:**

The project will replace the 57-foot-long single-lane, steel pontoon bridge north of the Town of Boulder Creek. The bridge is being replaced due to its substandard deck geometry and corrosion issues on the steel members. The new bridge will be a two-lane, single-span post-tensioned concrete box girder bridge with improved roadway approaches.

### **IMPACT TO OPERATIONS:**

The existing bridge requires considerable amount of maintenance from crews due to the spalling concrete deck and timber walkways. The new bridge will be virtually maintenance-free for the first 25 years of its service life. This will account for a savings of approximately \$50,000 during this 25-year period form cost savings of continual maintenance and replacement of boards of the timber walkways railings as well as the savings from not having to perform maintenance on the deck.

ESTIMATED PRO	JECT C	OSTS
Initial Estimate	\$	4,114,000
Preliminary	\$	100,000
Design	\$	532,500
Acquisition	\$	1,100,000
Construction	\$	2,381,500
Other	\$	-
Total Estimated Cost	\$	4,114,000

FUNDING SOURCES											
Highway Bridge Program	\$	3,740,000									
	\$	-									
	\$	-									
	\$	-									
	\$	-									
	\$	-									
Total Project Funding	\$	3,740,000									
Funding Not Yet Identified	\$	374,000									

	5 YEAR EXPENDITURE PLAN															
Prior Years 2		2018/19	Act	2019/20 EAs	2	2020/21		2021/22		2022/23		2023/24	2024/25	<b>Future Years</b>	Total	
\$	-		\$	,	\$ 5,000	\$	75,000	\$	150,000	\$	200,000	\$	200,000	\$1,000,000	\$ 2,484,000	\$ 4,114,000

CIP NUMBER: R-P-36 **SUPERVISORIAL DISTRICT(S): 5** 

**MASTER PROJECT NUMBER: P40307 DISTRICT/CSA:** N/A **OTHER PROJECT NUMBERS: N/A STRATEGIC PLAN: 3.A** 

### **QUAIL HOLLOW ROAD AT ZAYANTE CREEK BRIDGE REPLACEMENT**





PROJECT TYPE: Bridge

FUNDING STATUS: Partially Funded

**PROJECT STATUS:** Design, Environmental, and Right-of-Way

**LOCATION: North County** 

**PLANNING AREA:** San Lorenzo Valley

**ESTIMATED COMPLETION DATE: 12/2023** 

### **DESCRIPTION & BACKGROUND:**

This project will replace the 84-foot-long Quail Hollow Road Bridge over Zayante Creek, northeast of the Town of Felton. The bridge is being replaced due to its substandard geometry and structural deficiency. The new bridge will be a two-lane, single-span concrete box girder with improved roadway approaches.

### **IMPACT TO OPERATIONS:**

The existing bridge requires constant maintenance to the spalling concrete deck, roadway approaches, and the timber railing which has been hit many times. The new bridge will be virtually maintenance-free for the first 25 years of its service life. This will account for a savings of approximately \$60,000 during this 25-year period from cost savings of continual maintenance of the deck and railings as well as scour issues.

Initial Estimate	\$ 3,599,200
Preliminary	\$ 110,000
Design	\$ 550,000
Acquisition	\$ 550,000
Construction	\$ 2,587,200
Other	\$ -
Total Estimated Cost	\$ 3,797,200

**ESTIMATED PROJECT COSTS** 

FUNDING SOURCES											
Highway Bridge Program	\$	2,860,876									
State Exchange/Match	\$	6,500									
Local Road Funds	\$	458,402									
	\$	-									
	\$	-									
	\$	-									
Total Project Funding	\$	3,325,778									
Funding Not Yet Identified	\$	471,422									

		5 YEAR EXPENDITURE PLAN																														
ı	Prior Years	2018/19 Act		2018/19 Act		2018/19 Act		2018/19 Act		2018/19 Act		2018/19 Act		2018/19 Act		2018/19 Act		2018/19 Act		2018/19 Act   2019/20 EAs		2020/21 2021/22			2022/23 2023/24			20	24/25	Futi	ure Years	Total
\$	458,402	\$ :	2,528	\$	38,609	\$	-	\$	40,000	\$	500,000	\$ 2,700,000	\$	-	\$	57,661	\$3,797,200															

CIP NUMBER: R-P-37 SUPERVISORIAL DISTRICT(S): 5

MASTER PROJECT NUMBER: P40154 DISTRICT/CSA: N/A
OTHER PROJECT NUMBERS: N/A STRATEGIC PLAN: 3.A

# RANCHO RIO AVENUE AT NEWELL CREEK BRIDGE REPLACEMENT





**PROJECT TYPE:** Bridge

**FUNDING STATUS:** Partially Funded

**PROJECT STATUS:** Design and Environmental

**LOCATION:** North County

PLANNING AREA: San Lorenzo Valley

**ESTIMATED COMPLETION DATE: 12/2023** 

#### **DESCRIPTION & BACKGROUND:**

This project will replace the 38-foot-long Rancho Rio Avenue Bridge over Newell Creek in Ben Lomond. The bridge is being replaced due to its substandard deck geometry and abutment scour. The project will consist of completely replacing the existing, narrow one-lane bridge with a two-lane bridge and improved roadway approaches.

### **IMPACT TO OPERATIONS:**

The existing bridge requires maintenance from County crews to the spalling concrete deck and the timber walkways. The bridge also has scour issues at the abutments requiring attention. The new bridge will be virtually maintenance-free for the first 25 years of its service life. This will account for a savings of approximately \$40,000 during this 25-year period from cost savings of continual maintenance and replacement of boards of the timber walkways and railings as well as the savings from not having to perform maintenance on the deck.

Initial Estimate	\$ 1,843,600
Preliminary	\$ 82,500
Design	\$ 148,500
Acquisition	\$ 275,000
Construction	\$ 1,337,600
Other	\$ -
Total Estimated Cost	\$ 1,843,600

**ESTIMATED PROJECT COSTS** 

FUNDING SOURCES											
Highway Bridge Program	\$	1,676,000									
State Exchange/Match	\$	7,294									
Local Road Funds	\$	138,115									
	\$	-									
	\$	-									
	\$	-									
Total Project Funding	\$	1,821,409									
Funding Not Yet Identified	\$	22,191									

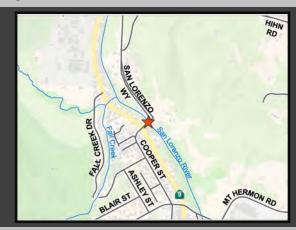
I		5 YEAR EXPENDITURE PLAN														
	Prior Years 2018/19 Act		2019/20 EAs		2020/21 2021/22		2022/23 2023/24		2	2024/25	<b>Future Years</b>		Total			
	\$ 147,531	\$	10,781	\$ 9	9,994	\$ 50,000	\$	50,000	\$	200,000	\$1,200,000	\$	150,000	\$	25,294	\$ 1,843,600

CIP NUMBER: R-P-38 SUPERVISORIAL DISTRICT(S): 5

MASTER PROJECT NUMBER: P40172 DISTRICT/CSA: N/A
OTHER PROJECT NUMBERS: N/A STRATEGIC PLAN: 3.A

# SAN LORENZO WAY AT SAN LORENZO RIVER BRIDGE REPLACEMENT





**PROJECT TYPE:** Bridge

FUNDING STATUS: Fully Funded PROJECT STATUS: 2021 Construction

**LOCATION:** North County

PLANNING AREA: San Lorenzo Valley
ESTIMATED COMPLETION DATE: 12/2021

#### **DESCRIPTION & BACKGROUND:**

The project will replace the San Lorenzo Way Bridge, over San Lorenzo River in Felton. The bridge is being replaced due to its substandard load capacity, deck geometry, approach alignment and structural deficiency. The project will consist of completely replacing the existing one-lane structure and roadway approaches with a two-lane clear span concrete box girder bridge and standard bridge approaches.

### **IMPACT TO OPERATIONS:**

Timber bridge deck on existing bridge requires maintenance workers to do work on the bridge multiple times per year. The timber railing also gets damaged often, requiring members to be replaced. The new bridge will be virtually maintenance-free for the first 25 years of its service life. This will account for a savings of approximately \$100,000 during this 25-year period from cost savings of continual maintenance and replacement of the timber decking and railings.

ESTIMATED PRO	JECT (	COSTS
Initial Estimate	\$	3,396,800
Preliminary	\$	165,000
Design	\$	600,000
Acquisition	\$	150,000
Construction	\$	5,309,357
Other	\$	
Total Estimated Cost	\$	6,224,357

FUNDING SOU	RCES	
Highway Bridge Program	\$	6,095,000
SB1	\$	51,235
State Exchange/Match	\$	13,719
	\$	1
	\$	-
	\$	-
Total Project Funding	\$	6,159,954
Funding Not Yet Identified	\$	64,403

		5 YEAR EXPENDITURE PLAN														
	Prior Years	2018/19 Ad	2019/20 EAs	2020/21	2021/22	2022/23	2023/24	2024/25	<b>Future Years</b>	Total						
9,	938,678	\$ 170,753	\$ 433,011	\$ 2,000,000	\$ 2,500,000	\$ -	\$ -	\$ -	\$ 181,915	\$ 6,224,357						

CIP NUMBER: R-P-57 SUPERVISORIAL DISTRICT(S): 5

MASTER PROJECT NUMBER: P40661 DISTRICT/CSA: N/A
OTHER PROJECT NUMBERS: N/A STRATEGIC PLAN: 3.A

# TWO BAR ROAD AT TWO BAR CREEK BRIDGE REHABILITATION



LAND ON THE PROPERTY OF THE PR

**PROJECT TYPE:** Bridge

**FUNDING STATUS:** Partially Funded **PROJECT STATUS:** Preliminary Design

**LOCATION:** North County

PLANNING AREA: San Lorenzo Valley ESTIMATED COMPLETION DATE: 12/2025

#### **DESCRIPTION & BACKGROUND:**

The project will rehabilitate and widen the 31-foot-long single-lane, steel treadway bridge north of the Town of Boulder Creek. The bridge is being rehabilitated due to its substandard deck geometry and corrosion issues on the steel members. The rehabilitated bridge will be a two-lane, single-span bridge to meet current design standards with improved roadway approaches.

### **IMPACT TO OPERATIONS:**

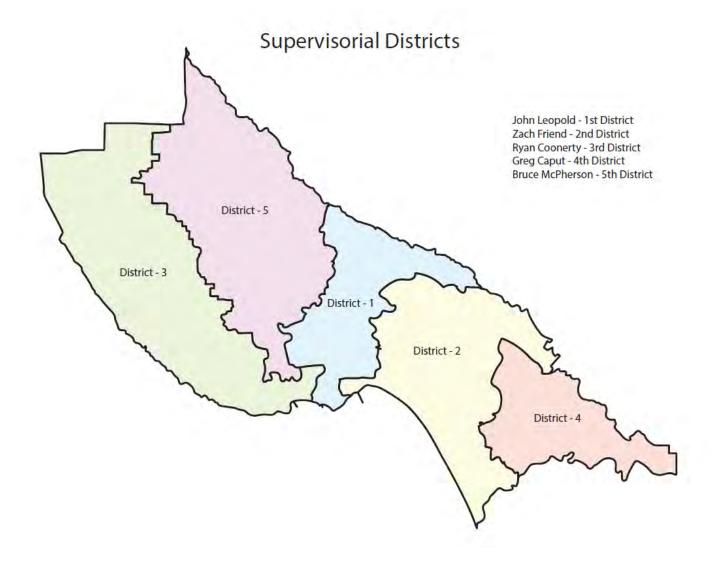
The existing bridge requires considerable amount of maintenance from crews due to the spalling concrete deck and scour issues. The rehabilitated bridge will be virtually maintenance-free for the next 25 years. This will account for a savings of approximately \$30,000 during this 25 year period form cost savings of continual maintenance of the deck and railings as well as scour issues to keep occurring.

ESTIMATED PROJECT COSTS										
Initial Estimate	\$	1,865,600								
Preliminary	\$	75,000								
Design	\$	294,000								
Acquisition	\$	110,000								
Construction	\$	1,386,000								
Other	\$	-								
Total Estimated Cost	Ś	1.865.000								

FUNDING SOURCES									
Highway Bridge Program	\$	1,696,000							
	\$	-							
	\$	-							
	\$	-							
	\$	-							
	\$	-							
Total Project Funding	\$	1,696,000							
Funding Not Yet Identified	\$	169,000							

	5 YEAR EXPENDITURE PLAN																	
Prior Years 2018/19 Act 2019/20 EAs		2020/21 2021/22 2022/23			2023/24 2024/25			024/25	<b>Future Years</b>	Total								
\$	_		\$	-	\$	5,000	\$	75,000	\$	50,000	\$	50,000	\$	50,000	\$	50,000	\$1,585,000	\$ 1,865,000

### **PUBLIC WORKS DISASTER RECOVERY PROJECTS**



CIP NUMBER: Various SUPERVISORIAL DISTRICT(S): All

MASTER PROJECT NUMBER: Various DISTRICT/CSA: N/A

OTHER PROJECT NUMBERS: N/A STRATEGIC PLAN: 3.A, 3.C

# MARCH 2011 STORM DAMAGE VARIOUS PROJECTS





**PROJECT TYPE:** Disaster Recovery **FUNDING STATUS:** Fully Funded

**PROJECT STATUS:** Construction, Design, and Environmental

**LOCATION:** Countywide

**PLANNING AREA:** Countywide

**ESTIMATED COMPLETION DATE: Various** 

### **DESCRIPTION & BACKGROUND:**

The County experienced a number of damaged sites during the March 2011 storm event to the roadway system. Emergency Proclamations were approved for funding of these sites through the Federal Highways Administration (FHWA) with insurance covering the local roads. Most of the sites have been repaired and the others currently in the design and environmental phase.

### **IMPACT TO OPERATIONS:**

The multiple sites need to be protected from further damage requiring extensive amount of time from County resources. The repaired sites will require very little maintenance from County forces once completed.

ESTIMATED INC	CO313	
Initial Estimate	\$	18,750,000
Preliminary	\$	950,000
Design	\$	3,750,000
Acquisition	\$	500,000
Construction	\$	13,550,000
Other	\$	-
Total Estimated Cost	\$	18,750,000

**ESTIMATED PROJECT COSTS** 

FUNDING SOURCES										
Federal HWY Admin. (FHWA)	\$	1,400,000								
Insurance	\$	17,350,000								
	\$	-								
	\$	-								
	\$	-								
	\$	-								
Total Project Funding	\$	18,750,000								
Funding Not Yet Identified	\$	-								

	5 YEAR EXPENDITURE PLAN											
<b>Prior Years</b>	2018/19 Act	2019/20 EAs	2020/21	2021/22	2022/23	2023/24	2024/25	<b>Future Years</b>	Total			
\$14,347,667	\$1,146,382	\$ 883,630	\$ 120,000	\$ 1,000,000	\$ 1,000,000	\$ -	\$ -	\$ 252,321	\$18,750,000			

CIP NUMBER: Various SUPERVISORIAL DISTRICT(S): All

MASTER PROJECT NUMBER: Various DISTRICT/CSA: N/A

OTHER PROJECT NUMBERS: N/A STRATEGIC PLAN: 3.A, 3.C

# 2016 STORM DAMAGE VARIOUS PROJECTS





**PROJECT TYPE:** Disaster Recovery **FUNDING STATUS:** Partially Funded

**PROJECT STATUS:** Construction, Design, and Environmental

**LOCATION:** Countywide

**PLANNING AREA:** Countywide

**ESTIMATED COMPLETION DATE: Various** 

### **DESCRIPTION & BACKGROUND:**

The County experienced a number of damaged sites during 2016 storms to the roadway system. Emergency Proclamations were approved for funding of these sites through the Federal Highways Administration (FHWA) and the California Office of Emergency Services (CalOES). Funding approval has been secured for these sites with many of the sites having been repaired already and the others currently in the design and environmental phase.

### **IMPACT TO OPERATIONS:**

The multiple sites need to be protected from further damage requiring extensive amount of time from County resources. The repaired sites will require very little maintenance from County forces once completed.

ESTIMATED PROJECT COSTS											
Initial Estimate	\$	9,025,000									
Preliminary	\$	200,000									
Design	\$	2,200,000									
Acquisition	\$	50,000									
Construction	\$	6,575,000									
Other	\$	-									
Total Estimated Cost	\$	9,025,000									

FUNDING SOURCES										
Federal HWY Admin. (FHWA)	\$	1,500,500								
CalOES	\$	5,705,500								
General Fund Loan	\$	1,819,000								
	\$	-								
	\$	-								
	\$	-								
Total Project Funding	\$	9,025,000								
Funding Not Yet Identified	\$	-								

	5 YEAR EXPENDITURE PLAN											
Prior Years 2018/19 Act 2019/20 EAs			2020/21	2021/22	2022/23	2023/24	2024/25	<b>Future Years</b>	Total			
\$1,537,754	\$ 756,608	\$ 1,375,523	\$ 719,000	\$ 2,500,000	\$ 1,500,000	\$ -	\$ -	\$ 636,115	\$ 9,025,000			

CIP NUMBER: Various SUPERVISORIAL DISTRICT(S): All

MASTER PROJECT NUMBER: Various

DISTRICT/CSA: N/A

OTHER PROJECT NUMBERS: N/A STRATEGIC PLAN: 3.A, 3.C

# WINTER 2017 STORM DAMAGE VARIOUS PROJECTS





**PROJECT TYPE:** Disaster Recovery **FUNDING STATUS:** Partially Funded

**PROJECT STATUS:** Various stages of Construction and Design

**LOCATION:** Countywide

**PLANNING AREA:** Countywide

**ESTIMATED COMPLETION DATE: Various** 

### **DESCRIPTION & BACKGROUND:**

The County experienced a significant amount of damage from winter 2017 storms to the roadway system. Emergency Proclamations were approved for funding of these sites through the Federal Highways Administration (FHWA), the Federal Emergency Management Agency (FEMA), and the California Office of Emergency Services (CalOES). There were over 200 sites damaged during the storms that are in need of repair throughout the County.

### **IMPACT TO OPERATIONS:**

The multiple sites will need to be protected from further damage requiring extensive amount of time from County resources. The repaired sites will require very little maintenance from County forces once completed.

ESTIMATED PROJECT COSTS								
Initial Estimate	\$	110,000,000						
Preliminary	\$	2,200,000						
Design	\$	22,000,000						
Acquisition	\$	2,200,000						
Construction	\$	83,600,000						
Other	\$	-						
Total Estimated Cost	\$	110,000,000						

FUNDING SOURCES										
Federal Hwy Admin (FHWA)	\$	49,576,800								
FEMA	\$	40,500,000								
CalOES	\$	14,942,400								
SB1	\$	4,980,800								
	\$	-								
	\$	-								
Total Project Funding	\$	110,000,000								
Funding Not Yet Identified	\$	-								

I		5 YEAR EXPENDITURE PLAN											
I	Prior Years 2018/19 Act 2019/20 EAs		2020/21	2021/22	2022/23	2023/24	2024/25	<b>Future Years</b>	Total				
I	\$ 24,029,843	\$10,163,709	\$ 8,318,807	\$ 25,274,000	\$22,000,000	\$ 15,000,000	\$4,500,000	\$ -	\$ 713,641	\$ 110,000,000			

### **2011 Storm Projects**

CIP#	Project #	Sup. District	Project Name	Status	Anticipated Year of Construction	Original Damage Estimate	2019/20 EAs	2020/21 Budget
S2011-P-1	P79082	5	2011 Nelson Rd Slide	Completed	2015	\$1,500,000	\$12,380	\$0
S2011-P-2	P79088	5	2011 March Bean Creek PM 1.00	Completed	2019	\$650,000	\$423,762	\$0
S2011-P-3	P79092	5	2011 March Felton Empire PM 2.58 ER20EO(011)	Completed	2018	\$400,000	\$142,636	\$0
S2011-P-4	P79104	5	2011 March Mt Charlie Rd PM 3.63	60% design, right of way needed	2022	\$733,000	\$10,790	\$40,000
S2011-P-5	P79121	1	2011 March Mt View PM .44	95% design, permits / right of way needed	2021	\$214,000	\$9,775	\$50,000
S2011-P-6	P79143	2	2011 March Eureka Cyn Rd PM .36 ER20E0(010)	Completed	2019	\$290,000	\$250,108	\$0
S2011-P-7	P79144	5	2011 March Glenwood Dr PM .21 ER20E0(012)	Completed	2018	\$395,000	\$3,146	\$0
S2011-P-8	P79146	2	2011 March Main St PM 1.10 ER20E0(014)	Geotech complete, 30% design	2023	\$660,000	\$0	\$30,000
S2011-P-9	P79139	2	2011 March Trout Gulch Rd PM 2.74	Geotech complete, 30% design	2022	\$336,000	\$12,455	\$0
Note: Proje	cts that hav	e fundin	g for landscape maintenance only are not included ir	this list.		\$5,178,000	\$286,274	\$120,000

### **2016 Storm Projects**

CIP#	Project #	Sup. District	Project Name	Status	Anticipated Year of Construction	Original Damage Estimate	2019/20 EAs	2020/21 Budget
S2016-P-1	P79175	5	2016 March East Zayante Rd PM 6.63	Bids open in April	2020	\$200,000	\$321,817	\$70,000
S2016-P-2	P79176	2	2016 March Eureka Canyon Rd PM 4.28	Design and environmental	2023	\$180,600	\$1,000	\$0
S2016-P-3	P79177	5	2016 March Glenwood Drive PM 0.90	Geotech complete, 30% design	2022	\$532,000	\$11,033	\$75,000
S2016-P-4	P79178	5	2016 March Kings Creek Rd PM 2.28	Geotech complete, 30% design	2022	\$258,700	\$0	\$0
S2016-P-5	P79179	5	2016 March Kings Creek Rd PM 0.96	Geotech complete, 30% design	2021	\$1,070,000	\$10,504	\$60,000
S2016-P-6	P79181	5	2016 March Mt. Charlie Rd PM 2.47	95% design, utility relocation needed	2022	\$792,000	\$57,048	\$80,000
S2016-P-7	P79173	5	2016 March China Grade PM 0.62	Completed	Completed	\$61,200	\$2,452	\$0
S2016-P-8	P79174	4	2016 March Coward Rd at Address 275	2020 Construction Schedule	2020	\$45,000	\$0	\$10,000
S2016-P-9	P79182	2	2016 March Rider Rd PM 0.80	95% design, permits needed	2021	\$610,000	\$36,651	\$80,000
S2016-P-10	P79183	2	2016 March Rider Rd PM 0.07	95% design, permits needed	2021	\$525,000	\$34,865	\$75,000
S2016-P-11	P79184	2	2016 March Trout Gulch Rd PM 2.53	60% design, right of way needed	2022	\$220,000	\$49,360	\$60,000
S2016-P-12	P40695	5	2016 March Lompico Road .75	Design and environmental	2023	\$340,000	\$34,360	\$0
S2016-P-13	P79185	2	2016 March Valencia School Rd PM 0.39	95% design, permits needed	2021	\$290,000	\$10,000	\$50,000
S2016-P-14	P79186	5	2016 March W. Hilton Drive at Everest Street	Completed	Completed	\$453,800	\$13,887	\$4,000
S2016-P-15	P79187	1	2016 March Schulties Rd PM 1.14	30% design	2023	\$130,000	\$0	\$25,000
S2016-P-16	P79188	1	2016 March Schulties Rd PM 1.29	Preliminary design	2024	\$250,000	\$0	\$0
S2016-P-17	P79189	1	2016 March Vine Hill Rd PM 1.96	60% design, small project	2021	\$78,000	\$2,298	\$50,000
S2016-P-18	P79191	5	2016 March Bear Creek Rd PM 2.14	Preliminary design	2023	\$220,000	\$5,000	\$0
S2016-P-19	P79199	5	2016 Storm E. Zayante Road PM 5.01	95% design, permits needed	2021	\$623,000	\$25,411	\$80,000
S2016-P-20	P76604	2	Cabrillo College Drive PM 0.5	Completed	Completed	\$136,900	\$745	\$0
S2016-P-21	P76603	1	Glen Haven Road PM 0.81	Construction	2020	\$700,000	\$676,389	\$0
S2016-P-22	P76605	1	Soquel San Jose PM 5.36	Completed	Completed	\$528,408	\$23,663	\$0
S2016-P-23	P76606	5	Jamison Creek Road PM 1.61	In Design *	2023	\$220,000	\$59,040	\$0

<sup>\*</sup> Time Extension may be required Project Totals: \$8,464,608 \$1,375,523 \$719,000

### 2017 Storm Projects - FEMA

													m Pro	,,,,,,,,,,,,,,,,,,,,,,,,,,,,,,,,,,,,,,,														
Notes	Force Account Labor	Awaiting obligation, geotech in progress	Survey complete, 65% PS&E in process anticipated 6/20	Survey complete, 65% PS&E in process anticipated 10/19, waiting approval of version request	Survey complete, geotech report complete	Survey complete, geotech report complete	Survey complete, geotechnical drilling complete, PW version request sent to FEMA	65% design complete	Survey complete, 65% PS&E in process anticipated 11/20	Culvert damage needs to be assessed	65% PS&E complete	Being advertised in March	Ready to advertise in April	Funding by FEMA and SB1	Funding by FEMA and SB1	Denied by FEMA, next steps TBD	Survey complete, 65% PS&E in process anticipated 6/20	Advertising in March	Survey complete, 65% PS&E in process anticipated 6/20	Environmental studies in process	Scope of Work analysis complete (FEMA vs DPW), significant differences between FEMA SOW and County's scope	Survey complete, geotech report in process	Survey complete, geotech report in process	Funding by FEMA and SB1	Funding by FEMA and SB1	Survey complete	Survey complete	Funding by FEMA and SB1
2020/21 Budget	\$5,000	\$20,000	\$25,000	\$25,000	\$20,000	\$10,000	\$160,000	\$5,000	\$0	\$0	\$50,000	\$1,200,000	\$300,000	\$5,000	\$0	\$0	\$15,000	\$750,000	\$15,000	\$3,000	0\$	\$20,000	\$50,000	\$5,000	\$0	\$10,000	\$5,000	\$0
2019/20 EAs	\$212	\$26,304	\$50,799	\$8,394	\$17,824	\$6,110	\$209,485	\$9,055	\$2,004	66\$	\$30,250	\$70,882	\$45,742	\$189	\$4,754	0\$	\$6,475	\$71,498	\$9,889	\$7,162	\$12,947	\$16,096	\$1,581	\$8,577	66\$	\$31,085	\$142	\$512
Expenses to Date	\$1,561	\$26,007	\$53,673	\$31,160	\$76,326	\$32,231	\$74,332	\$80,665	\$430,798	\$3,369	\$99,814	\$245,730	\$108,250	\$4,074	\$6,625	\$3,594	\$20,111	\$129,546	\$38,590	\$8,198	\$14,488	\$37,392	\$29,968	\$14,605	\$7,374	\$40,194	\$13,694	\$5,294
Obligated or Pending Funding	\$11,773	\$101,043	\$526,656	\$54,841	\$226,544	\$161,680	\$738,975	\$392,305	\$265,084	\$3,884	\$866,184	\$2,069,247	\$411,932	\$55,013	696'08\$	0\$	\$341,036	\$916,868	\$82,384	\$43,992	\$13,274	\$150,713	\$233,899	\$39,575	\$4,679	\$323,034	\$35,192	\$13,011
Original Damage Estimate	\$216,603	\$498,561	\$1,073,023	\$429,198	\$252,272	\$0	\$0	\$343,030	\$105,482	\$45,416	\$970,497	\$2,158,808	\$434,409	\$90,744	\$93,580	\$305,464	\$337,632	\$1,650,587	\$699,546	\$70,717	\$190,000	\$524,172	\$888,566	\$153,308	\$79,047	\$373,910	\$58,842	\$496,257
Anticipated Year of Construction	2022	2023	2022	2022	2022	2022	2022	2022	2023	2022	2022	2020	2020	2024	2024	Denied	2022	2020	2022	2022	2023	2021	20211	2024	2024	2022	2022	2024
Status	In Design	In Design	In Design	In Design	In Design	In Design	In Design	In Design	In Design	In Design	In Design	In Design	In Design	In Design	In Design	In Design	In Design	In Design	In Design	In Design	In Design	In Design	In Design	In Design	In Design	In Design	In Design	In Design
Project Details	Slipout - $30'L \times 15'W \times 10'T$ , install MSW wall	Slipout 20x30x3	Slipout - 75'L $\times$ 12'D, install soldier pile wall	40' L x 20' D slipout edge road/shoulder	Slipout	Slipout	Slipout - $50^{\circ}L \times 25^{\circ}D$ , install soldier pile wall	Slipout, install soldier pile wall	Damage to existing retaining structure	Culvert failure	Slipout	Slipout 100 x 19	22' L slipout, install cribwall, pavement repair, AC dike, drainage system	Road undermined by Aptos Creek	Downdrain repair	20' L slipout and failed downdrain	Slipout - $20^{\circ}L \times 20^{\circ}D$ , install soldier pile wall	54' L slipout, install pier lagging wall, pavement repair, AC dike, guard rail	Slipout - $60^{\circ}L \times 15^{\circ}D$ , install soldier pile wall	Minor slipout of existing RSP and oversize drain	Failed 36-inch culvert due to storm flows	Slipout - 50x15'	Large Slipout near cross culvert	Slipout- 25'L x 15'D, install soldier pile wall	. Sinkhole	Slipout - 42'L x 10'D, install soldier pile wall	Slipout - 20x15	Flooding due to sediment in creek
Project Name	Morrell Road PM 0.50 PW00437	Paper Mill Road Address 3559 PW01040	Miller Cutoff Road PM 0.49 PW00459	Mt. Bache Road PM 0.14 PW00438	Jarvis Road PM 1.02, 1.04, 1.07 PW00029	Jarvis Road PM 0.64 PW00024	Old Santa Cruz Hwy PM 1.01 PW00485	Prescott Road PM 0.52 PW00988	Schulties Road PM 1.14 PW00661	Jarvis Road PM 1.66 PW00028	Schulties Road PM 2.05 PW00340	Glen Haven Road PM 2.27 PW00705	Cox Road PM 1.93 PW00084	Moosehead Drive, Hainline to Stephen PW00026	Seacliff Drive PM 0.56 PW01362	Cox Road @ Valencia Road PM 0.00 PW00431	Loma Prieta Ave PM 2.82 PW01080	Cox Road PM 2.03 PW00283	Loma Prieta Way PM 3.33 PW00435	Rider Road PM 0.38 PW00486	San Andreas Road PM 2.14 PW01102	Trout Gulch Road PM 1.85 PW00529	Trout Gulch Road PM 1.90 PW00530	Merk Road PM 1.10 PW00963	Pleasant Valley Road PM 0.98 PW00304 Sinkhole	Porter Gulch PM 0.33 PW00706	Siesta Drive PM 0.04 PW00361	Spring Valley Road PM .18 PW00660
Sup. District	П	1	1	₩	11	1	н	н	п	1	н	1	2	2	2	2	7	7	7	2	7	2	7	2	7	2	2	2
Project #	P76798	P76757	P76564	P76751	P76556	P76538	P76753	P76759	P76534	P76558	P76573	P76735	P76553	P76549	P76806	P76778	P76746	P76552	P76747	P76802	P76853	P76814	P76705	P76748	P76570	P76758	P76765	P76704
CIP#	S2017-P-129	S2017-P-130	S2017-P-133	S2017-P-134	S2017-P-147	S2017-P-148	S2017-P-154	S2017-P-157	S2017-P-158	S2017-P-166	S2017-P-171	S2017-P-4	S2017-P-123	S2017-P-124	S2017-P-125	S2017-P-127	S2017-P-128	S2017-P-132	S2017-P-138	S2017-P-143	S2017-P-144	S2017-P-145	S2017-P-146	S2017-P-152	S2017-P-155	S2017-P-156	S2017-P-159	S2017-P-160

### 2017 Storm Projects - FEMA

# dID	Project #	Sup. District	Project Name	Project Details	Status	Anticipated Year of	Original Damage	Obligated or Pending	Expenses to Date	2019/20 EAs	2020/21 Budget	Notes
S2017-P-161	P76812	2	Trout Gulch Road PM 1.16 PW00488	Slipout - 40'x20'	In Design	2021	\$571,582	\$620,106	\$35,261	\$13,925	\$20,000	Survey complete, geotech
S2017-P-162	P76813	2	Trout Gulch Road PM 1.18 PW01004	Broken downdrain & slipout	In Design	2021	\$432,984	\$29,252	\$9,011	\$10,621	\$20,000	Survey in process, geotech report in process
S2017-P-163	P76709	2	Valencia School Road PM 0.35 PW00966	Slipout with fallen tree	In Design	2021	\$1,042,761	\$1,041,626	\$156,700	\$44,491	\$50,000	65% PS&E complete
S2017-P-164	P76730	2	Cathedral Drive PM 1.21 PW00817	Slipout shoulder embankment	In Design	2021	\$498,384	\$542,529	\$114,534	\$38,249	\$30,000	95% PS&E in process
S2017-P-169	P76761	2	Redwood Road PM 0.15 PW00707	50' L x 17' D slipout road edge/shoulder embankment next to creek	In Design	2022	\$755,375	\$807,071	\$22,353	\$15,006	\$15,000	30% plans, geotech nearly complete
S2017-P-170	P76702	2	Redwood Road PM 0.38 & 0.40 PW00971	0.38-Slipout, 0.40 failed concrete block wall to large culvert	In Design	2022	\$888,478	\$779,899	\$26,962	\$10,642	\$10,000	Survey complete, 30% plans, geotech nearly complete
S2017-P-172	P76706	7	Trout Gulch Road PM 2.36 PW01406	Small slipout at fallen oak tree	In Design	2020	\$135,496	\$26,296	\$5,150	\$20,081	\$50,000	County Crews to repair early summer 2020
S2017-P-174	P76541	2	Lower Highland Way PM 0.34 PW00294	65'L x 25' D slipout, repair with soldier t pile wall w/ tiebacks & RSP and road repair	In Design	2023	\$773,513	\$931,088	\$44,292	\$32,349	\$30,000	Funding by FEMA and SB1
S2017-P-175	P76701	7	Redwood Road PM 0.29, 031, 033 PW00908	0.29-Cracking Settling Roadway, 0.31- slipout, 0.33-failed 12" culvert	In Design	2022	\$2,566,160	\$2,534,527	\$47,369	\$21,205	\$10,000	Survey complete, 30% plans, geotech nearly complete
S2017-P-176	P76542	7	Redwood Road PM 0.23 PW00339	35'L $\times$ 15' H slipout, repair with crib wall and road repair	In Design	2022	\$494,604	\$540,404	\$20,728	\$13,374	\$20,000	Survey complete, 30% plans, geotech nearly complete
S2017-P-181	P76544	2	Trout Gulch Road PM 3.05 (PM 3.03) PW00265	Slipout	In Design	2021	\$571,137	\$104,524	\$12,624	\$15,272	\$40,000	Survey complete, geotech RFP in process
S2017-P-180	P76543	т	Swanton Road PM 3.00 PW00264	60' L slipout, install pier/lagging wall, pavement repair, AC dike, drainage system, guard rail	In Design	2023	\$658,629	\$808,538	\$59,804	\$40,371	\$40,000	65% design expected 10/20
S2017-P-98	P76578	m	Swanton Road PM 0.72 Culvert PW00350	Failure culvert and headwall	In Design	2022	\$820,000	\$188,687	\$373,697	\$43,120	\$50,000	Survey complete, waiting obligation
S2017-P-136	P76586	4	Gaffey Road PM 0.03, 0.04, & 0.08 PW00955	Slipout	In Design	2022	\$668,884	\$87,958	\$9,524	\$2,215	\$10,000	Scope of Work analysis complete (FEMA vs DPW)
S2017-P-165	P76738	4	Green Valley Road PM 1.85 PW00452	Large sinkhole due to culvert failure due to flooding	In Design	2021	\$629,095	\$674,362	\$57,129	\$10,636	\$25,000	Survey complete drainage study complete, 30% Plans complete, biological report underway
S2017-P-126	P76550	Ŋ	Bean Creek Road PM 2.10 PW00282	Slipout - 48'L x 15'D, install soldier pile wall	In Design	2021	\$658,942	\$87,102	\$46,493	\$11,752	\$30,000	Survey complete, geotech report delivered 12/18, version request submitted
S2017-P-131	P76545	ī	West Park Avenue PM 0.80 PW00267	15' L slipout, install pier/lagging wall, pavement repair, AC dike, drainage system, erosion control	In Design	2022	\$420,540	\$537,487	\$20,331	\$16,225	\$15,000	Survey complete
S2017-P-137	P76537	ιΩ	40' L slipout, install pier lagging wal Hubbard Gulch Road PM 0.80 PW00031 pavement repair, AC dike, drainage system, erosion control	40' L slipout, install pier lagging wall, L pavement repair, AC dike, drainage system, erosion control	In Design	2021	\$498,137	\$429,230	\$35,593	\$36,713	\$400,000	90% design complete
S2017-P-142	P76852	2	Old Bear Creek Road PM 0.01 PW00815 Slipout	Slipout	In Design	2020	\$600,312	\$608,608	\$82,691	\$5,010	\$25,000	Advertising in March
S2017-P-149	P76594	S	Kings Creek Road PM 1.65 PW00027	Broken downdrain & slipout - Install gabion baskets or RSP, backfill and reinstall HDPE SD	In Design	2022	\$55,000	\$6,517	\$6,804	\$2,099	\$5,000	Funded by FEMA and SB1
S2017-P-150	P76559	25	Kings Creek Road PM 3.03 PW00576	18' L slipout, install soldier pile wall, guard rail, pavement repair, erosion control	In Design	2022	\$325,758	\$360,330	\$50,474	\$26,783	\$20,000	Survey and geotech complete
S2017-P-151	P76540	25	Little Basin Road PM 0.64 PW00288	35' L slipout, pier lagging wall, AC dike, drainage system, pavement repair, erosion control	In Design	2021	\$407,210	\$456,086	\$110,408	\$37,805	\$100,000	65% PS&E complete
S2017-P-153	P76568	2	Nelson Road PM 0.43 Slipout PW00117	Slipout	In Design	2024	\$422,706	\$373,799	\$42,134	\$27,081	\$5,000	Recently received approval for appeal
S2017-P-167	P76795	2	Little Basin Road PM 0.85 PW00434	Slipout	In Design	2021	\$901,545	\$901,545	\$119,778	\$17,266	\$40,000	65% PS&E complete
S2017-P-173	P76797	2	Lorenzo Avenue Address 12415 PW00592	Slipout & culvert repair	In Design	2020	\$230,834	\$335,253	\$91,461	\$44,860	\$350,000	Nearly ready to advertise, waiting on permits

### 2017 Storm Projects - FEMA

											)1/ St			Jee												
Notes	Temporary repairs completed	Advertising in March	Survey and geotech complete, PW version request approved, waiting for obligation package	Awaiting obligation	Funded by FEMA and SB1	Awaiting obligation, geotech in progress	Next steps TBD	Project being awarded with construction starting early May	Construction nearly complete	Construction nearly complete	Project being awarded with construction starting early May	Construction nearly complete	Project being advertised, construction to begin in May	Funded by FEMA and SB1	Funded by FEMA and SB1	Funded by FEMA and SB1	Funded by FEMA and SB1	Funded by FEMA and SB1	Funded by FEMA and SB1	Funded by FEMA and SB1	Funded by FEMA and SB1	Funded by FEMA and SB1	Funded by FEMA and SB1	Funded by FEMA and SB1	Funded by FEMA and SB1	Funded by FEMA and SB1
2020/21 Budget	\$100,000	\$550,000	\$20,000	\$15,000	\$25,000	\$25,000	\$0	\$370,000	\$10,000	\$10,000	\$400,000	\$5,000	\$950,000	\$0	\$0	\$0	\$0	\$0	\$0	\$0	\$0	\$0	\$0	\$0	\$0	\$0
2019/20 EAs	\$24,997	\$44,171	\$10,869	\$21,409	\$43,046	\$25,568	\$279	\$36,943	\$433,338	\$454,589	\$40,096	\$484,130	\$32,825	\$11,233	0\$	\$1,137	06\$	\$40,439	0\$	0\$	\$0	\$124	\$0	\$0	\$50,733	\$156
Expenses to Date	\$426,603	\$67,765	\$58,483	\$18,884	\$114,637	\$174,533	\$35,440	\$67,138	\$246,993	\$245,163	\$87,810	\$400,020	\$114,707	\$67,620	\$174,546	\$271,293	\$172,144	\$42,283	\$160,215	\$51,313	\$8,872	\$7,233	\$29,188	\$42,003	\$51,434	\$366,796
Obligated or Pending Funding	\$497,148	\$955,530	\$16,729	\$559,374	\$385,466	\$679,614	\$0	\$396,134	\$1,559,524	0\$	\$844,533	\$340,487	\$1,129,843	\$214,949	\$21,722	\$282,084	\$81,715	\$58,949	\$12,918	\$48,264	\$15,851	\$17,845	\$11,331	\$15,036	\$57,761	909'06\$
Original Damage Estimate	\$650,000	\$748,547	\$662,245	\$444,836	\$316,474	\$581,330	\$583,337	\$362,711	\$1,470,770	\$0	\$792,594	\$328,274	\$961,347	\$293,235	\$141,788	\$862,998	\$137,357	\$328,593	\$44,082	\$588,733	\$249,369	\$109,886	\$32,540	\$65,134	\$86,756	\$546,769
Anticipated Year of Construction	2022	2020	2021		2023	2023	Denied	2020	2020	2020	2020	2020	2020	Completed	Completed	Completed	Completed	Completed	Completed	Completed	Completed	Completed	Completed	Completed	Completed	Completed
Status	In Design	In Design	In Design	In Design	In Design	Future	Denied	Construction	Construction	Construction	Construction	Construction	Bidding	Completed	Completed	Completed	Completed	Completed	Completed	Completed	Completed	Completed	Completed	Completed	Completed	Completed
Project Details	Road washout due to clogged culvert/flooding	Slipout - 70'L $\times$ 20'D, install soldier pile wall	100' L slipout, install stitch pile wall, underdrain, AC pavement &dike, guard rail, erosion control	Slipout - 55'L x 15'D - install crib wall	25' L slipout, install cribwall, guard rail, AC dike	Slipout - 102' L - install stitch pile wall	Cracking road - Install soldier pile wall 150' L x 6' tall w/ french drain	30' Long slipout adjacent to existing cribwall	Slipout - 55'L x 18'D, install soldier pile wall	Slipout - 58'L $\times$ 15'D, install soldier pile wall	70' L slipout	Cracking road - 42' L x 8' D, soldier pile wall	Slipout 100 x 200 x 17	Slipout - 30'L x 10'D, install soldier pile wall	Sinkhole at storm drain outfall	Slipout - $90^{\circ}L \times 24^{\circ}D$ , install earth backfill	Slipout - 75'L x 15'D, install soldier pile wall	Slipout - $30'L \times 10'D$ , install soldier pile wall	Road was uplifted due to large diameter fallen eucalyptus tree	Slipout, structure excavation and backfil, 18" culvert, guardrail, AC pavement, dike, erosion control and revegetation	Remove and reset culvert, excavation, backfill, base layer and asphalt	Severe rutting and erosion	Sinkhole at bridge abutment	Cribwall undermined at bridge abutment	Slipout 70' long x 4' deep with failed culvert	Slipout on edge of road
Project Name	Nelson Road PM 0.44	Two Bar Road PM 1.13 PW00443	Kings Creek Road PM 3.16 PW00284	Lockhart Gulch PM 0.24 PW00446	Lompico Road PM 2.38 PW00591 SZSC05C	Morrell Road PM 0.14 & 0.15 PW00436 Slipout - 102' L - install stitch pile wall	River Road - Boulder Creek PM 0.28	Spanish Ranch Road PM 0.20 PW00489	Stetson Road PM 1.08 PW00439	Stetson Road PM 1.20 PW00439	Spanish Ranch Road PM 0.37 PW00487	Alta Via Road PM 0.42 PW00444	Schulties Road PM 0.51 PW00767	Jarvis Road PM 1.47 PW00030	Rockview Drive Storm Drain Outfall PW01017	Skyland Road PM 2.41 PW00964	Skyland Road PM 2.49 PW01105	Jarvis Road PM 0.15 PW00590	Fairway Drive @ Maretta Drive PW00946	Huntington Drive PM 0.55 PW00589	Bear Valley Road PM 0.20 PW00938	Buzzard Lagoon Road PM 2.45 PW00816	Green Valley Road PM 1.98 PW00957	Green Valley Road PM 3.25 PW01078	Peckham Road PM 0.18 PW00587	Canham Road PM 0.52 (PM 0.50) PW00555
Sup. District	2	Ŋ	Ŋ	2	2	₽	Ŋ	1	н	н	н	ro	н	н	н	н	н	н	П	2	7	2	4	4	4	rv
Project #	P76546	P76725	P76560	P76796	P76719	P76750	P76804	P76809	P76771	P76811	P76810	P76775	P76764	P76557	P76703	P76766	P76767	P76794	P76818	P76743	P76847	P76776	P76739	P76740	P76846	P76533
# dID	S2017-P-6	S2017-P-182	S2017-P-183	S2017-P-184	S2017-P-5	S2017-P-139	S2017-P-3	S2017-P-177	S2017-P-178	S2017-P-179	S2017-P-186	S2017-P-122	S2017-P-185	S2017-P-101	S2017-P-103	S2017-P-108	S2017-P-109	S2017-P-110	S2017-P-111	S2017-P-107	S2017-P-116	S2017-P-119	S2017-P-105	S2017-P-106	S2017-P-115	S2017-P-99

### 2017 Storm Projects - FEMA

\$0 Funded by FEMA and SB1 \$0 Funded by FEMA and SB1 \$0 Funded by FEMA and SB1 \$15,000 Funded by FEMA and SB1	Funded by FEMA and SB1	Funded by FEMA and S81 Funded by FEMA and S81 OO Funded by FEMA and S81	Funded by FEMA and SB1	000 Funded by FEMA and SB1		Funded by FEMA and SB1	Denied by FEMA - SB1 Funded	Funded by FEMA and SB1	Funded by FEMA and SB1	Funded by FEMA and SB1	Funded by FEMA and SB1	Funded by FEMA and SB1	Funded by FEMA and SB1	Funding by FEMA and SB1	Funded by SB1	Funded by SB1	000'
\$ \$ \$0				0\$ 0		0\$	0\$	0\$	01 \$0	0\$ 06	73 \$0	0\$ 66	0\$ 68	05 \$10,000	98 \$0	3 \$0	648 \$6,613,000
\$183		\$1,042	\$1,638	\$1,340	\$5,901	\$47	0\$	\$510	\$149,301	\$169,090	\$67,173	\$115,599	\$109,089	\$694,705	\$46,598	\$4,943	\$4,328,648
	\$175,834	\$243,744	\$32,255	\$119,918	\$183,463	\$127,420	\$169,552	\$302,564	\$173,061	\$167,702	\$78,665	\$107,872	\$115,892	\$955,480	\$5,615,240	\$4,425,036	\$19,735,780
Funding	\$113,573	\$51,992	\$106,028	\$268,351	\$223,042	\$52,852	80	\$332,431	\$78,381	\$69,720	\$15,191	\$23,091	\$10,214	\$1,078,855	\$5,013,582	\$1,251,397	\$38,958,723
Estimate	\$441,046	\$336,391	\$399,870	\$243,290	\$207,269	\$85,073	\$144,048	\$470,218	\$103,694	\$159,779	\$184,195	\$32,225	\$420,395	\$879,714	\$5,615,240	\$4,425,036	\$54,107,924
Construction	Completed	Completed	Completed	Completed	Completed	Completed	Completed	Completed	Completed	Completed	Completed	Completed	Completed	Completed	Completed	Completed	FEMA Project Totals:
	Completed	Completed	Completed	Completed	Completed	Completed	Completed	Completed	Completed	Completed	Completed	Completed	Completed	Completed	Completed	Completed	FEMA Pro
	35' L slipout, install cribwall, pavement repair, AC dike, drainage system, erosion control	Slipout, install concrete crib wall	Slipout, rebuild road with RSP	Shoulder embankment and road failure, culvert failure	Slipout, structure excavation and backfill, rock slope protection, AC pavement, erosion control and revegetation	Subsurface water destroyed road, install french drain, culvert and new roadbed section	Culvert repair, excavation and backfill, shoring, 36" HDPE culvert, rock slope protection, AC pavement, erosion control and revegetation	40' L x 12' D slipout, repair with soldier pile wall and A.C. pavement repair	Pavement/subgrade failure due to flooding and excessive subsurface water	Roadbed failure due to flooding	Road settling, remove/replace $45^{\circ}Lx$ $10^{\circ}W \times 5^{\circ}D$	Culvert and embankment damaged due to flooding	40' L road cracking/slipout in progress, install pier/lagging wall, guard rail, AC dike	Slipout shoulder embankment	Storm debris removal	Storm protective measures	44.07 Tel.
	Mt. Charlie Road PM 3.50 PW00516	Love Creek Road PM 0.35 Slipout PW00515	Love Creek Road PM 1.14 PW00951	China Grade PM 1.35 PW00921	Lompico Road PM 1.85 PW01085	Memory Lane PM 0.32 PW00947	Nelson Road PM 0.63 PW01089	Blue Ridge Drive PM 0.49 PW00076	Grove Street - HWY 9 to Lorenzo Avenue PW00287	Mountain St E/O Hwy 9 PW00292	Mt. Charlie Road PM 1.35 PW00818	Mt. Charlie Road PM 0.54 PW01030	Mt. Charlie Road PM 1.89 PW00820	Mt. Charlie Road PM 0.26 PW0697	Various Debris Removal-CAT A	Various Storm Protective Measures	
הוארוור	2	2	S	īV	Ŋ	2	ις	72	25	25	2	2	5	S	₹	All	
	P76547	P76563	P76720	P76828	P76836	P76837	P76800	P76532	P76555	P76598	P76799	P76721	P76722	P76752	P76501	P76502	
į	S2017-P-100	S2017-P-102	S2017-P-104	S2017-P-112	S2017-P-113	S2017-P-114	S2017-P-117	S2017-P-118	S2017-P-120	S2017-P-121	S2017-P-135	S2017-P-140	S2017-P-141	S2017-P-168	S2017-P-1	S2017-P-2	_

Page 153

Color indicates that obligations are still pending with FEMA.

2017 Storm Projects - FHWA

							201	/ St	orm	Pro	ject	S - F	ΠV	/A									i
Notes	Environmental complete, 95% PS&E complete, R/W acquisition in progress	95% PS&E complete, need permits and RW	95% PS&E complete, need permits and RW	95% PS&E complete, need permits and RW	Revised DAF needed, determining repair	65% PS&E complete, R/W acquisition and permits needed	Environmental complete, 95% PS&E complete	Survey complete	Survey complete	95% PS&E complete, acquiring RW	65% PS&E R/W acquisition in process	Environmental complete, 95% PS&E complete, acquiring RW	30% PS&E	Environmental complete, 95% PS&E complete, acquiring RW	Environmental complete, 95% PS&E complete, acquiring RW	Environmental complete, 95% PS&E complete, R/W acquisition	in progress Environmental complete, 95% PS&E complete, R/W acquisition in progress	95% PS&E complete, need RW and permits	Environmental complete, 95% PS&E complete, RW and permits needed	Environmental complete	65% plans complete, permits needed	Plans 65% complete, RW acquisition in progress	65% plans have been reviewed, 95% plans being worked on, RW and permits needed
2020/21 Budget	\$25,000	\$50,000	\$75,000	\$75,000	\$30,000	\$30,000	\$15,000	\$3,000	\$0	\$0	\$75,000	\$100,000	\$5,000	\$100,000	\$100,000	\$100,000	\$25,000	\$10,000	\$5,000	\$3,000	\$25,000	\$10,000	\$25,000
2019/20 EAs	\$44,166	\$54,049	\$23,082	\$23,562	\$21,684	\$41,493	\$11,477	\$1,000	\$0	\$119,936	\$54,189	\$49,489	\$18,239	\$43,498	\$42,539	\$43,254	\$43,205	\$17,591	\$18,648	\$1,240	\$0	\$8,163	\$6,560
Expenses to Date	\$99,515	\$42,707	\$95,875	\$95,278	\$59,004	\$32,593	\$13,973	\$5,847	\$4,527	\$261,712	\$152,896	\$109,716	\$19,070	\$104,159	\$247,295	\$114,665	\$109,031	\$30,930	\$37,461	\$5,294	\$66,185	\$34,371	\$30,565
FHWA Obligations & SB1 Funding	\$75,436	\$68,000	\$91,405	\$101,890	\$108,752	\$74,194	\$115,500	\$11,761	\$23,251	\$172,951	\$175,568	\$334,271	\$36,814	\$100,939	\$232,746	\$109,994	\$164,863	\$42,309	\$24,981	\$14,299	\$84,327	\$49,958	\$27,111
Original Damage Estimate	\$270,460	\$525,324	\$677,923	\$653,801	\$653,700	\$500,000	\$350,000	\$83,212	\$200,000	\$693,165	\$795,252	\$1,030,088	\$127,857	\$400,728	\$1,191,700	\$650,629	\$972,487	\$271,000	\$134,000	\$337,012	\$528,000	\$80,000	\$83,548
Anticipated Year of Construction	2021	2021	2021	2021	2022	2023	2024	2024	2024	2021	2021	2021	2022	2021	2021	2021	2021	2023	2022	2022	2022	2023	2023
Status	In Design*	In Design *	In Design *	In Design *	In Design *	In Design *	In Design *	In Design *	In Design *	In Design *	In Design *	In Design *	In Design *	In Design *	In Design *	In Design *	In Design *	In Design *	In Design *	In Design *	In Design *	In Design *	In Design *
Project Details	Slipout - 30' W by 10' D	Silpout 50 LF, tie-back soldier pile retaining wall, structure excavation and backfill, AC pavement, dike, guardrail, rock slope protection, erosion control and revegetation	Slipout 40' x 20', recommend pile wall	Slipout	Silpout and culvert damage, structure excavation and backfill, concrete headwall, culvert, guard rail, AC pavement, dife, erosion control and revegetation	Failure of 3' culvert and associated slipout	Slipout 15' W $\times$ 20' T, recommend wall	Slipout $50 \times 10 \times 5$ with overside drain	2 slipouts 10' & 40' L x 10' T by culvert, recommend rsp	Slipout - 60' x 15'	Slipout, failure of previous damage site	Settling roadway 85' L, possible cross culvert damage	Crib Wall lost fill, still standing	Failing crib wall - 50' L x 12' tall	Failed crib wall	Large Slipout/ landslide 85' L x 10' D, slip potential, stitch pile	Slipout embankment settlement	<ol> <li>L Slipout, install pier and lagging wall,</li> <li>AC dike, pavement repair, erosion control</li> </ol>	culvert failure - 50 LF x 3 FT DIA.	Failed Culvert - 6' Diameter x 30 LF	26' W slipout, repair with cribwall	Failed cross culvert with minor slipout	Slipout, structure excavation and backfill, rock slope protection, guardrail terminal system, erosion control and revegetation
Project Name	Hazel Dell Road PM 2.13	N. Rodeo Gulch PM 3.82	N. Rodeo Gulch PM 4.31	N. Rodeo Gulch PM 4.94	Redwood Lodge Road PM 1.80	Highland Way at Spanish Ranch	Granite Creek Road PM 2.10	Granite Creek Road PM 0.47	Granite Creek Road PM 1.66	Valencia Road PM 0.34	Hazel Dell Road PM 2.08	Hazel Dell Road PM 2.16	Browns Valley Road PM 2.14	Hazel Dell Road PM 2.21	Hazel Dell Road PM 2.58	Hazel Dell Road PM 2.00	Hazel Dell Road PM 2.37	Smith Grade Road PM 4.06	Paulsen Road PM 0.43	Mt. Madonna Road PM 0.96	Bear Creek Road PM 2.12	East Zayante PM 0.59	Lompico Road PM 0.80
Sup. District	2	Ħ	н	н	н	1	н	П	н	2	2	2	2	2	2	2	2	т	4	4	ī	2	ſΛ
Project#	P76785	P76526	P76565	P76566	P76855	P76524	P76588	P76736	P76714	P76815	P76527	P76591	P76820	P76592	P76593	P76590	P76786	P76577	P76845	P76826	P76710	P76584	P76834
CIP #	S2017-P-85	S2017-P-30	S2017-P-31	S2017-P-46	S2017-P-62	S2017-P-70	S2017-P-82	S2017-P-83	S2017-P-94	S2017-P-35	S2017-P-40	S2017-P-58	S2017-P-66	S2017-P-68	S2017-P-69	S2017-P-84	S2017-P-86	S2017-P-64	S2017-P-61	S2017-P-76	S2017-P-36	S2017-P-38	S2017-P-44

2017 Storm Projects - FHWA

								2017	stor	m Projects	<u> </u>	FH.	WA							-	
Notes	65% plans have been reviewed, 95% plans being worked on, RW and permits needed	Environmental complete, 95% PS&E complete, R/W being acquired	Environmental complete, 65% PS&E complete, need RW and permits	Environmental complete, 30% PS&E complete	Environmental complete, PS&E complete	95% plans complete, acquiring permits	65% PS&E complete	PES being compiled, preliminary geotech report complete, final design concept under review	Advertising end of March	Advertising in May	Advertising in May	Advertising in May	95% PS&E complete, acquiring permits	Environmental complete, 95% PS&E complete	Environmental complete, 95% PS&E complete	Advertising in March	Environmental complete, 95% PS&E complete	Advertising in March	Being advertised in May	Getting final permits, advertise in April	65% PS&E complete, permits needed
2020/21 Budget	\$25,000	\$650,000	\$40,000	\$5,000	\$30,000	\$100,000	\$3,000	0\$	\$1,500,000	\$500,000	\$375,000	\$600,000	\$350,000	\$0	\$70,000	\$500,000	\$10,000	\$50,000	\$750,000	\$3,000,000	\$100,000
2019/20 EAs	\$8,347	\$63,132	\$42,782	\$2,775	\$46,689	\$50,486	\$9,598	\$20,310	\$41,324	\$13,856	\$42,143	\$46,693	\$24,573	\$34,507	\$18,704	\$50,146	\$30,128	\$24,389	\$72,120	\$150,604	\$66,992
Expenses to Date	\$55,193	\$136,965	\$62,682	\$5,821	\$77,037	\$146,067	\$62,697	\$552,768	\$181,465	\$115,623	\$36,526	\$153,134	\$88,711	\$73,775	\$81,814	\$106,024	\$112,479	\$42,670	\$141,425	\$431,512	\$138,986
FHWA Obligations & SB1 Funding	\$56,624	\$146,547	\$70,344	\$13,675	\$174,937	\$595,560	\$377,239	\$204,078	\$1,698,555	\$542,829	\$354,822	\$680,778	\$442,897	\$483,865	\$353,912	\$575,250	\$575,535	\$94,475	\$783,098	\$3,176,408	\$705,658
Original Damage Estimate	\$418,205	\$470,000	\$363,834	\$55,606	\$1,160,000	\$615,979	\$419,000	\$1,376,200	\$700,000	\$523,374	\$327,160	\$685,101	\$330,000	\$253,000	\$428,376	\$839,118	\$643,274	\$200,000	\$536,700	\$1,516,750	\$532,000
Anticipated Year of Construction	2023	2021	2021	2022	2024	2021		2022	2020	2020	2020	2020	2021	2021	2021	2020	2021	2020	2020	2020	2021
Status	In Design *	In Design *	In Design *	In Design *	In Design *	In Design	In Design	In Design	In Design	In Design	In Design	In Design	In Design	In Design	In Design	In Design	In Design	In Design	In Design	In Design	In Design
Project Details	Slipout, structure excavation and backfill, crib wall, rock slope protection, guardrail, AC pavement, dike, erosion control and revegetation	Roadway settlement with large cracks	35' L slipout, install cribwall, new pavement, AC dike, erosion control	Slope failure below existing pile wall	Concrete wall leaning, road cracking, install crib wall	Slipout - 60'x15'	Slipout - $105^{\circ}L \times 8^{\circ}D$ , install soldier pile wall	Large slide below road includes one vehicle travel lane	Long slipout - area has landslide/ settlement issues	Slipout, soldier pile wall, structure excavation and backfill, 12" drain, AC pavement, guardrail, rock slope protection, erosion control and revegetation	Slipout 8 x 30 x 5	Slipout 50' x 80' x 5'	Slipout, 50'L, structure excavation and backfill, cribwall, drain, rock slope protection, AC, dike, erosion control and revegetation	50' L x 60' W x 10' D slipout, repair with engineered fill, A.C. dike and overside drain	Slipout adjacent to existing cribwall	Slipout 50 x 150 x 10	Slipout 25 x 3	Slipout along face of existing stitch pile wall	Slipout, structure excavation and backfill, soldier pile wall, AC pavement, dike, guardrall, rock slope protection, erosion control and revegetation	Slipout, recommend soil nail wall repair w/RSP	Major slipout (30') with signs of potential deep seated landslide for additional 70'
Project Name	Lompico Road PM 1.22	Alba Road PM 0.73	Glenwood Cutoff PM 0.02	Glenwood Drive PM 2.02	Glenwood Drive PM 2.60	Branciforte Drive PM 2.22	Ice Cream Grade PM 1.36	Soquel San Jose PM 5.91	Redwood Lodge Road PM 2.02	Soquel San Jose PM 3.97	Soquel San Jose PM 5.67	Vine Hill Road PM 1.27	Branciforte Drive PM 0.92	Branciforte Drive PM 1.77	Laurel Road PM 1.97	Redwood Lodge Road PM 1.50	Laurel Glen Road PM 1.97	Redwood Lodge Road PM 1.65	Vine Hill Road PM 1.18	Valencia Road PM 2.43	Eureka Canyon PM 3.36
Sup. District	ī.	ľ	ın	2	2	1	ĸ	П	1	н	1	н	н	П	1	1	1	1	1	2	2
Project#	P76835	P76517	P76554	P76782	P76783	P76551	P76793	P76724	P76572	P76768	P76769	P76774	P76848	P76509	P76562	P76760	P76744	P76571	P76507	P76727	P76520
# CID	S2017-P-45	S2017-P-48	S2017-P-57	S2017-P-80	S2017-P-81	S2017-P-19	S2017-P-42	S2017-P-17	S2017-P-22	S2017-P-33	S2017-P-34	S2017-P-47	S2017-P-49	S2017-P-50	S2017-P-60	S2017-P-63	S2017-P-75	S2017-P-87	S2017-P-96	S2017-P-18	S2017-P-39

2017 Storm Projects - FHWA

		_									20	)1/	310	rm	Proj	ects	- FHV					_				_
Notes		Environmental complete, 95% PS&E complete	Environmental complete, 95% PS&E complete, permits needed	Environmental complete, 95% PS&E complete, permits needed	Environmental complete, 95% PS&E complete	95% PS&E complete, need permits	30% PS&E, permits needed	Environmental complete, 95% PS&E complete	Environmental complete, 95% PS&E complete	65% plans submitted	Funding by FHWA and SB1	65% plans complete	65% plans submitted	Environmental complete, 95% PS&E complete	Environmental complete, 95% PS&E complete	Environmental complete, 95% PS&E complete	Environmental complete, 95% PS&E complete, permits needed	Environmental complete, 95% PS&E complete, permits needed	Waiting for construction authorization, utility relocation	Environmental complete, 95% PS&E complete	Environmental complete, 95% PS&E complete	Environmental complete, 95%	Environmental complete, 95% PS&E complete	Funding by FHWA and SB1	Bids opened	Being awarded March 24th
2020/21	Budget	\$15,000	\$30,000	\$30,000	\$5,000	\$100,000	\$15,000	\$10,000	\$10,000	\$2,000	\$30,000	\$5,000	\$0	0\$	\$3,000	\$5,000	\$5,000	\$15,000	\$950,000	\$30,000	\$15,000	\$5,000	\$20,000	\$0	\$1,100,000	\$500,000
2019/20	EAs	\$24,010	\$20,429	\$12,619	\$43,617	\$37,473	\$12,486	\$27,881	\$12,042	\$2,912	\$9,790	\$27,652	\$11,506	\$34,686	\$4,412	\$22,512	\$52,358	\$18,905	\$50,904	\$36,685	\$22,742	\$38,926	\$40,313	\$0	\$77,927	\$51,692
Expenses to	Date	\$31,585	\$31,572	\$41,853	\$93,646	\$75,424	\$14,156	\$59,569	\$31,234	\$12,556	\$17,977	\$56,771	\$12,654	\$64,581	\$54,765	\$79,318	\$77,731	\$20,085	\$149,760	\$118,506	\$111,736	\$94,070	\$109,468	\$6,796	\$146,911	\$134,402
FHWA Obligations	& SB1 Funding	\$32,882	\$210,887	\$47,184	\$385,261	\$368,414	\$81,014	\$377,664	\$97,549	\$51,138	\$45,694	\$509,535	\$46,559	\$388,957	\$214,173	\$271,909	\$653,880	\$105,352	\$156,277	\$682,185	\$554,535	\$545,663	\$455,773	\$44,967	\$1,193,629	\$591,303
Original Damage	Estimate	\$230,582	\$288,184	\$509,594	\$828,395	\$489,050	\$112,000	\$1,240,466	\$100,935	\$96,470	\$104,200	\$542,000	\$38,000	\$342,640	\$322,991	\$456,000	\$759,805	\$130,268	\$425,000	\$440,894	\$335,665	\$372,840	\$457,000	\$150,000	\$831,000	\$952,105
Anticipated Year of	Construction	2021	2021	2021	2023	2021	2022	2022	2022	2023	2022	2023	2023	2023	2023	2023	2022	2022	2020	2022	2022	2023	2022	2024	2020	2020
Status	const.	In Design	In Design	In Design	In Design	In Design	In Design	In Design	In Design	In Design	In Design	In Design	In Design	In Design	In Design	In Design	In Design	In Design	In Design	In Design	In Design	In Design	In Design	Future *	Construction	Construction
Project Details		Slipout	Slipout - 25' x 12'	Slipout embankment shoulder adjacent to creek	Slipout - 50' x 20'	Failure of 3' culvert and associated slipout	Slipout - 25'L $\times$ 10'D, install soldier pile wall	45' L x 30' D slipout of shoulder/embankment	Slipout over culvert (investigate culvert further)	3' diameter sinkhole	Failed cross culvert	Road cracking/slipout in progress	Road slump, slurry and earth backfill repair	42' L slipout, install MSE wall, pavement repair, erosion control	Slipout	Slipout/settlement pavement separation	Slipout - 80'L $\times$ 10'D, install soldier pile wall	Slipout - 20' W x 15' D	75' x 60' deep slipout	Slipout, structure excavation and backfill, soldier pile wall, AC pavement, dike, guardrall, erosion control and revegetation	40' L slipout, install cribwall, guard rail, AC dike, pavement repair, erosion control	slipout - 45' L X 10' D, soldier pile wall	Slipout, install 77' L $\times$ 10' T soldier pile wall	Wave runup damaged inboard shoulder, RSP repair	Road embankment slipout damaged a portion of the road, soldier pile retaining wall	70' L slipout
Project Name		Eureka Canyon PM 4.67	Eureka Canyon PM 5.05	Eureka Canyon PM 5.33	Eureka Canyon PM 8.39	Eureka Canyon PM 3.16	Browns Valley Road PM 2.93	San Andreas PM 1.24	San Andreas Road PM 1.30	Smith Grade Road PM 1.90	Smith Grade Road PM 2.83	Ice Cream Grade PM 1.60	Smith Grade Road PM 1.38	Ice Cream Grade PM 1.55	Smith Grade Road PM 0.52	Smith Grade Road PM 0.43	Casserly Road PM 2.93	Casserly Road PM 3.39	Alba Road PM 1.58	Felton Empire Road PM 1.4	Felton Empire Road PM 1.62	Upper East Zayante Road PM 1.68	Felton Empire Road PM 2.62	East Cliff Drive at Corcoran Lagoon	N. Rodeo Gulch PM 0.92	Highland Way PM 5.45
Sup.	District	7	2	2	2	2	2	2	2	ъ	æ	ъ	С	ю	e	m	4	4	ī.	ī.	Ŋ	2	2	н	1	1
Project#		P76779	P76713	P76732	P76780	P76519	P76580	P76762	P76763	P76574	P76575	P76715	P76514	P76510	P76807	P76576	P76777	P76822	P76518	P76831	P76516	P76515	P76781	P76583	P76512	P76787
# dlo	<b>:</b>	S2017-P-51	S2017-P-52	S2017-P-53	S2017-P-54	S2017-P-67	S2017-P-77	S2017-P-88	S2017-P-89	S2017-P-23	S2017-P-24	S2017-P-26	S2017-P-32	S2017-P-74	S2017-P-90	S2017-P-91	S2017-P-92	S2017-P-93	S2017-P-25	S2017-P-55	S2017-P-56	S2017-P-65	S2017-P-79	S2017-P-78	S2017-P-29	S2017-P-41

2017 Storm Projects - FHWA

										20	1/	Sto	rm F	roje	cts - FHWA				
Notes	Being awarded March 24th	Being awarded March 24th	Being awarded March 24th	Being awarded March 24th	Being awarded in March	Funding by FHWA and SB1	Project awarded for construction	Project awarded for construction	Project awarded for construction	Bid opening March 26th	Bid opening March 26th	Bid opening March 26th	Bid opening March 26th	Funded by FHWA and SB1	Funded by FHWA and SB1	Funded by FHWA and SB1	Funded by FHWA and SB1	Funded by FHWA and SB1	FHWA denied, funded with SB1
2020/21 Budget	\$500,000	\$140,000	\$400,000	\$450,000	\$20,000	\$5,000	\$450,000	\$425,000	\$400,000	\$750,000	\$1,450,000	\$700,000	\$525,000	\$0	0\$	<b>0</b> \$	0\$	0\$	\$0
2019/20 EAs	\$87,288	\$25,420	\$34,760	\$34,042	\$85,057	\$675,062	\$179,899	\$82,709	\$131,768	\$48,506	\$116,788	\$101,747	\$80,690	\$2,292	0\$	\$15,752	0\$	\$16,749	0\$
Expenses to Date	\$274,558	\$20,027	\$60,419	\$64,935	\$28,454	\$728,089	\$111,425	\$46,386	\$100,473	\$141,008	\$156,937	\$150,434	\$150,736	\$253,773	\$1,003,294	\$7,248,083	\$995	\$970,983	\$257,009
FHWA Obligations & SB1 Funding	\$726,700	\$124,325	\$385,354	\$347,876	\$95,044	\$750,278	\$699,067	\$493,669	\$633,321	\$801,673	\$1,572,978	\$791,436	\$602,443	\$34,540	\$953,375	\$6,538,957	\$14,842	\$913,651	\$398,387
Original Damage Estimate	\$2,435,383	\$101,112	\$304,667	\$392,885	\$102,885	\$800,000	\$599,000	\$227,000	\$604,000	\$621,000	\$794,000	\$975,000	\$680,000	\$253,481	\$1,032,024	\$7,242,020	\$106,950	\$986,115	\$257,009
Anticipated Year of Construction	2020	2020	2020	2020	2020	2020	2020	2020	2020	2020	2020	2020	2020	Completed	Completed	Completed	Completed	Completed	Completed
Status	Construction	Construction	Construction	Construction	Construction	Construction	Construction	Construction	Construction	Bidding	Bidding	Bidding	Bidding	Completed	Completed	Completed	Completed	Completed	Completed
Project Details	Slide 200' L, structural excavation and backfill, steel soldier pile wall, drain, guard rail, AC pavement, dike, erosion control and revegetation	Damaged downdrain due to slide material	Small slipout shoulder embankment	Slipout edge of road/shoulder embankment - 25' W x 15" D	Minor slipout due to overtopping - 15' W $\times25^{\circ}$ T	Slipout - 80' L, soldier pile wall	Slipout	Slipout - 25 LF	Slipout, shoulder embankment	Road embankment slipout, soldier pile wall repair	150'L slipout, install stitch pile wall	Slipout - $80'L \times 8'D$ , install soldier pile wall	Slipout - 49' L x 8' D, install soldier pile wall	Road subgrade/structural section failure due to flooding	Roadway and shoulder repair, construct MSE wall, structure excavation and backfill, AC pavement and dike, midwest guardrail system, erosion control and revegetation	Repair of roadway, embankment and culvert. Install single lane temporary bridge, shoring, structure excavation and backfill, replace multi plate culvert with reinforced concrete box culvert, roadway excavation, AC pavement, aggregate base, erosion control and revegetation.	Slipout 35 L, large tree fell causing loss of stability and creating slump in embankment - structural excavation and backfill, AC pavement, dike, erosion control and revegetation	Flooding caused loss of eastbound lane and embankment, restore lane, culvert w/soldier pile wall, pavement	Slipout, replace 18" HDPE culvert, headwalls, AC, aggregate base, rock slope protection, erosion control and revegetation
Project Name	Highland Way PM 3.19	Highland Way PM 3.24	Highland Way PM 3.73	Highland Way PM 3.91	McGregor Road PM 1.35	Lompico Road PM 0.22	Bear Creek Road PM 4.99	Bear Creek Road PM 7.0	Bear Creek Road PM 7.26	Jamison Creek Road PM 0.70	Jamison Creek Road PM 1.44	Jamison Creek Road PM 0.80	Jamison Creek Road PM 1.09	Laurel Glen Road PM 1.52	Soquel at Aptos Street	Valencia at Trout Gulch	Eureka Canyon PM 7.71	Bear Creek Road PM 8.02	East Zayante PM 4.33
Sup. District	11	П	Н	1	7	Ŋ	Ŋ	2	2	ī	2	2	ıs	11	7	7	2	25	ī.
Project#	P76823	P76817	P76824	P76741	P76597	P76596	P76711	P76819	P76712	P76513	P76718	P76716	P76717	P76816	P76723	P76531	P76734	P76528	P76585
# diD	S2017-P-97	S2017-P-71	S2017-P-72	S2017-P-73	S2017-P-95	S2017-P-20	S2017-P-16	S2017-P-21	S2017-P-37	S2017-P-27	S2017-P-28	S2017-P-43	S2017-P-59	S2017-P-11	S2017-P-12	S2017-P-13	S2017-P-15	S2017-P-7	S2017-P-8

2017 Storm Projects - FHWA

CIP#	CIP# Project#	Sup. District	Project Name	Project Details	Status	Anticipated Year of Construction	Original Damage Estimate	FHWA Obligations & SB1 Funding	FHWA Obligations Expenses to 2019/20 & SB1 Date EAs Funding	2019/20 EAs	2020/21 Budget	Notes
S2017-P-9	P76529	2	Glenwood Drive PM 2.62	58' x 20' deep slipout of one lane	Completed	Completed	\$975,285	\$638,158	\$975,869	\$4,583	0\$	Funded by FHWA and SB1
S2017-P-10	P76589	2	Glenwood Drive PM 4.27	Failed 24"x40' culvert	Completed	Completed	\$65,900	\$8,853	\$34,347	\$3,292	\$2,000	Funded by FHWA and SB1
S2017-P-14 P76511	P76511	rv	Bear Creek Road 0.20	Road embankment slipout damaged a portion of the road and existing culvert, replace existing culvert and provide an MSE retaining structure	Completed	Completed	\$3,184,847	\$3,184,847 \$2,796,759	\$3,194,268	\$21,914	0\$	Funded by FHWA and SB1
					FHWA Pro	FHWA Project Totals:	\$56,900,210	\$42,782,480	\$56,900,210 \$42,782,480 \$22,195,671 \$3,990,159 \$18,661,000	\$3,990,159	\$18,661,000	

FHWA Project Totals:

114 Page 158

237

			APT	OS TRANSPO	RTATION IMPRO\	/EMENT FUND	- 72635			
	AVAILABLE	2019/20	2019/20	2019/20	FISCAL YEAR	REQUESTED 2020/21	2021/22	2022/23	2023/24	2024/25
	FUND	CIP	<b>ESTIMATED</b>	<b>ESTIMATED</b>	FUND BALANCE	\$343,624	\$43,624	\$63,624	\$0	\$0
	BALANCE	ESTIMATED	ACTUAL		REVENUES	\$70,000	\$70,000	\$70,000	\$70,000	\$70,000
	06/30/19	REVENUE	REVENUE	EXPEND	EXPENDITURES	\$370,000	\$50,000	\$133,624	\$70,000	\$70,000
	\$52,736	\$345,000	\$345,000	\$54,112	CARRY OVER	\$43,624	\$63,624	\$0	\$0	
CIP#		DESCRIPTION								
N/A	Plan Line Aptos	Planning		\$0		\$20,000	\$20,000			
R-P-18	Aptos Village C (Aptos Village Pla	irculation an Improvements)		\$24,429		\$0	\$0			
R-P-22	State Park Driv	e Improvements		\$29,683		\$50,000	\$30,000			
				\$54,112		\$70,000	\$50,000			

			LIVE	OAK TRANSP	ORTATION IMPRO	OVEMENT FUNI	D - 72625			
	AVAILABLE	2019/20	2019/20	2019/20	FISCAL YEAR	REQUESTED 2020/21	2021/22	2022/23	2023/24	2024/25
	FUND BALANCE	CIP ESTIMATED	ESTIMATED ACTUAL		FUND BALANCE REVENUES	\$377,374 \$60,000	\$327,374 \$60,000	\$287,374 \$60,000	\$0 \$60,000	\$0 \$60,000
	<b>06/30/19</b> \$331,648	\$54,000	\$54,000	\$8,274	EXPENDITURES CARRY OVER	\$110,000 \$327,374	\$100,000 \$287,374	\$347,374 \$0	\$60,000 \$0	\$60,000 \$0
CIP#	ψυυ 1,040	DESCRIPTION		ΨΟ,ΖΙΨ	OFFICE OVER	ΨΟΖΙ,ΟΙΨ	Ψ201,314	ΨΟ	ΨΟ	ΨΟ
R-P-40	Howe Street/W			\$0		\$20,000	\$10,000			
N/A	New Live Oak I			\$7,679		\$40,000	. ,			
R-P-41 R-P-39	Soquel Avenue East Cliff 7th to			\$0 \$595		\$10,000 \$10,000	. ,			
R-P-42	East Cliff 17th		ades	\$0		\$10,000	\$10,000			
N/A R-P-14	Portola Comme Soquel Drive to Dedicated Right	Soquel Avenue	е	\$0 \$0		\$5,000 \$5,000	\$5,000 \$5,000			
R-P-16	Capitola Road Widen		17th Avenue	\$0		\$5,000	\$5,000			
R-P-17	Capitola Road Widen	- Chanticleer to	30th Avenue	\$0		\$5,000	\$5,000			
				\$8,274		\$110,000	\$100,000			

			PAJARO '	VALLEY TRAN	ISPORTATION IM	PROVEMENT F	UND - 72640			
	AVAILABLE	2019/20	2019/20	2019/20	FISCAL YEAR	REQUESTED 2020/21	2021/22	2022/23	2023/24	2024/25
	FUND	CIP	ESTIMATED	ESTIMATED	FUND BALANCE	\$152,661	\$157,661	\$162,661	\$0	\$0
	BALANCE	ESTIMATED	ACTUAL		REVENUES	\$15,000	\$15,000	\$15,000	\$15,000	\$15,000
	06/30/19	REVENUE	REVENUE	EXPEND	EXPENDITURES	\$10,000	\$10,000	\$177,661	\$15,000	\$15,000
	\$156,769	\$16,000	\$16,000	\$20,108	CARRY OVER	\$157,661	\$162,661	\$0	\$0	\$0
CIP#		DESCRIPTION	<u>l</u>							
R-P-26	Holohan / High	way 152		\$11,664		\$0	\$0			
N/A	Road Planning	/ Preliminary Er	ngineering	\$8,444		\$10,000	\$10,000			
				\$20,108		\$10,000	\$10,000			

			SOQI	JEL TRANSPO	ORTATION IMPRO	VEMENT FUND	- 72630			
						REQUESTED				
	AVAILABLE	2019/20	2019/20	2019/20	FISCAL YEAR	2020/21	2021/22	2022/23	2023/24	2024/25
	FUND	CIP	ESTIMATED	ESTIMATED	FUND BALANCE	\$21,258	\$21,258	\$26,258	\$0	\$0
	BALANCE	ESTIMATED	ACTUAL		REVENUES	\$25,000	\$25,000	\$25,000	\$25,000	\$25,000
	06/30/19	REVENUE	REVENUE	EXPEND	EXPENDITURES	\$25,000	\$20,000	\$51,258	\$25,000	\$25,000
	\$0	\$26,000	\$26,000	\$4,742	CARRY OVER	\$21,258	\$26,258	\$0	\$0	\$0
CIP#		DESCRIPTION	<u>I</u>							
0	Road Planning	Preliminary Er	ngineering	\$4,742		\$15,000	\$10,000			
R-P-13	Soquel Drive to Dedicated Right			\$0		\$5,000	\$5,000			
R-P-13	Robertson and	Soquel Signal		\$0		\$5,000	\$5,000			
				\$4,742		\$25,000	\$20,000			

				APTOS ROAD	SIDE IMPROVEM	ENT FUND - 72	590			
	AVAILABLE	2019/20	2019/20	2019/20	FISCAL YEAR	REQUESTED 2020/21	2021/22	2022/23	2023/24	2024/25
	FUND	CIP	ESTIMATED	ESTIMATED	FUND BALANCE	\$281,426	\$281,426	\$286,426	\$0	\$0
	BALANCE	ESTIMATED	ACTUAL		REVENUES	\$70,000	\$70,000	\$70,000	\$70,000	\$70,000
	06/30/19	REVENUE	REVENUE	EXPEND	EXPENDITURES	\$70,000	\$65,000	\$356,426	\$70,000	\$70,000
	\$3,110	\$70,000	\$300,000	\$21,684	CARRY OVER	\$281,426	\$286,426	\$0	\$0	\$0
CIP#		DESCRIPTION	[							
R-P-18	Aptos Village C (Aptos Village Pl	Circulation an Improvements	)	\$12,599		\$0	\$0			
R-P-44	Disability Acces	ss Preliminary E	ngineering	\$0		\$20,000	\$15,000			
N/A	Road Planning	/ Preliminary Er	ngineering	\$1,002		\$15,000	\$15,000			
R-P-22	State Park Driv	e Improvement	3	\$8,083		\$35,000	\$35,000			
				\$21,684		\$70,000	\$65,000			

			CARBON	IERA ROADSI	DE/ROADWAY IM	PROVEMENT F	UND - 72595			
	AVAILABLE	2019/20	2019/20	2019/20	FISCAL YEAR	REQUESTED 2020/21	2021/22	2022/23	2023/24	2024/25
	FUND	CIP	ESTIMATED		FUND BALANCE	\$21,154	\$18,154	\$15,154	\$0	\$0
	BALANCE	ESTIMATED	ACTUAL		REVENUES	\$2,000	\$2,000	\$2,000	\$2,000	\$2,000
	06/30/19	REVENUE	REVENUE	EXPEND	EXPENDITURES	\$5,000	\$5,000	\$17,154	\$2,000	\$2,000
	\$19,154	\$2,000	\$2,000	\$0	CARRY OVER	\$18,154	\$15,154	\$0	\$0	\$0
CIP#		DESCRIPTION	1							
CIP# N/A	Road Planning	/ Preliminary Er	ngineering	\$0		\$5,000	\$5,000			
				\$0		\$5,000	\$5,000			

			L	IVE OAK ROA	DSIDE IMPROVEI	MENT FUND - 7	2755			
						REQUESTED				
	AVAILABLE	2019/20	2019/20	2019/20	FISCAL YEAR	2020/21	2021/22	2022/23	2023/24	2024/25
	FUND	CIP	ESTIMATED		FUND BALANCE	\$660,071	\$635,071	\$615,071	\$0	\$0
	BALANCE	ESTIMATED	ACTUAL		REVENUES	\$60,000	\$60,000	\$60,000	\$60,000	\$60,000
	06/30/19	REVENUE	REVENUE	EXPEND	EXPENDITURES	\$85,000	\$80,000	\$675,071	\$60,000	\$60,000
	\$616,037	\$55,000	\$55,000	\$10,966	CARRY OVER	\$635,071	\$615,071	\$0	\$0	\$0
CIP#		DESCRIPTION	N							
R-P-46	Soquel Avenue Rodeo Gulch	- Mattison Lan	e to South	\$0		\$10,000	\$10,000			
R-P-44	Disability Acces	ss Preliminary E	Engineering	\$2,694		\$10,000	\$10,000			
R-P-48	Howe Street / \			\$0		\$10,000	\$10,000			
N/A	Road Planning	/ Preliminary E	ngineering	\$7,280		\$20,000	\$20,000			
R-P-39	East Cliff 7th to	14th Avenue	_	\$992		\$10,000	\$10,000			
R-P-42	East Cliff 17th	Avenue to Palis	ades	\$0		\$10,000	\$5,000			
R-P-14	Soquel Drive to Right Turn	Soquel Avenu	e - Dedicated	\$0		\$5,000	\$5,000			
R-P-16	Capitola Road Widen	- 7th Avenue to	17th Avenue	\$0		\$5,000	\$5,000			
R-P-17	Capitola Road Widen	- Chanticleer to	30th Avenue	\$0		\$5,000	\$5,000			
				\$10,966		\$85,000	\$80,000			

			PAJA	ARO VALLEY F	ROADSIDE IMPRO	VEMENT FUNI	D - 72600			
	AVAILABLE	2019/20	2019/20	2019/20	FISCAL YEAR	REQUESTED 2020/21	2021/22	2022/23	2023/24	2024/25
	FUND	CIP	ESTIMATED	<b>ESTIMATED</b>	FUND BALANCE	\$29,465	\$28,465	\$33,465	\$0	\$0
	BALANCE	ESTIMATED	ACTUAL		REVENUES	\$5,000	\$5,000	\$5,000	\$5,000	\$5,000
	06/30/19	REVENUE	REVENUE	EXPEND	EXPENDITURES	\$6,000	\$0	\$38,465	\$5,000	\$5,000
	\$32,555	\$5,000	\$5,000	\$8,090	CARRY OVER	\$28,465	\$33,465	\$0	\$0	\$0
CIP#		DESCRIPTION	<u>l</u>							
R-P-44	Disability Acces	ss Preliminary E	ingineering	\$0		\$2,000	\$2,000			
N/A	Road Planning	/ Preliminary Er	ngineering	\$6,394		\$4,000	\$3,000			
R-P-26	Holohan / High	way 152		\$1,696		\$0	\$0			
				\$8,090		\$6,000	\$5,000			

			\$	SOQUEL ROA	DSIDE IMPROVEN	MENT FUND - 7:	2605			
	AVAILABLE	2019/20	2019/20	2019/20	FISCAL YEAR	REQUESTED 2020/21	2021/22	2022/23	2023/24	2024/25
	FUND	CIP	<b>ESTIMATED</b>	<b>ESTIMATED</b>	FUND BALANCE	\$26,666	\$11,666	\$1,666	\$0	\$0
	BALANCE	ESTIMATED	ACTUAL		REVENUES	\$30,000	\$30,000	\$30,000	\$30,000	\$30,000
	06/30/19	REVENUE	REVENUE	EXPEND	EXPENDITURES	\$45,000	\$40,000	\$31,666	\$30,000	\$30,000
	\$477	\$29,000	\$29,000	\$2,811	CARRY OVER	\$11,666	\$1,666	\$0	\$0	\$0
CIP#		DESCRIPTION	<u> </u>							
R-P-44	Disability Acces	ss Preliminary E	ingineering	\$0		\$15,000	\$15,000			
N/A	Road Planning	/ Preliminary Er	ngineering	\$2,811		\$20,000	\$15,000			
R-P-13	3 Soquel Drive to 41st Avenue Dedicated Right Turn \$6				\$5,000	\$5,000				
R-P-15						\$5,000	\$5,000			
				\$2,811		\$45,000	\$40,000			

			TRANSP	ORTATION DE	VELOPMENT AC	Γ FUND (Bikewa	ays) - 621220			
	AVAILABLE	2019/20	2019/20	2019/20	FISCAL YEAR	REQUESTED 2020/21	2021/22	2022/23	2023/24	2024/25
	FUND	CIP	ESTIMATED		FUND BALANCE	\$363,875	\$0	\$0	\$0	\$0
	BALANCE	ESTIMATED	ACTUAL		REVENUES	\$175,000	\$175,000	\$175,000	\$175,000	\$175,000
	06/30/19	REVENUE	REVENUE	EXPEND	EXPENDITURES	\$538,875	\$175,000	\$175,000	\$175,000	\$175,000
	\$379,525	\$175,200	\$181,951	\$197,601	CARRY OVER	\$0	\$0	\$0	\$0	\$0
CIP#		DESCRIPTION	<u>l</u>							
R-P-50	Sanctuary Scer	nic Trail		\$595		\$92,851	\$0			
R-P-22	State Park Driv	e Sidewalk / Bik	ke Lanes	\$29		\$233,406	\$0			
R-P-51	Wilder Ranch (	Coastal Bike Pat	th Phase II	\$0		\$37,618	\$0			
R-P-52	Bike Lane Mair	ntenance Distric	t 1	\$47,822		\$47,822	\$47,822			
R-P-53	Bike Lane Maintenance District 2 \$79,04					\$53,567	\$53,567			
R-P-54	Bike Lane Maintenance District 3 \$13,43					\$16,937	\$16,937			
R-P-55	Bike Lane Maintenance District 4 \$13,42					\$13,424	\$13,424			
R-P-56	Bike Lane Maintenance District 5 \$43,25					\$43,250	\$43,250			
				\$197,601		\$538,875	\$175,000			

			CSA	A 9 HIGHWAY	SAFETY AND LIG	HTING FUND -	622115			
						REQUESTED				
	AVAILABLE	2019/20	2019/20	2019/20	FISCAL YEAR	2020/21	2021/22	2022/23	2023/24	2024/25
	FUND	CIP	ESTIMATED	ESTIMATED	FUND BALANCE	\$123,937	\$0	\$0	\$0	\$0
	BALANCE	ESTIMATED	ACTUAL	ACTUAL	REVENUES	\$1,128,463	\$1,128,463	\$1,128,463	\$1,128,463	\$1,128,463
	06/30/19	REVENUE	REVENUE	EXPEND	EXPENDITURES	\$1,252,400	\$1,128,463	\$1,128,463	\$1,128,463	\$1,128,463
	\$247,955	\$1,100,939	\$1,097,701	\$1,221,720	CARRY OVER	\$0	\$0	\$0	\$0	\$0
CIP#		DESCRIPTION	1							
N/A	Congestion Mar	nagement Prog	ram	\$100,000		\$100,000	\$100,000			
N/A	Grant Writing					\$5,000	\$5,000			
N/A	Cross Walk Pro	ross Walk Program				\$25,000	\$20,000			
N/A	Speed Survey F	peed Survey Program				\$25,000	\$25,000			
N/A	Traffic Engineer	raffic Engineering				\$450,000	\$400,000			
N/A	Traffic Studies	raffic Engineering raffic Studies				\$25,000	\$25,000			
N/A	Signal Maintena	ince		\$190,775		\$250,000	\$246,063			
N/A	Traffic Count Pr	ogram (ADTS)		\$0		\$30,000	\$30,000			
N/A	Underground Ut	tilities		\$1,020		\$5,000	\$5,000			
N/A	Traffic Engineer	ing Consultant	S	\$83,821		\$50,000	\$30,000			
N/A	Radar Maintena	ince		\$4,723		\$10,000	\$10,000			
N/A	Road Bump pro	gram		\$6,694		\$15,000	\$15,000			
N/A	Utilities	•		\$146,867		\$200,000	\$180,000			
N/A	Accounting and	Audit Fees		\$1,200		\$1,200	\$1,200			
N/A	Outside the Box			\$11,200		\$11,200	\$11,200			
R-P-15	Robertson and S	•		\$5,409		\$50,000	\$25,000			
R-P-26	Holohan / Highw		Upgrade	\$22,176		\$0	\$0			
R-P-18	Aptos Village Tr	affic Signals		\$203,701		\$0	\$0			
				\$1,221,720		\$1,252,400	\$1,128,463			

				CSA 9A RES	IDENTIAL LIGHTIN	NG FUND - 6221	20			
						REQUESTED				
	AVAILABLE	2019/20	2019/20	2019/20	FISCAL YEAR	2020/21	2021/22	2022/23	2023/24	2024/25
	FUND	CIP	ESTIMATED	ESTIMATED	FUND BALANCE	\$912,553	\$0	\$0	\$0	\$0
	BALANCE	ESTIMATED	ACTUAL		REVENUES	\$578,246	\$578,246	\$578,246	\$578,246	\$578,246
	06/30/19	REVENUE	REVENUE	EXPEND	EXPENDITURES	\$1,490,799	\$578,246	\$578,246	\$578,246	\$278,246
	\$1,629,675	\$568,246	\$339,452	\$1,056,575	CARRY OVER	\$0	\$0	\$0	\$0	\$300,000
CIP#		DESCRIPTION	<u>l</u>							
N/A	Engineering			\$250,162		\$167,671	\$167,671			
N/A	Utilities			\$293,358		\$250,000	\$250,000			
N/A	Tree Trimming			\$100,086		\$50,000	\$50,000			
N/A	Accounting and	d Audit Fees		\$0		\$575	\$575			
N/A	Light Upgrades	3		\$99,885		\$100,000	\$100,000			
N/A	Computers and	Software		\$0		\$10,000	\$10,000			
N/A	Lighted Crossw	valks		\$163,284		\$0	\$0			
R-P-22	State Park Driv	e / Searidge - S	Seacliff Village	\$149,799		\$0	\$0			
N/A	Appropriations	for Contingenci	es	\$0		\$912,553	\$0			
				\$1,056,575		\$1,490,799	\$578,246			

			FLOOD CONT	ROL AND WA	TER CONSERVA	TION DISTRICT	<b>ZONE 7 - 6223</b>	380		
	AVAILABLE	2019/20	2019/20	2019/20	FISCAL YEAR	REQUESTED 2020/21	2021/22	2022/23	2023/24	2024/25
	FUND	CIP	ESTIMATED	ESTIMATED	FUND BALANCE	\$29,134	\$0	\$0	\$0	\$0
	BALANCE	ESTIMATED	ACTUAL	ACTUAL	REVENUES	\$4,174,412	\$4,174,412	\$4,174,412	\$4,174,412	\$4,174,412
	06/30/19	REVENUE	REVENUE	EXPEND	EXPENDITURES	\$4,203,546	\$4,174,412	\$4,174,412	\$4,174,412	\$4,174,412
	\$1,177,895	\$2,942,029	\$2,768,088	\$3,916,849	CARRY OVER	\$0	\$0	\$0	\$0	\$0
CIP#		DESCRIPTION	<u> </u>							
N/A	General Engine	ering and Publi	ic Service	\$185,000		\$200,000	\$200,000			
N/A	Permitting and	Environmental	Studies	\$23,000		\$50,000	\$50,000			
N/A	County Counse	el Services		\$15,000		\$15,000	\$15,000			
N/A	Public Safety C	leanup		\$15,000		\$15,000	\$15,000			
N/A	Pajaro River W Authority	atershed Flood	Prevention	\$40,000		\$25,000	\$25,000			
N/A	M&O Zone 7			\$500,000		\$515,000	\$515,000			
N/A	Permit and Mo	nitoring Require	ements	\$34,000		\$0	\$0			
N/A	Alert System M	I&O		\$61,893		\$50,000	\$50,000			
N/A	Storm Monitori	ng and EOC		\$0		\$20,000	\$20,000			
F-P-1	DWR Frerp Ro	und 3 X-Band		\$176		\$22,500	\$22,500			
N/A	Flood Control F	Project Advocac	у	\$100,000		\$100,000	\$100,000			
F-P-2	Army Corps Flo	ood Control Proj	ects	\$1,364,960		\$998,000	\$998,000			
F-P-2	Contributions to	o US Army Corp	os of Engineers	\$1,000,000		\$1,745,491	\$1,745,491			
F-P-4	Pajaro River B	ench Excavation	n Project	\$300,000		\$90,000	\$90,000			
N/A	PR LRG Wood	Debris Remova	al Reach 4	\$1,563		\$0	\$0			
N/A	Salsi. Levee Ro	d Storm Damag	e Repair	\$1,081		\$0	\$0			
N/A	PR Sta. 435_0	0 Storm Damag	e Repair	\$4,049		\$0	\$0			
N/A	R3-0095 Coolid	dge Culvert	·	\$157,740		\$0	\$0			
N/A	R3-0096 Coolid	dge Geotech		\$7,386		\$0	\$0			
N/A	Stream Mainte	nance Plan Dev	,	\$100,000		\$200,000	\$200,000			
N/A	Pajaro Raptor	Program		\$6,000		\$5,000	\$5,000			
N/A	Appropriations	for Contingenci	es	\$0		\$152,555	\$123,421			
				\$3,916,849		\$4,203,546	\$4,174,412			

			FLOOD CONT	ROL AND WA	TER CONSERVAT	ION DISTRICT	ZONE 7A - 622	385		
	AVAII ADI E	2040/20	2019/20	2019/20	FIGORI VEAD	REQUESTED	0004/00	0000/00	0000/04	0004/05
	AVAILABLE	2019/20			FISCAL YEAR	2020/21	2021/22	2022/23	2023/24	2024/25
	FUND	CIP	ESTIMATED	ESTIMATED	FUND BALANCE	\$0	\$0	\$0	\$0	\$0
	BALANCE	ESTIMATED	ACTUAL		REVENUES	\$77,000	\$77,000	\$77,000	\$77,000	\$77,000
	06/30/19	REVENUE	REVENUE	EXPEND	EXPENDITURES	\$77,000	\$77,000	\$77,000	\$77,000	\$77,000
	\$534,538	\$49,000	\$112,000	\$646,538	CARRY OVER	\$0	\$0	\$0	\$0	\$0
CIP#		DESCRIPTION	<u> </u>							
N/A	Administration			\$27,000		\$29,000	\$29,000			
N/A	Capital Reserve Zone 7a Structures and Improvements		\$619,538		\$48,000	\$48,000				
	*			\$646,538		\$77,000	\$77,000			

			ELOOD CONT	DOL 2 WATE	R CONSERVATIO	I DISTRICT 70	NE 5 EVD 622	265		
			FLOOD CONT	RUL & WATE	CONSERVATION	V DISTRICT ZO	NE 3 EAP- 022	303		
						REQUESTED				
	AVAILABLE	2019/20	2019/20	2019/20	FISCAL YEAR	2020/21	2021/22	2022/23	2023/24	2024/25
	FUND	CIP	<b>ESTIMATED</b>	ESTIMATED	FUND BALANCE	\$313,623	\$0	\$0	\$0	\$0
	BALANCE	ESTIMATED	ACTUAL		REVENUES	\$293,500	\$293,500	\$293,500	\$293,500	\$293,500
	06/30/19	REVENUE	REVENUE	EXPEND	EXPENDITURES	\$607,123	\$293,500	\$293,500	\$293,500	\$293,500
	\$340,623	\$233,800	\$278,000	\$305,000	CARRY OVER	\$0	\$0	\$0	\$0	\$0
CIP#		DESCRIPTION	<u> </u>							
N/A	Plan Review			\$50,000		\$60,000	\$60,000			
N/A	Engineering			\$85,000		\$95,000	\$95,000			
N/A	Permit Process	ing		\$100,000		\$100,000	\$100,000			
N/A	Minor Projects			\$70,000		\$75,000	\$38,500			
N/A	Capital Reserve	es		\$0		\$277,123	\$0			
				\$305,000		\$607,123	\$293,500			

			FLOOD CONT	TROL AND WA	TER CONSERVA	TION DISTRICT	<b>ZONE 6 - 6223</b>	375		
	AVAILABLE	2019/20	2019/20	2019/20	FISCAL YEAR	REQUESTED 2020/21	2021/22	2022/23	2023/24	2024/25
	FUND BALANCE	CIP ESTIMATED	ESTIMATED ACTUAL	ESTIMATED ACTUAL	FUND BALANCE REVENUES	\$301,256	\$0	\$0	\$0	\$0
	06/30/19	REVENUE	REVENUE	EXPEND	EXPENDITURES	\$78,000 \$379,256	\$71,000 \$71,000	\$71,000 \$71,000	\$71,000 \$71,000	\$71,000 \$71,000
	\$267,256	\$112,000	\$150,000	\$116,000	CARRY OVER	\$0	\$0	\$0	\$0	\$0
CIP#		DESCRIPTION	<u> </u>							
N/A	Plan Review			\$20,000		\$12,000	\$12,000			
N/A	Permit Process	ing		\$5,000		\$0	\$0			
N/A	Engineering			\$8,000		\$13,000	\$13,000			
N/A	Water Quality N	NPDES		\$6,000		\$13,000	\$13,000			
N/A	M&O Zone 6			\$1,000		\$0	\$0			
N/A	NPDES Inlet/Tr	ap Cleaning		\$1,000		\$1,000	\$1,000			
D-P-1	Esplanade Drai	nage Improvem	nents	\$75,000		\$340,256	\$32,000			
				\$116,000		\$379,256	\$71,000			

			FLOOD CONT	TROL AND WA	TER CONSERVA	TION DISTRICT	<b>ZONE 8 - 6223</b>	360		
						REQUESTED				
	AVAILABLE	2019/20	2019/20	2019/20	FISCAL YEAR	2020/21	2021/22	2022/23	2023/24	2024/25
	FUND	CIP	ESTIMATED	ESTIMATED	FUND BALANCE	\$211,653	\$0	\$0	\$0	\$0
	BALANCE	ESTIMATED	ACTUAL	ACTUAL	REVENUES	\$53,400	\$53,400	\$53,400	\$53,400	\$53,400
	06/30/19	REVENUE	REVENUE	EXPEND	EXPENDITURES	\$265,053	\$53,400	\$53,400	\$53,400	\$53,400
	\$181,153	\$61,200	\$57,000	\$26,500	CARRY OVER	\$0	\$0	\$0	\$0	\$0
CIP#		DESCRIPTION	1							
N/A	Permit Process	sing		\$4,500		\$0	\$0			
N/A	Plan Review	_		\$3,500		\$5,000	\$5,000			
N/A	Engineering an	d Public Service	9	\$8,000		\$17,000	\$17,000			
N/A	M&O Zone 8			\$4,500		\$4,500	\$4,500			
N/A	Water Quality I	NPDES		\$6,000		\$13,000	\$13,000			
N/A	Capital Reserve	е		\$0		\$225,553	\$13,900			
				\$26,500		\$265,053	\$53,400			

Page 163

119

# 2020/21 Capital Improvement Program County of Santa Cruz

Parks, Open Space and Cultural Services
Programmed Projects





CIP NUMBER: P-P-1 SUPERVISORIAL DISTRICT(S): Multiple

MASTER PROJECT NUMBER: 191162, 492300 DISTRICT/CSA: N/A

OTHER PROJECT NUMBERS: R50006, R50059 STRATEGIC PLAN: 4.B, 4.D, 6.C

### 2016 AND 2017 STORM DISASTERS





**PROJECT TYPE:** Park

**FUNDING STATUS:** Fully Funded

**PROJECT STATUS:** Design, Construction

**LOCATION:** Multiple Sites

**PLANNING AREA:** Multiple Areas

**ESTIMATED COMPLETION DATE:** 2020/21

### **DESCRIPTION & BACKGROUND:**

The final outstanding repair project from the 2016 and 2017 Storm Disasters is Soquel Lions Park. Staff is currently awaiting approval of this project from the Federal Emergency Management Agency (FEMA) to secure 75% funding.

### **IMPACT TO OPERATIONS:**

Park repairs are anticipated to restore use.

ESTIMATED PRO	DJECT C	OSTS
Initial Estimate	\$	1,060,632
Preliminary	\$	1
Design	\$	-
Acquisition	\$	1
Construction	\$	799,196
Other	\$	-
Total Estimated Cost	\$	799,196

FUNDING SOUR	RCES	
FEMA	\$	535,740
CalOES	\$	133,935
General Fund	\$	129,521
	\$	-
Total Project Funding	\$	799,196
Funding Not Yet Identified	\$	-

	5 YEAR EXPENDITURE PLAN										
Prior Years	2018/19 Act	2019/20 EAs	2020/21	2021/22	2022/23	2023/24	2024/25	<b>Future Years</b>	Total		
\$ 320,326	\$ 51,544	\$ 2,512	\$ 424,813	\$ -	\$ -	\$ -	\$ -	\$ -	\$ 799,196		

CIP NUMBER: P-P-2 SUPERVISORIAL DISTRICT(S): 2

MASTER PROJECT NUMBER: 194954 DISTRICT/CSA: N/A

OTHER PROJECT NUMBERS: RP1101 STRATEGIC PLAN: 4.A, 6.C

# ALDRIDGE LANE PARK PARK IMPROVEMENTS





**PROJECT TYPE:** Park

**FUNDING STATUS:** Partially Funded **PROJECT STATUS:** Preliminary, Design

LOCATION: South County
PLANNING AREA: Eureka

**ESTIMATED COMPLETION DATE: TBD** 

#### **DESCRIPTION & BACKGROUND:**

Tennis court resurfacing was completed in 2016/17, a new shade structure and exercise equipment were installed in 2018/19. The final phase of improvements will include the replacement of the play structure, pending funding.

### **IMPACT TO OPERATIONS:**

Park refurbishment and upgrades are anticipated to preserve park infrastructure assets, reduce maintenance costs and increase use.

ESTIMATED PRO	COSTS	
Initial Estimate	\$	48,487
Preliminary	\$	-
Design	\$	-
Acquisition	\$	-
Construction	\$	140,000
Other	\$	-
Total Estimated Cost	\$	140,000

FUNDING SOURCES									
Eureka Park Dedication Fund	\$	78,056							
	\$	-							
	\$	-							
	\$	-							
	\$	-							
	\$	-							
Total Project Funding	\$	78,056							
Funding Not Yet Identified	\$	61,944							

		5 YEAR EXPENDITURE PLAN																		
Prior Years 2018/19 Act		.8/19 Act	2019/20 EAs		2020/21		2021/22			2022/23 2023/24		2023/24	2024/25		<b>Future Years</b>		Total			
	\$	22,392	\$	17,805	\$	-	\$	37,859	\$	-	\$	-	\$	-	\$	-	\$	61,944	\$	140,000

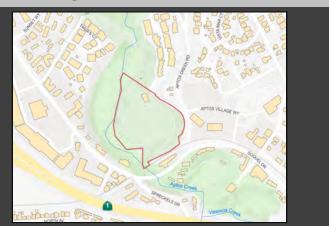
CIP NUMBER: P-P-3 SUPERVISORIAL DISTRICT(S): 2

MASTER PROJECT NUMBER: 191162, 191998 DISTRICT/CSA: N/A

OTHER PROJECT NUMBERS: RP1051 STRATEGIC PLAN: 4.A, 4.C, 5.B, 6.C

# APTOS VILLAGE PARK DEFERRED MAINTENANCE





PROJECT TYPE: Park
FUNDING STATUS: Partially Funded

PROJECT STATUS: Partially Funded
PROJECT STATUS: Preliminary, Design

LOCATION: Mid County
PLANNING AREA: Aptos

**ESTIMATED COMPLETION DATE: TBD** 

#### **DESCRIPTION & BACKGROUND:**

This necessary deferred maintenance and improvement project is in the concept phase. It includes building repairs, kitchen remodel, windows and lighting upgrades, and ADA improvements, as well as additional park features and improvements to be defined.

### **IMPACT TO OPERATIONS:**

Park refurbishment and upgrades are anticipated to preserve park infrastructure assets, reduce maintenance costs and increase use.

ESTIMATED PROJECT COSTS									
Initial Estimate	TBD								
Preliminary	\$	1							
Design	\$	ı							
Acquisition	\$	-							
Construction	\$	-							
Other	\$	-							
Total Estimated Cost	\$	-							

FUNDING SOURCES								
Deferred Maintenance Bond	\$	8,893						
Measure G Funds	\$	435,000						
	\$	1						
	\$	-						
	\$	-						
	\$	-						
Total Project Funding	\$	443,893						
Funding Not Yet Identified	\$	-						

	5 YEAR EXPENDITURE PLAN																	
Prior	Years	2018/	19 Act	2019/	'20 EAs	2	2020/21		2021/22		2022/23	2	2023/24	20	24/25	Futu	re Years	Total
\$	8,893	\$	-	\$	-	\$	435,000	\$	-	\$	-	\$	-	\$	-	\$	-	\$ 443,893

CIP NUMBER: P-P-4 SUPERVISORIAL DISTRICT(S): 2

MASTER PROJECT NUMBER: 194954, 191152 DISTRICT/CSA: N/A
OTHER PROJECT NUMBERS: RP0212 STRATEGIC PLAN: 6.C

# BERT SCOTT ESTATE DEFERRED MAINTENANCE





PROJECT TYPE: Park
FUNDING STATUS: Partially Funded
PROJECT STATUS: Preliminary

**LOCATION:** South County **PLANNING AREA:** Eureka

**ESTIMATED COMPLETION DATE: TBD** 

### **DESCRIPTION & BACKGROUND:**

This necessary deferred maintenance project includes: public access improvements and roof replacement.

### **IMPACT TO OPERATIONS:**

Site refurbishment and upgrades are anticipated to preserve park infrastructure assets, reduce maintenance costs and increase use.

ESTIMATED PRO	DECT COSTS	
Initial Estimate	\$	565,000
Preliminary	\$	-
Design	\$	-
Acquisition	\$	-
Construction	\$	565,000
Other	\$	-
Total Estimated Cost	\$	565,000

ESTIMATED DECLECT COSTS

FUNDING SOUP	RCES	
Eureka Park Dedication Fund	\$	93,433
Fund 40 Fund Balance	\$	44,940
	\$	-
	\$	-
	\$	-
	\$	-
Total Project Funding	\$	138,373
Funding Not Yet Identified	\$	426,627

	5 YEAR EXPENDITURE PLAN																		
Pi	Prior Years 2018/19			19 Act	2019/	20 EAs	2020/21	2021/22		2022/23		2023/24		2024/25		Fut	ture Years	Total	
\$	-		\$	-	\$	-	\$ 138,373	\$	-	\$	-	\$	-	\$	-	\$	426,627	\$	565,000

CIP NUMBER: P-P-5 SUPERVISORIAL DISTRICT(S): 1

**MASTER PROJECT NUMBER:** 194956, 191162, 134988 **DISTRICT/CSA:** N/A

OTHER PROJECT NUMBERS: RP1052, RP1053, RP1054, RD0001 STRATEGIC PLAN: 4.A, 6.C

# BROMMER PARK PARK IMPROVEMENTS





**PROJECT TYPE:** Park

FUNDING STATUS: Partially Funded

**PROJECT STATUS:** Design

LOCATION: Mid County
PLANNING AREA: Live Oak

**ESTIMATED COMPLETION DATE: TBD** 

### **DESCRIPTION & BACKGROUND:**

This improvement project includes turf removal and replacement to improve conditions, elevations and dimensions. Amenities include: benches, shade covers, backstop, portable youth soccer goals and outfield fencing. The restroom roof was replaced in 2018/19 with deferred maintenance funding, and the courts were restriped in 2019/20 partially funded with donations. Parks continues to pursue grants for this project.

### **IMPACT TO OPERATIONS:**

This project will increase youth opportunity and use by meeting the youth field public health and safety requirements. Water conservation and efficiency will be increased by the installation of weather-based irrigation controller, moisture sensors/irrigation controllers and an automatic leak detection and shut-off flow meter.

Initial Estimate	\$ 904,200
Preliminary	\$ -
Design	\$ -
Acquisition	\$ -
Construction	\$ 904,200
Other	\$ -
Total Estimated Cost	\$ 904,200

**ESTIMATED PROJECT COSTS** 

FUNDING SOURCES										
Live Oak Park Dedication Fund	\$	22,048								
Deferred Maintenance Bond	\$	2,429								
Donations	\$	2,500								
	\$	-								
	\$	-								
	\$	-								
Total Project Funding	\$	26,977								
Funding Not Yet Identified	\$	877,223								

	5 YEAR EXPENDITURE PLAN																			
Prior Years		2018/19 Act		2019/20 EAs		2020/21		2021/22		2022/23		2023/24		2024/25		Fut	ture Years		Total	
\$	3,170	\$	2,429	\$	8,496	\$	12,882	\$	-	\$	-	\$	1	\$	-	\$	877,223	\$	904,200	

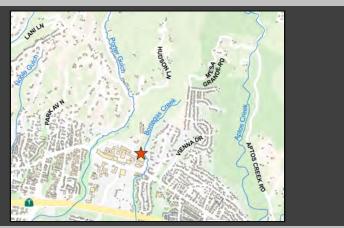
CIP NUMBER: P-P-6 SUPERVISORIAL DISTRICT(S): 2

MASTER PROJECT NUMBER: 194950 DISTRICT/CSA: N/A

OTHER PROJECT NUMBERS: TBD STRATEGIC PLAN: 3.B, 4.A

# CARMICHAEL TRAIL PARK IMPROVEMENTS





PROJECT TYPE: Park
FUNDING STATUS: Partially Funded
PROJECT STATUS: Preliminary

LOCATION: Mid County
PLANNING AREA: Aptos

**ESTIMATED COMPLETION DATE: TBD** 

### **DESCRIPTION & BACKGROUND:**

Carmichael Trail extension project includes easement acquisition, design and construction to add approximately 1/4 mile to the existing trail.

### **IMPACT TO OPERATIONS:**

The trail extension is anticipated to increase use.

ESTIMATED PR	OJECT (	COSTS
Initial Estimate	\$	120,000
Preliminary	\$	-
Design	\$	-
Acquisition	\$	-
Construction	\$	120,000
Other	\$	-
<b>Total Estimated Cost</b>	\$	120,000

FUNDING SOURCES										
Aptos Park Dedication Fund	\$	6,570								
	\$	-								
	\$	-								
	\$	-								
	\$	-								
	\$	-								
Total Project Funding	\$	6,570								
Funding Not Yet Identified	\$	113,430								

	5 YEAR EXPENDITURE PLAN																		
Prior Years		2018/19 Act		2019/20 EAs		2020/21		2021/22		2022/23		2023/24		2024/25		Fut	ure Years	Total	
\$	-	\$	-	\$	-	\$	6,570	\$	-	\$	-	\$	-	\$	-	\$	113,430	\$	120,000

CIP NUMBER: P-P-7 SUPERVISORIAL DISTRICT(S): 1

MASTER PROJECT NUMBER: 194926, 194956, 194911, 191131, 191152 DISTRICT/CSA: N/A

OTHER PROJECT NUMBERS: R00049 STRATEGIC PLAN: 1.A, 4.A, 6.A, 6.C

# CHANTICLEER PARK PHASE 1 IMPROVEMENTS





PROJECT TYPE: Park
FUNDING STATUS: Fully Funded
PROJECT STATUS: Completed

LOCATION: Mid County
PLANNING AREA: Live Oak

**ESTIMATED COMPLETION DATE:** Completed

#### **DESCRIPTION & BACKGROUND:**

Phase 1 development of Chanticleer Park included LEO's Haven, the first inclusive playground in Santa Cruz County, a community garden area, pathways, parking, restrooms, and interim off-leash dog areas and bicycle pump track. Construction was completed in January 2020 and now the park is open to the public.

### **IMPACT TO OPERATIONS:**

**Total Estimated Cost** 

The newly developed park provides enhanced outdoor experience. Additional maintenance costs for the newly developed park are estimated at approximately \$75,000 a year.

ESTIMATED PRO	JECT COSTS	
Initial Estimate	\$	4,620,409
Preliminary	\$	-
Design	\$	502,593
Acquisition	\$	-
Construction	\$	4,664,983
Other	\$	-

\$

FUNDING SOUR	CES	
Grants	\$	852,210
Measure G Funds	\$	1,125,000
Live Oak Park Dedication Fund	\$	223,706
Parks Special Revenue	\$	636,406
Fund 40- District 1	\$	156,577
Parks CSA11 Funding	\$	219,727
Donations	\$	1,953,950
Total Project Funding	\$	5,167,576
Funding Not Yet Identified	\$	-

5 YEAR EXPENDITURE PLAN									
<b>Prior Years</b>	2018/19 Act	2019/20 EAs	2020/21	2021/22	2022/23	2023/24	2024/25	<b>Future Years</b>	Total
\$ 307,040	\$ 1,610,561	\$ 3,246,035	\$ 3,940	\$ -	\$ -	\$ -	\$ -	\$ -	\$ 5,167,576

5,167,576

CIP NUMBER: P-P-31 SUPERVISORIAL DISTRICT(S): 1

MASTER PROJECT NUMBER: TBD DISTRICT/CSA: N/A

OTHER PROJECT NUMBERS: TBD STRATEGIC PLAN: 2.B, 4.A, 6.C

### CHANTICLEER PARK PHASE 2 IMPROVEMENTS





PROJECT TYPE: Park
FUNDING STATUS: Unfunded

PROJECT STATUS: Preliminary, Design

LOCATION: Mid County
PLANNING AREA: Live Oak

**ESTIMATED COMPLETION DATE: TBD** 

#### **DESCRIPTION & BACKGROUND:**

Phase 2 development of Chanticleer Park includes picnic pavilions including separate reservable picnic areas, tennis and bocce courts, a small skate feature, rehabilitation and conversion of the existing house into office space, relocation and refurbishment of the tank house, additional walkways, turf area, and the water recharge element. Initial funding will come from cost savings from prior phase. Parks continues to pursue grants and other funding sources for this project.

#### **IMPACT TO OPERATIONS:**

The additional features at the park will provide enhanced outdoor experience. Additional maintenance costs associated with the additional park features are to be determined.

ESTIMATED PRO	DJECT	COSTS
Initial Estimate	\$	3,450,000
Preliminary	\$	1
Design	\$	450,000
Acquisition	\$	-
Construction	\$	3,000,000
Other	\$	-
Total Estimated Cost	\$	3,450,000

FUNDING SOUR	CES	
TBD	\$	-
	\$	-
	\$	-
	\$	=
	\$	-
	\$	=
Total Project Funding	\$	-
Funding Not Yet Identified	\$	3,450,000

							5	YEAF	REXPEN	DITU	IRE PLAN							
Prio	r Years	2018,	/19 Act	2019/	'20 EAs	202	0/21	2021/22		2022/23		2023/24		20	24/25	<b>Future Years</b>	Total	
\$	-	\$	-	\$	-	\$	-	\$	-	\$	-	\$	-	\$	-	\$ 3,450,000	\$ 3,450,000	

CIP NUMBER: P-P-8 SUPERVISORIAL DISTRICT(S): 3

MASTER PROJECT NUMBER: 191162 DISTRICT/CSA: N/A

OTHER PROJECT NUMBERS: RP1161 STRATEGIC PLAN: 4.A, 6.A, 6.C

## DAVENPORT LANDING RESTROOM REPLACEMENT





**PROJECT TYPE:** Park

**FUNDING STATUS:** Fully Funded **PROJECT STATUS:** Completed

**LOCATION:** North County

**PLANNING AREA:** North Coast

**ESTIMATED COMPLETION DATE:** Completed

#### **DESCRIPTION & BACKGROUND:**

This necessary deferred maintenance project included replacing the restroom.

#### **IMPACT TO OPERATIONS:**

Park refurbishment and upgrades are anticipated to reduce maintenance costs by approximately \$750/year and increase use.

ESTIMATED PRO	JECT COSTS	
Initial Estimate	\$	100,000
Preliminary	\$	-
Design	\$	22,953
Acquisition	\$	-
Construction	\$	122,440
Other	\$	-
Total Estimated Cost	\$	145,393

FUNDING SOUP	RCES	
Deferred Maintenance Bond	\$	145,393
	\$	-
	\$	-
	\$	-
	\$	-
	\$	-
Total Project Funding	\$	145,393
Funding Not Yet Identified	\$	-

I								5 '	<b>YEAI</b>	R EXPEN	DIT	5 YEAR EXPENDITURE PLAN														
	Prior Years 2018/19 Act			20:	19/20 EAs	2020/21 2021/22					2022/23 2023/24			202	4/25	Future Years			Total							
	\$	8,878	\$	14,074	\$	122,440	\$	-	\$	-	\$	-	\$	-	\$	-	\$	-	\$	145,393						

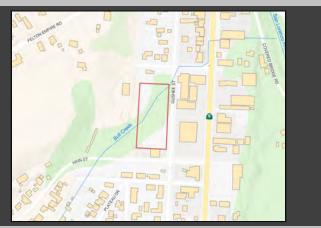
CIP NUMBER: P-P-9 SUPERVISORIAL DISTRICT(S): 5

**MASTER PROJECT NUMBER:** 191132, 191152, 194911 **DISTRICT/CSA:** N/A

**OTHER PROJECT NUMBERS:** R00018 **STRATEGIC PLAN:** 1.A, 2.B, 4.A, 4.B, 4.C, 6.A, 6.C

### FELTON DISCOVERY PARK PARK DEVELOPMENT





PROJECT TYPE: Park

**FUNDING STATUS:** Fully Funded **PROJECT STATUS:** Completed

LOCATION: North County
PLANNING AREA: San Lorenzo

**ESTIMATED COMPLETION DATE:** Completed

#### **DESCRIPTION & BACKGROUND:**

This project included construction of a new outdoor discovery park and accessible trail adjacent to the new Felton Library, including play features, a learning area, plantings and interpretive elements.

#### **IMPACT TO OPERATIONS:**

The newly developed park will provide enhanced outdoor experience. Additional maintenance costs for the park are estimated at approximately \$34,000 annually.

ESTIMATED PRO	JECT C	OSTS
Initial Estimate	\$	440,000
Preliminary	\$	-
Design	\$	235,391
Acquisition	\$	-
Construction	\$	1,886,482
Other	\$	-
Total Estimated Cost	\$	2,121,873

FUNDING SOUR	CES	
State Funds	\$	1,000,000
Outdoor Edu Facility Grant	\$	395,000
Measure G Funds	\$	400,000
Fund 40- District 5 & Fund Balance	\$	102,873
Donations	\$	224,000
	\$	-
Total Project Funding	\$	2,121,873
Funding Not Yet Identified	\$	-

ı			5 YEAR EXPENDITURE PLAN															
ĺ	Prior Years 2018/19 Act		20	19/20 EAs	2020/21 2021/22				2022/23 202			23/24	20	24/25	Futu	ire Years	Total	
	\$ 12,038	\$	167,116	\$	1,942,719	\$	-	\$	-	\$	-	\$	-	\$	-	\$	-	\$ 2,121,873

CIP NUMBER: P-P-10 SUPERVISORIAL DISTRICT(S): 2

MASTER PROJECT NUMBER: 194951 DISTRICT/CSA: N/A

OTHER PROJECT NUMBERS: R00154 STRATEGIC PLAN: 4.A, 4.B, 6.C

### FREEDOM LAKE RESTORATION





PROJECT TYPE: Park
FUNDING STATUS: Partially Funded
PROJECT STATUS: Preliminary

LOCATION: South County
PLANNING AREA: Aptos Hills

**ESTIMATED COMPLETION DATE: TBD** 

#### **DESCRIPTION & BACKGROUND:**

Improvements include an evaluation of options for removal of hyacinth and other invasive plants, and the restoration of open water habitat and recreational access at Freedom Lake.

#### **IMPACT TO OPERATIONS:**

Lake restoration is anticipated to preserve park infrastructure assets, reduce maintenance costs and increase use.

ESTIMATED PRO	DJECT	COSTS
Initial Estimate	\$	1,000,000
Preliminary	\$	1
Design	\$	-
Acquisition	\$	-
Construction	\$	1,000,000
Other	\$	
Total Estimated Cost	\$	1,000,000

FUNDING SOUR	CES	
Aptos Hills Park Dedication Fund	\$	44,819
	\$	-
	\$	-
	\$	-
	\$	-
	\$	-
Total Project Funding	\$	44,819
Funding Not Yet Identified	\$	955,181

	5 YEAR EXPENDITURE PLAN																		
Prior Years		2018/19 Act		2019/20 EAs		2020/21		2021/22		2022/23		2023/24		20	24/25	Fut	ure Years	Total	
\$	-	\$	-	\$	-	\$	44,819	\$	-	\$	-	\$	-	\$	-	\$	955,181	\$ :	1,000,000

CIP NUMBER: P-P-11 SUPERVISORIAL DISTRICT(S): 1

**MASTER PROJECT NUMBER:** 194963,197217,191152,191877,194911 **DISTRICT/CSA:** N/A

**OTHER PROJECT NUMBERS:** R00318,R00322,R00324,RG4004 **STRATEGIC PLAN:** 1.A, 2.B, 3.B, 4.A, 4.B, 5.B, 6.C

### HEART OF SOQUEL PHASE 2 AND 3 IMPROVEMENTS



WILDER DE CHARTS OF THE STATE O

PROJECT TYPE: Park
FUNDING STATUS: Fully Funded
PROJECT STATUS: Construction

LOCATION: Mid County
PLANNING AREA: Soquel

**ESTIMATED COMPLETION DATE:** 2020/21

#### **DESCRIPTION & BACKGROUND:**

Phases 2 & 3 of the project will extend the Heart of Soquel Park Plaza's existing pathway and riparian restoration project, and create a continuous walking loop around Soquel Creek within the Soquel Village, consistent with the adopted Soquel Village Plan. Construction is anticipated to start in Summer 2020.

#### **IMPACT TO OPERATIONS:**

The newly developed park will provide access to natural resources and enhance outdoor experience in parks and outdoor activities. There will be additional maintenance costs of approximately \$55,000 annually starting in 2020/21.

ESTIMATED PRO	JECT C	COSTS
Initial Estimate	\$	1,500,000
		·
Preliminary	\$	1
Design	\$	508,630
Acquisition	\$	304,172
Construction	\$	1,894,933
Other	\$	275,281
Total Estimated Cost	\$	2,983,016

FUNDING SOUR	RCES	
Grants	\$	1,622,253
Fund 40- District 1	\$	276,111
Measure G Funds	\$	530,000
Soquel Park Dedication Fund	\$	242,217
Former RDA Bond Funds	\$	312,435
Total Project Funding	\$	2,983,016
Funding Not Yet Identified	\$	-

ı		5 YEAR EXPENDITURE PLAN														
I	Prior Years 2018/19 Act		2019/20 EAs 2020/21		2021/22	2022/23	2023/24	2024/25	<b>Future Years</b>	Total						
	\$ 244,844	\$ 159,812	\$ 600,076	\$ 1,978,284	\$ -	\$ -	\$ -	\$ -	\$ -	\$ 2,983,016						

CIP NUMBER: P-P-12 SUPERVISORIAL DISTRICT(S): 2

MASTER PROJECT NUMBER: 194950, 134989 DISTRICT/CSA: N/A

OTHER PROJECT NUMBERS: RP0104, RP1104 STRATEGIC PLAN: 4.A, 6.A, 6.C

### HIDDEN BEACH PLAYGROUND REPLACEMENT





PROJECT TYPE: Park

**FUNDING STATUS:** Partially Funded **PROJECT STATUS:** Design, Construction

**LOCATION:** South County **PLANNING AREA:** Aptos

**ESTIMATED COMPLETION DATE: 2020/21** 

#### **DESCRIPTION & BACKGROUND:**

The project consists of playground equipment replacement, ADA improvements, and other necessary park improvements. The Parks Department will be cooperating with community fundraising efforts and proceeding with grant writing efforts to secure funding for completion of this project.

#### **IMPACT TO OPERATIONS:**

Park refurbishment and upgrades are anticipated to reduce maintenance costs and increase use.

ESTIIVIATED PRO	DECT COS	13
Initial Estimate	\$	350,000
Preliminary	\$	-
Design	\$	-
Acquisition	\$	-
Construction	\$	350,000
Other	\$	-
<b>Total Estimated Cost</b>	\$	350,000

ESTIMATED PROJECT COSTS

FUNDING SOUR	RCES	
Aptos Park Dedication Fund	\$	103,680
Donations	\$	20,706
	\$	-
	\$	-
	\$	-
	\$	-
Total Project Funding	\$	124,386
Funding Not Yet Identified	\$	225,614

		5 YEAR EXPENDITURE PLAN																
Prior Years		2018/19 Act		2019/20 EAs	2020/21 2021/22		2021/22	2022/23		2023/24		2024/25		Fut	ture Years	Total		
	\$	-	\$	13,605	\$ -	\$ 110,781	\$	-	\$	-	\$	-	\$	-	\$	225,614	\$	350,000

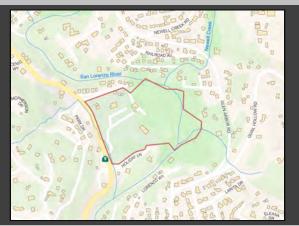
CIP NUMBER: P-P-13 SUPERVISORIAL DISTRICT(S): 5

MASTER PROJECT NUMBER: 191162 DISTRICT/CSA: N/A

OTHER PROJECT NUMBERS: R00005,R00203,R00204,R00215, RP0004, RP1057 STRATEGIC PLAN: 4.A, 5.B, 6.A, 6.C

### HIGHLANDS PARK DEFERRED MAINTENANCE





**PROJECT TYPE:** Park

FUNDING STATUS: Partially Funded

**PROJECT STATUS:** Design

**LOCATION:** North County

PLANNING AREA: San Lorenzo

**ESTIMATED COMPLETION DATE: TBD** 

#### **DESCRIPTION & BACKGROUND:**

As part of this necessary deferred maintenance project, the Senior Center was painted and the Children's Center roof was replaced in 2017/18. Outstanding items include replacing the main house roof, replacing septic systems, irrigation water conservation upgrades, painting main house, and parking lot repairs and resurfacing.

#### **IMPACT TO OPERATIONS:**

Park refurbishment and upgrades are anticipated to preserve park infrastructure assets, reduce maintenance costs and increase use.

322,000
-
-
1
420,000
-
420,000

ESTIMATED PROJECT COSTS

FUNDING SOU	RCES	
Deferred Maintenance Bond	\$	62,264
	\$	-
	\$	-
	\$	-
	\$	-
	\$	-
Total Project Funding	\$	62,264
Funding Not Yet Identified	\$	357,736

		5 YEAR EXPENDITURE PLAN																		
Prior Years		2018/	2018/19 Act		/20 EAs	2020/21		2021/22		2022/23		2023/24		2024/25		Future Years		Total		
	\$	57,264	\$	-	\$	-	\$	5,000	\$	-	\$	-	\$	-	\$	-	\$	357,736	\$	420,000

CIP NUMBER: P-P-14 SUPERVISORIAL DISTRICT(S): 2

MASTER PROJECT NUMBER: 191162 DISTRICT/CSA: N/A
OTHER PROJECT NUMBERS: R00205 STRATEGIC PLAN: 6.C

### MERK ROAD PROPERTY ROOF REPLACEMENT





**PROJECT TYPE:** Park

FUNDING STATUS: Partially Funded

PROJECT STATUS: Preliminary, Design

LOCATION: South County
PLANNING AREA: Eureka

**ESTIMATED COMPLETION DATE: 2020/21** 

#### **DESCRIPTION & BACKGROUND:**

This necessary deferred maintenance project includes repairs and/or replacement of the roof.

#### **IMPACT TO OPERATIONS:**

Roof upgrades are anticipated to preserve park infrastructure assets, reduce liability, and reduce future maintenance costs.

ESTIMATED PR	OJECT (	COSTS
Initial Estimate	\$	30,000
Preliminary	\$	-
Design	\$	-
Acquisition	\$	-
Construction	\$	30,000
Other	\$	-
Total Estimated Cost	\$	30,000

FUNDING SOUP	RCES	
Deferred Maintenance Bond	\$	30,000
	\$	-
	\$	•
	\$	-
	\$	-
	\$	-
Total Project Funding	\$	30,000
Funding Not Yet Identified	\$	-

	5 YEAR EXPENDITURE PLAN																			
Prior Years		ears	2018/19 Act		2019/20 EAs		2020/21		2021/22		2022/23		2023/24		2024/25		Future Years		Total	
\$		-	\$	-	\$	-	\$	30,000	\$	-	\$	-	\$	-	\$	-	\$	-	\$	30,000

CIP NUMBER: P-P-15 SUPERVISORIAL DISTRICT(S): 4

MASTER PROJECT NUMBER: 194958, 191162 DISTRICT/CSA: N/A

OTHER PROJECT NUMBERS: R00105 STRATEGIC PLAN: 4.A, 6.A, 6.C

# MESA VILLAGE PARK DEFERRED MAINTENANCE AND PARK IMPROVEMENTS





PROJECT TYPE: Park
FUNDING STATUS: Partially Funded

**PROJECT STATUS:** Partially Funded **PROJECT STATUS:** Preliminary, Design

**LOCATION:** South County **PLANNING AREA:** Pajaro

**ESTIMATED COMPLETION DATE: TBD** 

#### **DESCRIPTION & BACKGROUND:**

In 2018/19, the restroom roof was replaced. Further improvements, including ADA pathways, are in the preliminary concept stage.

#### **IMPACT TO OPERATIONS:**

Park refurbishment and upgrades are anticipated to preserve park infrastructure assets, reduce maintenance costs and increase use.

ESTIMATED PR	OJECT COSTS	
Initial Estimate	TBD	
Preliminary	\$ -	
Design	\$ -	
Acquisition	\$ -	
Construction	\$ -	
Other	\$ -	
Total Estimated Cost	\$ -	

FUNDING SOUF	RCES	
Pajaro Park Dedication Fund	\$	24,624
Deferred Maintenance Bond	\$	7,374
	\$	1
	\$	-
	\$	-
	\$	-
Total Project Funding	\$	31,998
Funding Not Yet Identified	\$	-

		5 YEAR EXPENDITURE PLAN																		
Prior Years 2018		3/19 Act	t 2019/20 EAs			020/21	2021/22	2022/23		2023/24		2024/25		Future Years		Total				
	\$	-	\$	7,374	\$	-	\$	24,624	\$	-	\$	-	\$	-	\$	-	\$	-	\$	31,998

CIP NUMBER: P-P-16 SUPERVISORIAL DISTRICT(S): 1

MASTER PROJECT NUMBER: 191162, 194956 DISTRICT/CSA: N/A

OTHER PROJECT NUMBERS: R00056 STRATEGIC PLAN: 4.A, 4.B, 4.D, 6.C

### MORAN LAKE PARK PARK IMPROVEMENTS





PROJECT TYPE: Park
FUNDING STATUS: Partially Funded
PROJECT STATUS: Preliminary

LOCATION: Mid County
PLANNING AREA: Live Oak

**ESTIMATED COMPLETION DATE: TBD** 

#### **DESCRIPTION & BACKGROUND:**

Parks is actively seeking grants to complete the CEQA process, update the habitat management plan, and implement park improvements, including: habitat restoration; hazard mitigation; removal of non-native trees; restroom improvements; trail improvements; asphalt parking lot replacement; correction of stream flows to diminish erosion; interpretative/educational panels; and Monarch Butterfly habitat protection.

#### **IMPACT TO OPERATIONS:**

Park refurbishment and upgrades are anticipated to reduce liability and maintenance costs and increase use. There will be additional maintenance costs for newly developed parts of the park.

Initial Estimate	\$ 1,000,000
Preliminary	\$ 675,000
Design	\$ -
Acquisition	\$ -
Construction	\$ 1,025,000
Other	\$ -
Total Estimated Cost	\$ 1,700,000

**ESTIMATED PROJECT COSTS** 

FUNDING SOUR	CES	
Live Oak Park Dedication Fund	\$	13,000
Deferred Maintenance Bond	\$	30,000
Liability Fund	\$	50,000
	\$	-
	\$	-
	\$	-
Total Project Funding	\$	93,000
Funding Not Yet Identified	\$	1,607,000

		5 YEAR EXPENDITURE PLAN																
Prior Years 20				8/19 Act	2019,	/20 EAs	2	020/21		2021/22		2022/23	2	2023/24	2024	/25	Future Years	Total
	\$	50,000	\$	6,415	\$	-	\$	36,585	\$		\$	•	\$		\$	-	\$ 1,607,000	\$ 1,700,000

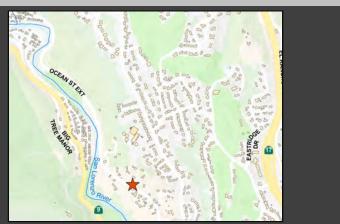
CIP NUMBER: P-P-17 SUPERVISORIAL DISTRICT(S): 5

MASTER PROJECT NUMBER: 194953 DISTRICT/CSA: N/A

OTHER PROJECT NUMBERS: TBD STRATEGIC PLAN: 3.B, 4.A, 4.B

### OCEAN STREET EXTENSION TRAIL





**PROJECT TYPE:** Park **FUNDING STATUS:** Partially Funded

PROJECT STATUS: Preliminary, Design

LOCATION: North County
PLANNING AREA: Carbonera

**ESTIMATED COMPLETION DATE: TBD** 

#### **DESCRIPTION & BACKGROUND:**

The first phase of this project includes a survey of any existing trail from Ocean Street Extension to the Graham Hill Showgrounds, and is fully funded. The next phase, based on the survey, will include trail upgrades, new signage and associated amenities, and is partially funded.

#### **IMPACT TO OPERATIONS:**

Trail refurbishment and upgrades are anticipated to reduce maintenance costs and increase access and use.

ESTIMATED PRO	DJECT (	COSTS
Initial Estimate	\$	30,000
Preliminary	\$	-
Design	\$	-
Acquisition	\$	1
Construction	\$	350,000
Other	\$	30,000
Total Estimated Cost	\$	380,000

FUNDING SOUR	CES	
Carbonera Park Dedication Fund	\$	133,092
	\$	-
	\$	-
	\$	-
	\$	-
	\$	-
Total Project Funding	\$	133,092
Funding Not Yet Identified	\$	246,908

I		5 YEAR EXPENDITURE PLAN																		
Prior Years		2018/19 Act		2019/20 EAs		2020/21		2021/22		2022/23		2023/24		2024/25		Future Years		Total		
	\$	-	\$	-	\$	-	\$	133,092	\$	-	\$	-	\$	-	\$	-	\$	246,908	\$	380,000

CIP NUMBER: P-P-124 SUPERVISORIAL DISTRICT(S): 2

MASTER PROJECT NUMBER: 191152, 194958 DISTRICT/CSA: N/A

OTHER PROJECT NUMBERS: RP0009 STRATEGIC PLAN: 4.A, 6.A, 6.C

### PINTO LAKE PARK BIKE PUMP TRACK





PROJECT TYPE: Park
FUNDING STATUS: Fully Funded
PROJECT STATUS: Completed

**LOCATION:** South County **PLANNING AREA:** Pajaro

**ESTIMATED COMPLETION DATE:** Completed

#### **DESCRIPTION & BACKGROUND:**

This project included: construction of a pump track that appeals to all ages and abilities, and access improvements to the pump track area.

#### **IMPACT TO OPERATIONS:**

There is additional maintenance cost of approximately \$/ year for the newly developed park feature, which is being heavily used.

ESTIMATED PRO	OJECT C	OSTS
Initial Estimate	\$	150,000
Preliminary	\$	-
Design	\$	33,541
Acquisition	\$	-
Construction	\$	148,017
Other	\$	-
Total Estimated Cost	\$	181,558

FUNDING SOU	RCES	
Grants	\$	15,477
Pajaro Park Dedication Fund	\$	46,081
Fund 40 - District 4	\$	120,000
	\$	-
	\$	-
	\$	-
Total Project Funding	\$	181,558
Funding Not Yet Identified	\$	-

	5 YEAR EXPENDITURE PLAN														
Prior Years	2018/19 Act	2019/20 EAs	2020/21	2021/22	2022/23	2023/24	2024/25	<b>Future Years</b>	Total						
\$ 28,928	\$ 152,630	\$ -	\$ -	\$ -	\$ -	\$ -	\$ -	\$ -	\$ 181,558						

139

CIP NUMBER: P-P-18 **SUPERVISORIAL DISTRICT(S): 2** 

**MASTER PROJECT NUMBER: 191162, 194958 DISTRICT/CSA:** N/A

OTHER PROJECT NUMBERS: R00106, R00206, R00207, R00214 STRATEGIC PLAN: 4.A, 4.B, 6.C

#### PINTO LAKE PARK **DEFERRED MAINTENANCE AND IMPROVEMENTS**





**PROJECT TYPE:** Park FUNDING STATUS: Partially Funded

**PLANNING AREA:** Pajaro PROJECT STATUS: Preliminary, Design

**ESTIMATED COMPLETION DATE: TBD** 

**LOCATION: South County** 

#### **DESCRIPTION & BACKGROUND:**

This necessary deferred maintenance and improvement project includes: modular administration buildings, bathroom renovation, playground replacement/refurbishment, water conservation measures, and repairs to the parking lot, pier and back house.

#### **IMPACT TO OPERATIONS:**

Park refurbishment and upgrades are anticipated to preserve park infrastructure assets, reduce maintenance costs and increase use.

Initial Estimate	\$ 1,165,000
Preliminary	\$ -
Design	\$ -
Acquisition	\$ -
Construction	\$ 1,165,000
Other	\$ -
Total Estimated Cost	\$ 1,165,000

**ESTIMATED PROJECT COSTS** 

FUNDING SOUR	RCES	
Pajaro Park Dedication Fund	\$	61,345
Deferred Maintenance Bond	\$	50,000
	\$	-
	\$	-
	\$	-
	\$	=
Total Project Funding	\$	111,345
Funding Not Yet Identified	\$	1,053,655

ı	5 YEAR EXPENDITURE PLAN																				
	Prio	Prior Years 2018/19 Act		/19 Act	201	19/20 EAs	2020/21		2021/22		2022/23		2023/24		2024/25		Futi	<b>Future Years</b>		Total	
	\$	10,284	\$	-	\$	17,448	\$	83,615	\$	-	\$	-	\$	-	\$	-	\$ 1	1,053,653	\$ 1,	,165,000	

CIP NUMBER: P-P-19 SUPERVISORIAL DISTRICT(S): 5

MASTER PROJECT NUMBER: 191162 DISTRICT/CSA: N/A

**OTHER PROJECT NUMBERS:** R00009, R00208, R00213, RP0208 **STRATEGIC PLAN:** 4.A, 5.B, 6.A, 6.C

### QUAIL HOLLOW RANCH DEFERRED MAINTENANCE





PROJECT TYPE: Park
FUNDING STATUS: Partially Funded

PROJECT STATUS: Design, Construction

LOCATION: North County

PLANNING AREA: San Lorenzo

**ESTIMATED COMPLETION DATE: TBD** 

#### **DESCRIPTION & BACKGROUND:**

As part of this necessary deferred maintenance project, the roof was replaced in 2019/20. Outstanding items include: electrical and septic systems replacement, barn fencing, and other house repairs: siding, painting, and deck stabilization.

#### **IMPACT TO OPERATIONS:**

Park refurbishment and upgrades are anticipated to preserve park infrastructure assets, reduce maintenance costs and increase use.

ESTIMATED PRO	DJECT (	COSTS
Initial Estimate	\$	300,000
Preliminary	\$	-
Design	\$	-
Acquisition	\$	-
Construction	\$	400,000
Other	\$	-
Total Estimated Cost	\$	400,000

FUNDING SOURCES										
Deferred Maintenance Bond	\$	63,881								
	\$	-								
	\$	-								
	\$	=								
	\$	-								
	\$	=								
Total Project Funding	\$	63,881								
Funding Not Yet Identified	\$	336,119								

	5 YEAR EXPENDITURE PLAN																		
Prior Years 2018/19 Act		201	19/20 EAs	2020/21			2021/22		2022/23		2023/24		2024/25		ure Years	Total			
\$	-	\$	1,100	\$	62,781	\$	-	\$	-	\$	-	\$	-	\$	-	\$	336,119	\$	400,000

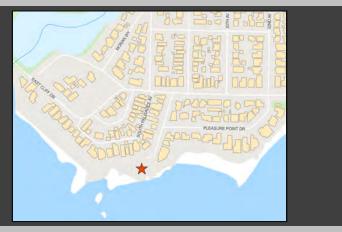
CIP NUMBER: P-P-20 SUPERVISORIAL DISTRICT(S): 1

MASTER PROJECT NUMBER: 194956, 134922 DISTRICT/CSA: N/A

OTHER PROJECT NUMBERS: RP0065 STRATEGIC PLAN: 4.A, 4.B, 6.C

### ROCKVIEW COASTAL ACCESS IMPROVEMENTS





**PROJECT TYPE:** Park

**FUNDING STATUS:** Partially Funded **PROJECT STATUS:** Preliminary, Design

LOCATION: Mid County

**PLANNING AREA:** Live Oak

**ESTIMATED COMPLETION DATE:** 2021/22

#### **DESCRIPTION & BACKGROUND:**

This improvement projects includes design and construction of new coastal access and mini-park.

#### **IMPACT TO OPERATIONS:**

There will be additional maintenance costs for the newly developed coastal access, which will also increase use.

	ESTIMATED PROJECT COSTS									
	Initial Estimate	\$	550,000							
•										
	Droliminan	Ċ								

Preliminary	\$ -
Design	\$ -
Acquisition	\$ -
Construction	\$ 550,000
Other	\$ -
<b>Total Estimated Cost</b>	\$ 550,000

FUNDING SOURCES										
Mid County Coastal Trust Fund	\$	340,000								
Live Oak Park Dedication Fund	\$	8,696								
Donations	\$	2,600								
	\$									
	\$	-								
	\$	-								
Total Project Funding	\$	351,296								
Funding Not Yet Identified	\$	198,704								

	5 YEAR EXPENDITURE PLAN																		
Prior Years 2018/19 Act		/19 Act	2019/	/20 EAs	2020/21			2021/22		2022/23		2023/24		2024/25		ure Years	Total		
\$	7,001	\$	-	\$	-	\$	344,295	\$	-	\$	-	\$	-	\$	-	\$	198,704	\$	550,000

CIP NUMBER: P-P-21 SUPERVISORIAL DISTRICT(S): 2

MASTER PROJECT NUMBER: 191162, 194951 DISTRICT/CSA: N/A

OTHER PROJECT NUMBERS: R00108, RP0108 STRATEGIC PLAN: 4.A, 6.A, 6.C

### SCOTT PARK DEFERRED MAINTENANCE AND IMPROVEMENTS





PROJECT TYPE: Park

**FUNDING STATUS:** Partially Funded **PROJECT STATUS:** Design, Construction

LOCATION: South County
PLANNING AREA: Aptos Hills

**ESTIMATED COMPLETION DATE: TBD** 

#### **DESCRIPTION & BACKGROUND:**

This project includes deferred maintenance (parking lot repair, stairway replacement) and improvements (electrical upgrades, additional paving, fencing, and other amenities). A new picnic pavilion was installed in 2019/20.

#### **IMPACT TO OPERATIONS:**

Park refurbishment and upgrades are anticipated to preserve park infrastructure assets, reduce maintenance costs, increase use and revenue from picnic pavilion rentals.

	 -
Initial Estimate	\$ 155,000
Preliminary	\$ -
Design	\$ -
Acquisition	\$ -
Construction	\$ 155,000
Other	\$ -
Total Estimated Cost	\$ 155,000

**ESTIMATED PROJECT COSTS** 

FUNDING SOUR		
Aptos Hills Park Dedication Fund	\$	74,738
Deferred Maintenance Bond	\$	21,032
	\$	-
	\$	-
	\$	-
	\$	-
Total Project Funding	\$	95,770
Funding Not Yet Identified	\$	59,230

5 YEAR EXPENDITURE PLAN									
Prior Years	2018/19 Act	2019/20 EAs	2020/21	2021/22	2022/23	2023/24	2024/25	<b>Future Years</b>	Total
\$ -	\$ -	\$ 26,835	\$ 68,935	\$ -	\$ -	\$ -	\$ -	\$ 59,230	\$ 155,000

CIP NUMBER: P-P-22 SUPERVISORIAL DISTRICT(S): 2

MASTER PROJECT NUMBER: 194920, 194950 DISTRICT/CSA: N/A

OTHER PROJECT NUMBERS: RP1000, RP1001, R00110 STRATEGIC PLAN: 4.A, 6.A, 6.C

### SEACLIFF VILLAGE PARK PHASE 2 IMPROVEMENTS





PROJECT TYPE: Park
FUNDING STATUS: Partially Funded
PROJECT STATUS: Construction

LOCATION: South County
PLANNING AREA: Aptos

**ESTIMATED COMPLETION DATE:** 2020/21

#### **DESCRIPTION & BACKGROUND:**

In 2019/20, a public permanent restroom was installed, and a skateable feature was constructed by Friends of Santa Cruz County Parks with donations.

#### **IMPACT TO OPERATIONS:**

There will be additional maintenance costs of approximately \$28,000 annually for newly developed parts of the park starting in 2020/21.

Initial Estimate	\$ 750,000
Preliminary	\$ -
Design	\$ 102,796
Acquisition	\$ -

**ESTIMATED PROJECT COSTS** 

· · · · · · · · · · · · · · · · · · ·	Y	
Design	\$	102,796
Acquisition	\$	-
Construction	\$	559,587
Other	\$	-
Total Estimated Cost	\$	662,383

FUNDING SOUR	RCES	
Parks Special Revenue Fund	\$	9,110
Aptos Park Dedication Fund	\$	267,844
In-Kind Donations	\$	304,034
	\$	-
	\$	-
Total Project Funding	\$	580,988
Funding Not Yet Identified	\$	81,395

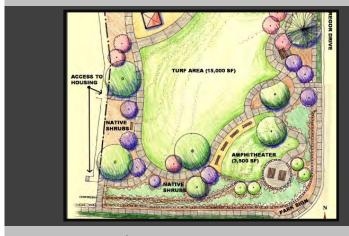
	5 YEAR EXPENDITURE PLAN																		
Pr	Prior Years 2018/19 Act				19/20 EAs	2020/21 2021/22				2022/23 2023/24			20	24/25	<b>Future Years</b>			Total	
\$	3,161	\$	740	\$	247,647	\$ 25,406	\$	-	\$	-	\$	-	\$	-	\$	81,395	\$	358,349	

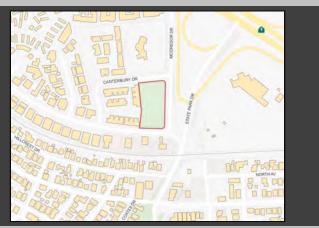
CIP NUMBER: P-P-32 SUPERVISORIAL DISTRICT(S): 2

MASTER PROJECT NUMBER: TBD DISTRICT/CSA: N/A

OTHER PROJECT NUMBERS: TBD STRATEGIC PLAN: 4.A, 6.A, 6.C

### SEACLIFF VILLAGE PARK PHASE 3 IMPROVEMENTS





PROJECT TYPE: Park
FUNDING STATUS: Unfunded

PROJECT STATUS: Preliminary, Design

**LOCATION:** South County **PLANNING AREA:** Aptos

**ESTIMATED COMPLETION DATE: TBD** 

#### **DESCRIPTION & BACKGROUND:**

Phase 3 development of Seacliff Village Park includes full landscaping, pathways, a shade structure and an amphitheater/community gathering area. Initial funding will come from cost savings from prior phase. Parks continues to pursue grants and other funding sources for this project.

#### **IMPACT TO OPERATIONS:**

Additional maintenance costs associated with the additional park features are to be determined.

ESTIMATED PRO	JECT COSTS	
Initial Estimate	\$	800,000
Preliminary	\$	=
Design	\$	-
Acquisition	\$	-
Construction	\$	800,000
Other	\$	-
Total Estimated Cost	\$	800,000

FUNDING SOURCES										
TBD	\$	-								
	\$	-								
	\$	-								
	\$	-								
	\$	-								
	\$	-								
Total Project Funding	\$	-								
Funding Not Yet Identified	\$	800,000								

	5 YEAR EXPENDITURE PLAN																	
Prior Yea	rs	2018/	19 Act	2019	/20 EAs	2020	)/21	2	2021/22	2	2022/23	20	23/24	20	024/25	Fut	ure Years	Total
\$ -		\$	-	\$	-	\$	-	\$		\$	-	\$	-	\$	-	\$	800,000	\$ 800,000

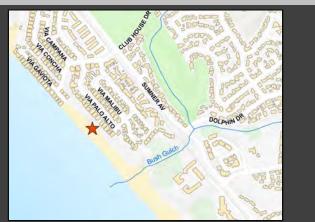
CIP NUMBER: P-P-23 SUPERVISORIAL DISTRICT(S): 2

MASTER PROJECT NUMBER: 194950 DISTRICT/CSA: N/A

OTHER PROJECT NUMBERS: R00107, RP0107 STRATEGIC PLAN: 4.A, 4.B, 6.C

# SEASCAPE BEACH COASTAL ACCESS (VIA PALO ALTO STAIRWAY) DEFERRED MAINTENANCE





PROJECT TYPE: Park
FUNDING STATUS: Partially Funded

PROJECT STATUS: Preliminary, Design

**LOCATION:** South County **PLANNING AREA:** Aptos

**ESTIMATED COMPLETION DATE: TBD** 

#### **DESCRIPTION & BACKGROUND:**

In cooperation with the Department of Public Works (DPW), this necessary deferred maintenance project includes: stairway and drainage design and re-build. Costs to be split 50/50 with DPW.

#### **IMPACT TO OPERATIONS:**

Beach access refurbishment and upgrades are anticipated to preserve park infrastructure assets, reduce maintenance costs and increase use and safety.

ESTIMATED PRO	OJECT (	COSTS
Initial Estimate	\$	220,000
Preliminary	\$	-
Design	\$	-
Acquisition	\$	-
Construction	\$	695,600
Other	\$	-
Total Estimated Cost	\$	695,600

FUNDING SOU	IRCES	
Aptos Park Dedication Fund	\$	50,000
	\$	-
	\$	-
	\$	-
	\$	-
	\$	-
Total Project Funding	\$	50,000
Funding Not Yet Identified	\$	645,600

	5 YEAR EXPENDITURE PLAN																	
Prio	r Years	2018,	/19 Act	2019/	'20 EAs	20	20/21		2021/22		2022/23	2	2023/24	20	24/25	Fut	ture Years	Total
\$	5,526	\$	-	\$	-	\$	44,474	\$	-	\$	-	\$	-	\$	-	\$	645,600	\$ 695,600

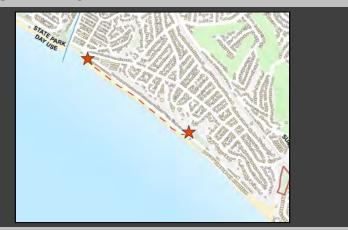
CIP NUMBER: P-P-24 SUPERVISORIAL DISTRICT(S): 2

MASTER PROJECT NUMBER: 194950, 134923 DISTRICT/CSA: N/A

OTHER PROJECT NUMBERS: R00100 STRATEGIC PLAN: 3.B, 4.A, 4.C, 6.C

# SHORE TRAIL / BEACH ISLAND PATHWAY ACCESS IMPROVEMENTS





**PROJECT TYPE:** Park

**FUNDING STATUS:** Partially Funded **PROJECT STATUS:** Preliminary, Design

**LOCATION:** South County **PLANNING AREA:** Aptos

**ESTIMATED COMPLETION DATE: TBD** 

#### **DESCRIPTION & BACKGROUND:**

This project includes: access improvements and repairs on the aging Shore Trail and re-opened Beach Island Pathway, as well as signage.

#### **IMPACT TO OPERATIONS:**

**Total Estimated Cost** 

Park refurbishment and upgrades are anticipated to preserve park infrastructure assets, reduce maintenance costs and increase use.

Initial Estimate	\$ 150,000
Preliminary	\$ -
Design	\$ -
Acquisition	\$ -
Construction	\$ 150,000
Other	\$ -

\$

**ESTIMATED PROJECT COSTS** 

FUNDING SOUR	CES	
South County Coastal Trust Fund	\$	26,382
Aptos Park Dedication Fund	\$	28,623
	\$	1
	\$	-
	\$	-
	\$	-
Total Project Funding	\$	55,005
Funding Not Yet Identified	\$	94,995

	5 YEAR EXPENDITURE PLAN																		
Prior Years 2018/19 Act			2019/20 EAs 2020/21			2021/22 2022/23			2	023/24	20	024/25	Futu	ire Years	Total				
\$	-	\$	26,382	\$	-	\$	28,623	\$	-	\$	-	\$	-	\$	-	\$	94,995	\$	150,000

150,000

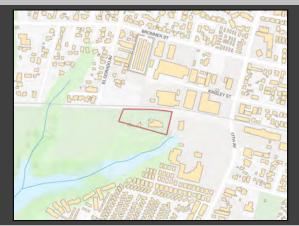
CIP NUMBER: P-P-25 SUPERVISORIAL DISTRICT(S): 1

**MASTER PROJECT NUMBER:** 191148, 191162, 194956 **DISTRICT/CSA:** N/A

**OTHER PROJECT NUMBERS:** RP0002, RP1156 **STRATEGIC PLAN:** 1.A, 2.B, 4.A, 5.B, 6.A, 6.C

## SIMPKINS FAMILY SWIM CENTER DEFERRED MAINTENANCE AND IMPROVEMENTS





PROJECT TYPE: Park
FUNDING STATUS: Partially Funded
PROJECT STATUS: Preliminary, Design

LOCATION: Mid County
PLANNING AREA: Live Oak

**ESTIMATED COMPLETION DATE:** 2021/22

#### **DESCRIPTION & BACKGROUND:**

This necessary deferred maintenance project includes: replacement of water heaters, filters for main pool, chlorine generator cells, waterslide replacement, pool deck resurfacing and main pool re-plastering. It may be necessary to temporarily close the pool facility for several months to complete the deferred maintenance, so the pool improvements should be undertaken in conjunction with the Live Oak Library Annex project and Live Oak Community Room renovations, to reduce revenue losses.

#### **IMPACT TO OPERATIONS:**

Park refurbishment and upgrades are anticipated to preserve park infrastructure assets, reduce maintenance and growing repair costs and increase use.

ESTIMATED PR	COSTS	
Initial Estimate	\$	1,600,000
Preliminary	\$	-
Design	\$	-
Acquisition	\$	
Construction	\$	3,072,000
Other	\$	1
Total Estimated Cost	\$	3,072,000

FUNDING SOURCES										
Measure G Funds	\$	1,350,000								
Deferred Maintenance Bond	\$	155,656								
Live Oak Park Dedication Fund	\$	137,679								
Donations	\$	75,000								
	\$	-								
	\$	-								
Total Project Funding	\$	1,718,335								
Funding Not Yet Identified	\$	1,353,665								

5 YEAR EXPENDITURE PLAN												
<b>Prior Years</b>	2018/19 A	2019/20 E	As 2020/21	2021/22	2022/23	23 2023/24 2024/25 Future Years T						
\$ 109,800	\$ 29,85	\$ 24,7	21 \$1,553,964	\$ -	\$ -	\$ -	\$ -	\$ 1,353,665	\$3,072,000			

148

CIP NUMBER: P-P-26 SUPERVISORIAL DISTRICT(S): 1

MASTER PROJECT NUMBER: 194963 DISTRICT/CSA: N/A

OTHER PROJECT NUMBERS: R00059 STRATEGIC PLAN: 4.A, 4.B, 6.C

### SOQUEL LIONS PARK PARK IMPROVEMENTS





PROJECT TYPE: Park

**FUNDING STATUS:** Partially Funded **PROJECT STATUS:** Preliminary, Design

LOCATION: Mid County
PLANNING AREA: Soquel

**ESTIMATED COMPLETION DATE:** TBD

#### **DESCRIPTION & BACKGROUND:**

Due to the Soquel Creek bank washout in the 2017 Storm Disaster, the playground had to be removed. Once the creek bank is stabilized, the future design of the park will be explored to complement the Heart of Soquel Phase 3 trail extension.

#### **IMPACT TO OPERATIONS:**

Park redesign is anticipated to preserve park infrastructure assets, and increase use.

ESTIMATED PRO	JECT COSTS						
Initial Estimate	TBD						
Preliminary	\$ -						
Design	\$ -						
Acquisition	\$ -						
Construction	\$ -						
Other	\$ -						
Total Estimated Cost	\$ -						

FUNDING SOUR		
Soquel Park Dedication Fund	\$	17,675
	\$	
	\$	-
	\$	-
	\$	-
	\$	-
Total Project Funding	\$	17,675
Funding Not Yet Identified	\$	-

I		5 YEAR EXPENDITURE PLAN																		
ĺ	Prior Years 2018/19 Act		/19 Act	2019	/20 EAs	2020/21 2021/22			2021/22	2022/23 2023		2023/24 2024/25			<b>Future Years</b>			Total		
	\$	-	\$	-	\$	-	\$	17,675	\$	-	\$	-	\$	-	\$	-	\$	-	\$	17,675

CIP NUMBER: P-P-27 SUPERVISORIAL DISTRICT(S): 4

MASTER PROJECT NUMBER: TBD DISTRICT/CSA: N/A

OTHER PROJECT NUMBERS: TBD STRATEGIC PLAN: 1.A, 2.B, 4.A

### SOUTH COUNTY PARKS





PROJECT TYPE: Park
FUNDING STATUS: Partially Funded
PROJECT STATUS: Preliminary

LOCATION: South County
PLANNING AREA: TBD

**ESTIMATED COMPLETION DATE: TBD** 

#### **DESCRIPTION & BACKGROUND:**

Measure G provided funding to explore options and pursue grant funding to provide more park facilities in South County, especially focusing on youth-oriented outdoor education and recreation.

#### **IMPACT TO OPERATIONS:**

New or expanded park facilities are anticipated to increase use. The impact to maintenance costs is unknown at this time.

ESTIMATED PROJECT COSTS									
Initial Estimate	TBD								
Preliminary	\$	-							
Design	\$	-							
Acquisition	\$	-							
Construction	\$	-							
Other	\$	-							
Total Estimated Cost	\$	-							

FUNDING SOUR	CES	
Measure G Funds	\$	250,000
	\$	-
	\$	-
	\$	-
	\$	-
	\$	-
Total Project Funding	\$	250,000
Funding Not Yet Identified	\$	-

	5 YEAR EXPENDITURE PLAN																		
Prior Years 2018/19 Act		2019	/20 EAs	2020/21 2021/22			2022/23 2023/24			20	024/25	Fut	ure Years		Total				
\$	-	\$	-	\$	-	\$	250,000	\$	-	\$	-	\$	-	\$	-	\$	-	\$	250,000

CIP NUMBER: P-P-28 SUPERVISORIAL DISTRICT(S): 1

MASTER PROJECT NUMBER: 194963, 194933, 191152, 191133 DISTRICT/CSA: N/A

**OTHER PROJECT NUMBERS:** R00152, R00166 **STRATEGIC PLAN:** 1.A, 2.B, 3.B, 4.A, 6.C

### THE FARM PARK PHASE 2 IMPROVEMENTS





PROJECT TYPE: Park

**FUNDING STATUS:** Partially Funded **PROJECT STATUS:** Design, Construction

LOCATION: Mid County
PLANNING AREA: Soquel

**ESTIMATED COMPLETION DATE: TBD** 

#### **DESCRIPTION & BACKGROUND:**

During FY 2020/21, the Parks Department will continue grant writing, design, and construction in stages for Phase 2 development at the Farm Park, including installation of a pedestrian bridge and associated pathways, play and picnic areas, and a bocce ball court. In partnership with the Mountain Bikers of Santa Cruz, Parks is moving forward with grant writing, fundraising, and construction of an interim and temporary bike pump track.

#### **IMPACT TO OPERATIONS:**

Additional maintenance costs associated with the additional park features are to be determined.

ESTIMATED PRO	DJECT	COSTS
Initial Estimate	\$	1,919,700
Preliminary	\$	1
Design	\$	622,210
Acquisition	\$	1
Construction	\$	3,153,662
Other	\$	-
<b>Total Estimated Cost</b>	\$	3,775,872

FUNDING SOURCES										
Measure G Funds	\$	235,000								
Soquel Park Dedication Fund	\$	186,618								
Fund 40- District 1	\$	97,312								
Parks Special Revenue Fund	\$	207,974								
	\$	-								
	\$	-								
Total Project Funding	\$	726,904								
Funding Not Yet Identified	\$	3,048,968								

	5 YEAR EXPENDITURE PLAN																	
Prior Years 2018/19 Ad		8/19 Act	2019/20	EAs	2020/21 2021/22			2022/23 2023/24			2023/24	2024	1/25	Future Years	Years Total			
Ş	232,534	\$	36,615	\$ 89	9,839	\$ 367,916	\$	-	\$	-	\$	-	\$	-	\$ 3,048,968	\$ 3,775,872		

CIP NUMBER: P-P-29 SUPERVISORIAL DISTRICT(S): 3

MASTER PROJECT NUMBER: 191150 DISTRICT/CSA: N/A

OTHER PROJECT NUMBERS: R00010 STRATEGIC PLAN: 2.B, 5.B, 6.A, 6.C

### VETERAN'S MEMORIAL BUILDING DEFERRED MAINTENANCE





**PROJECT TYPE:** Park

**FUNDING STATUS:** Partially Funded **PROJECT STATUS:** Preliminary

**LOCATION:** City of Santa Cruz

PLANNING AREA: City of Santa Cruz
ESTIMATED COMPLETION DATE: TBD

#### **DESCRIPTION & BACKGROUND:**

This necessary deferred maintenance and improvement project includes: Auditorium ceiling repair, elevator modernization, wood floor refinishing, seating, stage improvements, flood repairs/mitigation & basement room dividers.

#### **IMPACT TO OPERATIONS:**

Park refurbishment and upgrades are anticipated to preserve park infrastructure assets, reduce maintenance costs and increase use.

ESTIMATED PROJECT COSTS											
Initial Estimate	\$	307,000									
Preliminary	\$	-									
Design	\$	=									
Acquisition	\$	-									
Construction	\$	462,000									
Other	\$	-									
Total Estimated Cost	\$	462,000									

FUNDING SOURCES										
Fund Balance	\$	95,843								
	\$	-								
	\$	-								
	\$	-								
	\$	-								
	\$	-								
Total Project Funding	\$	95,843								
Funding Not Yet Identified	\$	366,157								

	5 YEAR EXPENDITURE PLAN																		
Prior Years		2018	2018/19 Act 2019/20 EAs		/20 EAs	2	020/21		2021/22		2022/23	:	2023/24	2024/25 Future Years			ure Years	Total	
\$	-	\$	-	\$	-	\$	95,843	\$	-	\$	-	\$	-	\$	-	\$	366,157	\$	462,000

CIP NUMBER: P-P-30 SUPERVISORIAL DISTRICT(S): 2

MASTER PROJECT NUMBER: 194963 DISTRICT/CSA: N/A

OTHER PROJECT NUMBERS: R00061, RP0061 STRATEGIC PLAN: 4.A, 6.C

### WILLOWBROOK PARK PARK IMPROVEMENTS





PROJECT TYPE: Park
FUNDING STATUS: Partially Funded
PROJECT STATUS: Preliminary

LOCATION: Mid County
PLANNING AREA: Soquel

**ESTIMATED COMPLETION DATE: TBD** 

#### **DESCRIPTION & BACKGROUND:**

The project consists of resurfacing tennis/basketball courts, replacing the restroom roof, and other park improvements.

#### **IMPACT TO OPERATIONS:**

Park refurbishment and upgrades are anticipated to preserve park infrastructure assets, reduce maintenance costs and increase use.

ESTIMATED PRO	DJECT CO	STS
Initial Estimate	\$	50,000
Preliminary	\$	-
Design	\$	-
Acquisition	\$	-
Construction	\$	50,000
Other	\$	-
Total Estimated Cost	\$	50,000

FUNDING SOURCES										
Soquel Park Dedication Fund	\$	24,548								
	\$	=								
	\$	-								
	\$	-								
	\$	-								
	\$	-								
Total Project Funding	\$	24,548								
Funding Not Yet Identified	\$	25,452								

	5 YEAR EXPENDITURE PLAN																		
Prior Years 2018/19 Act			2019/20 EAs 2020/21				2021/22 2022/23			2	023/24	20	24/25	Future Years		Total			
\$	-	\$	-	\$	-	\$	24,548	\$	-	\$	-	\$	-	\$	-	\$	25,452	\$	50,000

	APTOS PARK DEDICATION FUND - 21125												
	AVAILABLE	2019/20	2019/20	2019/20	FISCAL YEAR	REQUESTED 2020/21	2021/22	2022/23	2023/24	2024/25			
	FUND	CIP	ESTIMATED	ESTIMATED	FUND BALANCE	\$239,062	\$0	\$0	\$0	\$0			
	BALANCE	ESTIMATED	ACTUAL		REVENUES	\$15,000	\$0	\$0	\$0	\$0			
	06/30/19	REVENUE	REVENUE	EXPEND	EXPENDITURES	\$254,062	\$0	\$0	\$0	\$0			
	\$462,599	\$15,000	\$15,000	\$238,537	CARRY OVER	\$0	\$0	\$0	\$0	\$0			
CIP#		DESCRIPTION	<u>1</u>										
N/A						\$45,308	<u>Pl</u>	ROJECTED EX	PENDITURES				
P-P-12						\$103,680							
P-P-6	CARMICHAEL	TRAIL IMPRO	/EMENTS	\$0		\$6,570							
P-P-22	SEACLIFF VILI		HASE 2	\$238,537		\$25,407							
P-P-23	VIA PALO ALT	O STAIRWAY		\$0		\$44,474							
P-P-24	SHORE TRAIL	IMPROVEMEN	ITS	\$0		\$28,623							
				\$238,537		\$254,062							

	APTOS HILLS PARK DEDICATION FUND - 21160												
						REQUESTED							
	AVAILABLE	2019/20	2019/20	2019/20	FISCAL YEAR	2020/21	2021/22	2022/23	2023/24	2024/25			
	FUND	CIP	ESTIMATED	ESTIMATED	FUND BALANCE	\$92,722	\$0	\$0	\$0	\$0			
	BALANCE	ESTIMATED	ACTUAL		REVENUES	\$6,000	\$0	\$0	\$0	\$0			
	06/30/19	REVENUE	REVENUE	EXPEND	EXPENDITURES	\$98,722	\$0	\$0	\$0	\$0			
	\$113,557	\$6,000	\$6,000	\$26,835	CARRY OVER	\$0	\$0	\$0	\$0	\$0			
CIP#		DESCRIPTION	<u>1</u>										
N/A	AVAILABLE LA	AND OTHER		\$0		\$6,000	<u>PI</u>	ROJECTED EX	PENDITURES				
P-P-10	FREEDOM LAI	KE - WATER H	YACINTH	\$0		\$44,819							
	REMOVAL												
P-P-21	SCOTT PARK	<b>IMPROVEMEN</b>	TS	\$26,835		\$47,903							
				\$26,835		\$98,722							

	BONNY DOON PARK DEDICATION FUND - 21185													
	AVAILABLE	2019/20	2019/20	2019/20	FISCAL YEAR	REQUESTED 2020/21	2021/22	2022/23	2023/24	2024/25				
	FUND	CIP	<b>ESTIMATED</b>	<b>ESTIMATED</b>	FUND BALANCE	\$72,477	\$0	\$0	\$0	\$0				
	BALANCE	ESTIMATED	ACTUAL		REVENUES	\$0	\$0	\$0	\$0	\$0				
	06/30/19	REVENUE	REVENUE	EXPEND	EXPENDITURES	\$72,477	\$0	\$0	\$0	\$0				
	\$70,165	\$0	\$2,312	\$0	CARRY OVER	\$0	\$0	\$0	\$0	\$0				
CIP#		DESCRIPTION	<u>1</u>											
N/A	AVAILABLE LA	ND OTHER		\$0		\$72,477	<u>PI</u>	ROJECTED EX	PENDITURES					
				\$0		\$72,477								

	CARBONERA PARK DEDICATION FUND - 21145												
	AVAILABLE	2019/20	2019/20	2019/20	FISCAL YEAR	REQUESTED 2020/21	2021/22	2022/23	2023/24	2024/25			
	FUND	CIP	ESTIMATED		FUND BALANCE	\$156,386	\$0	\$0	\$0	\$0			
	BALANCE	ESTIMATED	ACTUAL		REVENUES	\$8,000	\$0	\$0	\$0	\$0			
	06/30/19	REVENUE	REVENUE	EXPEND	EXPENDITURES	\$164,386	\$0	\$0	\$0	\$0			
	\$154,786	\$10,000	\$1,600	\$0	CARRY OVER	\$0	\$0	\$0	\$0	\$0			
CIP#		DESCRIPTION	<u> </u>										
N/A	AVAILABLE LA	AND OTHER		\$0		\$31,294	<u>P</u>	ROJECTED EX	PENDITURES				
P-P-17	OCEAN STREE	ET EXTENSION	N TRAIL	\$0		\$133,092							
				\$0		\$164,386							

				EUREKA	PARK DEDICATION	ON FUND - 2117	5			
						REQUESTED				
	AVAILABLE	2019/20	2019/20	2019/20	FISCAL YEAR	2020/21	2021/22	2022/23	2023/24	2024/25
	FUND	CIP	ESTIMATED	-	FUND BALANCE	\$131,292	\$0	\$0	\$0	\$0
	BALANCE	ESTIMATED	ACTUAL		REVENUES	\$3,000	\$0	\$0	\$0	\$0
	06/30/19	REVENUE	REVENUE	EXPEND	EXPENDITURES	\$134,292	\$0	\$0	\$0	\$0
	\$126,668	\$3,000	\$4,624	\$0	CARRY OVER	\$0	\$0	\$0	\$0	\$0
CIP#		DESCRIPTION	<u> </u>							
N/A	AVAILABLE LA	ND OTHER		\$0		\$3,000	<u>P</u>	ROJECTED EX	PENDITURES	
P-P-2	ALDRIDGE LA	NE PARK IMPF	ROVEMENTS	\$0		\$37,859				
P-P-4	BERT SCOTT	ESTATE - ACC	ESS	\$0		\$93,433				
	IMPROVEMEN	ITS, ROOF RE	PLACEMENT							
				\$0		\$134,292				

				LA SELV	A PARK DEDICAT	ION FUND - 2112	20			
	AVAILABLE	2019/20	2019/20	2019/20	FISCAL YEAR	REQUESTED 2020/21	2021/22	2022/23	2023/24	2024/25
	FUND	CIP	ESTIMATED		FUND BALANCE	\$36,107	\$0	\$0	\$0	\$0
	BALANCE	ESTIMATED	ACTUAL	EVDEND	REVENUES	\$0	\$0	\$0	\$0	\$0
	06/30/19	REVENUE	REVENUE	EXPEND	EXPENDITURES	\$36,107	\$0	\$0	\$0	\$0
	\$36,107	\$0	\$0	\$0	CARRY OVER	\$0	\$0	\$0	\$0	\$0
CIP#		DESCRIPTION	<u> </u>							
N/A	AVAILABLE LA	ND OTHER		\$0		\$36,107	<u>P</u>	ROJECTED EX	PENDITURES	
				\$0		\$36,107				

				LIVE OAK	PARK DEDICATI	ION FUND - 2113	30			
	AVAILABLE	2019/20	2019/20	2019/20	FISCAL YEAR	REQUESTED 2020/21	2021/22	2022/23	2023/24	2024/25
	FUND BALANCE	CIP	ESTIMATED ACTUAL	ESTIMATED	FUND BALANCE	\$88,370	\$0	\$0	\$0	\$0
	06/30/19	REVENUE	REVENUE	EVEEND	REVENUES EXPENDITURES	\$30,000 \$118,370	\$0 \$0	\$0 \$0	\$0 \$0	\$0 \$0
	\$163,682	\$30,000	\$45,161	\$120,473	CARRY OVER	\$0	\$0	\$0	\$0	\$0
CIP#		DESCRIPTION	<u> </u>							
N/A	AVAILABLE LAND OTHER			\$0		\$30,000	<u>P</u>	ROJECTED EX	PENDITURES	
P-P-5				\$5,996		\$12,882				
P-P-7	CHANTICLEEF IMPROVEMEN		1	\$97,186		\$3,942				
P-P-16	MORAN LAKE	PARK IMPROV	/EMENTS	\$0		\$13,000				
P-P-20	ROCKVIEW CO		SS	\$0		\$1,695				
P-P-25	SIMPKINS CAP	PSTONE TURB	INES	\$17,291		\$56,851				
				\$120,473		\$118,370				

				NORTH CO	AST PARK DEDICA	ATION FUND - 2°	1180			
	AVAILABLE	2019/20	2019/20	2019/20	FISCAL YEAR	REQUESTED 2020/21	2021/22	2022/23	2023/24	2024/25
	FUND	CIP	ESTIMATED		FUND BALANCE	\$5,809	\$0	\$0	\$0	\$0
	BALANCE	ESTIMATED	ACTUAL		REVENUES	\$0	\$0	\$0	\$0	\$0
	06/30/19	REVENUE	REVENUE	EXPEND	EXPENDITURES	\$5,809	\$0	\$0	\$0	\$0
	\$5,809	\$0	\$0	\$0	CARRY OVER	\$0	\$0	\$0	\$0	\$0
CIP#		DESCRIPTION	N .							
N/A	AVAILABLE LA	ND OTHER	_	\$0		\$5,809	<u>P</u>	ROJECTED EX	PENDITURES	
				\$0		\$5,809				

				PAJARO	PARK DEDICATION	ON FUND - 2113	5			
						REQUESTED				
	AVAILABLE	2019/20	2019/20	2019/20	FISCAL YEAR	2020/21	2021/22	2022/23	2023/24	2024/25
	FUND	CIP	ESTIMATED	ESTIMATED	FUND BALANCE	\$58,239	\$0	\$0	\$0	\$0
	BALANCE	ESTIMATED	ACTUAL		REVENUES	\$4,000	\$0	\$0	\$0	\$0
	06/30/19	REVENUE	REVENUE	EXPEND	EXPENDITURES	\$62,239	\$0	\$0	\$0	\$0
	\$71,687	\$4,000	\$4,000	\$17,448	CARRY OVER	\$0	\$0	\$0	\$0	\$0
CIP#		DESCRIPTION	<u> </u>							
N/A	AVAILABLE LA	ND OTHER		\$0		\$4,000	<u>Pi</u>	ROJECTED EX	PENDITURES	
P-P-15	MESA VILLAG	E PARK IMPRO	OVEMENTS			\$24,624				
P-P-18	PINTO LAKE P	PARK - BUILDIN	IG	\$17,448		\$33,615				
	IMPROVEMEN	ITS								
				\$17,448		\$62,239				

				SALSIPUED	ES PARK DEDICA	ATION FUND - 21	1190			
	AVAILABLE	2019/20	2019/20	2019/20	FISCAL YEAR	REQUESTED 2020/21	2021/22	2022/23	2023/24	2024/25
	FUND	CIP	ESTIMATED	ESTIMATED	FUND BALANCE	\$82,449	\$0	\$0	\$0	\$0
	BALANCE	ESTIMATED	ACTUAL		REVENUES	\$0	\$0	\$0	\$0	\$0
	06/30/19	REVENUE	REVENUE	EXPEND	EXPENDITURES	\$82,449	\$0	\$0	\$0	\$0
	\$82,449	\$0	\$0	\$0	CARRY OVER	\$0	\$0	\$0	\$0	\$0
CIP#		DESCRIPTION	1							
N/A	AVAILABLE LA	ND OTHER	_	\$0		\$82,449	<u>P</u>	ROJECTED EX	PENDITURES	
				\$0		\$82,449		•		

				SAN ANDRE	EAS PARK DEDIC	ATION FUND - 2	1140			
	AVAILABLE	2019/20	2019/20	2019/20	FISCAL YEAR	REQUESTED 2020/21	2021/22	2022/23	2023/24	2024/25
	FUND	CIP	ESTIMATED		FUND BALANCE	\$12,488	\$0	\$0	\$0	\$0
	BALANCE	ESTIMATED	ACTUAL		REVENUES	\$0	\$0	\$0	\$0	\$0
	06/30/19	REVENUE	REVENUE	EXPEND	EXPENDITURES	\$12,488	\$0	\$0	\$0	\$0
	\$10,088	\$0	\$2,400	\$0	CARRY OVER	\$0	\$0	\$0	\$0	\$0
CIP#		DESCRIPTION	<u>1</u>							
N/A	AVAILABLE LA	ND OTHER		\$0		\$12,488	<u>P</u>	ROJECTED EX	PENDITURES	
				\$0		\$12,488				

				SAN LOREN	IZO PARK DEDIC	ATION FUND - 2°	1155			
						REQUESTED				
	AVAILABLE	2019/20	2019/20	2019/20	FISCAL YEAR	2020/21	2021/22	2022/23	2023/24	2024/25
	FUND	CIP	ESTIMATED	ESTIMATED	FUND BALANCE	\$1,836	\$0	\$0	\$0	\$0
	BALANCE	ESTIMATED	ACTUAL		REVENUES	\$5,000	\$0	\$0	\$0	\$0
	06/30/19	REVENUE	REVENUE	EXPEND	EXPENDITURES	\$6,836	\$0	\$0	\$0	\$0
	\$15,565	\$5,000	\$6,836	\$20,565	CARRY OVER	\$0	\$0	\$0	\$0	\$0
CIP#		DESCRIPTION	N							
N/A	AVAILABLE LA	ND OTHER	_	\$0		\$0	<u>P</u>	ROJECTED EX	PENDITURES	
N/A	OPERATING T	RANSFERS O	UT	\$20,565		\$6,836				
				\$20,565		\$6,836				

				SKYLINE	PARK DEDICATI	ON FUND - 2116	5			
	AVAILABLE	2019/20	2019/20	2019/20	FISCAL YEAR	REQUESTED 2020/21	2021/22	2022/23	2023/24	2024/25
	FUND	CIP	ESTIMATED	ESTIMATED	FUND BALANCE	\$105,093	\$0	\$0	\$0	\$0
	BALANCE	ESTIMATED	ACTUAL		REVENUES	\$2,000	\$0	\$0	\$0	\$0
	06/30/19	REVENUE	REVENUE	EXPEND	EXPENDITURES	\$107,093	\$0	\$0	\$0	\$0
	\$103,093	\$2,000	\$2,000	\$0	CARRY OVER	\$0	\$0	\$0	\$0	\$0
CIP#		DESCRIPTION	<u> </u>							
N/A	AVAILABLE LA	ND OTHER		\$0		\$107,093	<u>P</u>	ROJECTED EX	PENDITURES	
				\$0		\$107,093				

				SOQUEL	. PARK DEDICATION	ON FUND - 2115	0			
						REQUESTED				
	AVAILABLE	2019/20	2019/20	2019/20	FISCAL YEAR	2020/21	2021/22	2022/23	2023/24	2024/25
	FUND	CIP	ESTIMATED	ESTIMATED	FUND BALANCE	\$238,524	\$0	\$0	\$0	\$0
	BALANCE	ESTIMATED	ACTUAL		REVENUES	\$10,000	\$0	\$0	\$0	\$0
	06/30/19	REVENUE	REVENUE	EXPEND	EXPENDITURES	\$248,524	\$0	\$0	\$0	\$0
	\$319,140	\$10,000	\$5,600	\$86,216	CARRY OVER	\$0	\$0	\$0	\$0	\$0
CIP#		DESCRIPTION	<u> </u>							
N/A	# <u>DESCRIPTION</u> AVAILABLE LAND OTHER					\$10,000	<u>P</u>	ROJECTED EX	PENDITURES	
P-P-11	HEART OF SO	QUEL PHASE	2 & 3	\$75,868		\$63,385				
	<b>IMPROVEMEN</b>	ITS								
P-P-26	SOQUEL LION	IS PARK IMPRO	OVEMENTS	\$0		\$17,675				
P-P-28	THE FARM PA	RK PHASE 2		\$10,348		\$132,916				
	IMPROVEMEN									
P-P-30	WILLOWBROO	OK PARK IMPR	OVEMENTS	\$0		\$24,548				
				\$86,216		\$248,524				

				SUMMIT	PARK DEDICATION	ON FUND - 2117	0			
	AVAILABLE	2019/20	2019/20	2019/20	FISCAL YEAR	REQUESTED 2020/21	2021/22	2022/23	2023/24	2024/25
	FUND	CIP	ESTIMATED	ESTIMATED	FUND BALANCE	\$130,493	\$0	\$0	\$0	\$0
	BALANCE	ESTIMATED	ACTUAL		REVENUES	\$5,300	\$0	\$0	\$0	\$0
	06/30/19	REVENUE	REVENUE	EXPEND	EXPENDITURES	\$135,793	\$0	\$0	\$0	\$0
	\$125,193	\$5,300	\$5,300	\$0	CARRY OVER	\$0	\$0	\$0	\$0	\$0
CIP#		DESCRIPTION	<u> </u>							
N/A	AVAILABLE LA	AND OTHER		\$0		\$135,793	<u>P</u>	ROJECTED EX	PENDITURES	
				\$0		\$135,793				

				PARKS CE	RTIFICATE RESE	RVE FUND - 212	215			
	AVAILABLE	2019/20	2019/20	2019/20	FISCAL YEAR	REQUESTED 2020/21	2021/22	2022/23	2023/24	2024/25
	FUND	CIP	ESTIMATED		FUND BALANCE	\$12,219	\$0	\$0	\$0	\$0
	BALANCE	ESTIMATED	ACTUAL		REVENUES	\$270	\$0	\$0	\$0	\$0
	06/30/19	REVENUE	REVENUE	EXPEND	EXPENDITURES	\$12,489	\$0	\$0	\$0	\$0
	\$11,949	\$240	\$270	\$0	CARRY OVER	\$0	\$0	\$0	\$0	\$0
CIP#		DESCRIPTION	<u>1</u>							
N/A	AVAILABLE LA	ND OTHER		\$0		\$12,489	<u>P</u>	ROJECTED EX	PENDITURES	
				\$0		\$12,489				

				STAT	E PARK BONDS A	ADMIN - 21310				
	AVAILABLE	2019/20	2019/20	2019/20	FISCAL YEAR	REQUESTED 2020/21	2021/22	2022/23	2023/24	2024/25
	FUND BALANCE	CIP ESTIMATED	ESTIMATED ACTUAL		FUND BALANCE REVENUES	\$0	\$0	\$0	\$0	\$0 \$0
	06/30/19	REVENUE	REVENUE	EVEEND	EXPENDITURES	\$1,245,083 \$1,245,083	\$0 \$0	\$0 \$0	\$0 \$0	\$0 \$0
	\$0	\$984,775	\$1,153,209	\$1,153,209	CARRY OVER	\$0	\$0	\$0	\$0	\$0
CIP#		DESCRIPTION	<u>v</u>							
P-P-11	HEART OF SO	QUEL ACQUIS	SITION	\$24,554		\$0	PROJECTED EXPENDITURES			
P-P-11	HEART OF SO	QUEL PHASE	2 & 3	\$254,616		\$1,245,083				
P-P-9	<b>FELTON DISC</b>	OVERY PARK		\$395,000		\$0				
P-P-7	CHANTICLEEF	R PARK		\$479,039		\$0				
				\$1,153,209		\$1,245,083				

				FUND 28	RSA CAPITAL PR	ROJECTS - 2810	0			
		_		_		REQUESTED				
	AVAILABLE	2019/20	2019/20	2019/20	FISCAL YEAR	2020/21	2021/22	2022/23	2023/24	2024/25
	FUND	CIP	ESTIMATED	ESTIMATED	FUND BALANCE	\$9,996	\$246	\$0	\$0	\$0
	BALANCE	ESTIMATED	ACTUAL		REVENUES	\$0	\$0	\$0	\$0	\$0
	06/30/19	REVENUE	REVENUE	EXPEND	EXPENDITURES	\$9,750	\$246	\$0	\$0	\$0
	\$10,287	\$135	\$200	\$491	CARRY OVER	\$246	\$0	\$0	\$0	\$0
CIP#		DESCRIPTION	<u> </u>							
P-P-28	THE FARM PA	RK	<del>_</del>	\$0		\$0	<u>P</u>	PROJECTED EXPENDITURES		
	EAST CLIFF S	TABILIZATION	MONITORING	\$0		\$0				
	RSA/COUNTY AGREEMENT			\$491		\$9,750				
N/A	OPERATING T	RANSFER OU	Т	\$0		\$0	\$246			
			1			\$0				
				\$491		\$9,750				

	FUND 42 FORMER RDA BOND FUNDS - 42100									
	AVAILABLE	2019/20	2019/20	2019/20	FISCAL YEAR	REQUESTED 2020/21	2021/22	2022/23	2023/24	2024/25
	FUND	CIP	ESTIMATED		FUND BALANCE	\$42,972	\$0	\$0	\$0	\$0
	BALANCE	ESTIMATED	ACTUAL		REVENUES	\$775	\$0	\$0	\$0	\$0
	06/30/19	REVENUE	REVENUE	EXPEND	EXPENDITURES	\$43,747	\$0	\$0	\$0	\$0
	\$39,772	\$57	\$3,200	\$0	CARRY OVER	\$0	\$0	\$0	\$0	\$0
CIP#		DESCRIPTION	<u> </u>							
N/A	MISCELLANEC	OUS CAPITAL I	PROJECTS	\$0		\$43,747				
				-		\$0				
				\$0		\$43,747				

	FUND 42 FORMER RDA BOND FUNDS - 42145									
	AVAILABLE	2019/20	2019/20	2019/20	FISCAL YEAR	REQUESTED 2020/21	2021/22	2022/23	2023/24	2024/25
	FUND BALANCE	CIP ESTIMATED	ESTIMATED ACTUAL		FUND BALANCE	\$0	\$0	\$0	\$0	\$0
	06/30/19	REVENUE	REVENUE	EVEEND	REVENUES EXPENDITURES	\$0 \$0	\$0 \$0	\$0 \$0	\$0 \$0	\$0 \$0
	\$15,985	\$0	\$245	\$16,230	CARRY OVER	\$0	\$0	\$0	\$0	\$0
			\$16,230 <b>\$16,230</b>		\$0 \$0 <b>\$0</b>	<u>P</u>	ROJECTED EX	PENDITURES		

	FUND 42 FORMER RDA BOND FUNDS - 42217									
	AVAILABLE	2019/20	2019/20	2019/20	FISCAL YEAR	REQUESTED 2020/21	2021/22	2022/23	2023/24	2024/25
	FUND	CIP	ESTIMATED		FUND BALANCE	\$34,608	\$0	\$0	\$0	\$0
	BALANCE	ESTIMATED			REVENUES	\$53,497	\$0	\$0	\$0	\$0
	06/30/19	REVENUE	REVENUE	EXPEND	EXPENDITURES	\$88,105	\$0	\$0	\$0	\$0
	\$102,529	\$0	\$246	\$68,167	CARRY OVER	\$0	\$0	\$0	\$0	\$0
<u>CIP #</u> P-P-11	HEART OF SO	DESCRIPTION QUEL	<u>N</u>	\$68,167		\$88,105				
				\$68,167		\$88,105				

	FUND 49 APTOS PARKS SPECIAL FUND - 49125										
						REQUESTED					
	AVAILABLE	2019/20	2019/20	2019/20	FISCAL YEAR	2020/21	2021/22	2022/23	2023/24	2024/25	
	FUND	CIP	ESTIMATED	ESTIMATED	FUND BALANCE	\$340	\$0	\$0	\$0	\$0	
	BALANCE	ESTIMATED	ACTUAL		REVENUES	\$5	\$0	\$0	\$0	\$0	
	06/30/19	REVENUE	REVENUE	EXPEND	EXPENDITURES	\$345	\$0	\$0	\$0	\$0	
	\$9,294	\$93	\$156	\$9,110	CARRY OVER	\$0	\$0	\$0	\$0	\$0	
CIP#		DESCRIPTION	N .								
N/A	AVAILABLE LA	ND OTHER	_	\$0		\$0	<u>Pl</u>	ROJECTED EX	PENDITURES		
P-P-22	P-P-22 SEACLIFF VILLAGE PARK (194920) \$9,110					\$345					
				\$9,110		\$345					

	FUND 49 LIVE OAK PARKS SPECIAL FUND - 49130										
	AVAILABLE	2019/20	2019/20	2019/20	FISCAL YEAR	REQUESTED 2020/21	2021/22	2022/23	2023/24	2024/25	
	FUND	CIP	ESTIMATED		FUND BALANCE	\$10,402	\$0	\$0	\$0	\$0	
	BALANCE	ESTIMATED	ACTUAL		REVENUES	\$143	\$0	\$0	\$0	\$0	
	06/30/19	REVENUE	REVENUE	EXPEND	EXPENDITURES	\$10,545	\$0	\$0	\$0	\$0	
	\$593,869	\$3,930	\$7,644	\$591,111	CARRY OVER	\$0	\$0	\$0	\$0	\$0	
CIP#		DESCRIPTION	<u>1</u>								
N/A	AVAILABLE LA	AND OTHER		\$0		\$10,545	<u>P</u>	ROJECTED EX	PENDITURES		
P-P-7	CHANTICLEEF	R PARK (19492	6)	\$591,111		\$0					
				\$591,111		\$10,545					

	FUND 49 SOQUEL PARKS SPECIAL FUND - 49150									
						REQUESTED				
	AVAILABLE	2019/20	2019/20	2019/20	FISCAL YEAR	2020/21	2021/22	2022/23	2023/24	2024/25
	FUND	CIP	ESTIMATED		FUND BALANCE	\$3,392	\$0	\$0	\$0	\$0
	BALANCE	ESTIMATED	ACTUAL		REVENUES	\$40	\$0	\$0	\$0	\$0
	06/30/19	REVENUE	REVENUE	EXPEND	EXPENDITURES	\$3,432	\$0	\$0	\$0	\$0
	\$81,428	\$664	\$1,455	\$79,491	CARRY OVER	\$0	\$0	\$0	\$0	\$0
CIP#		DESCRIPTION	<u> </u>							
N/A	AVAILABLE LA	ND OTHER		\$0		\$3,432	<u>P</u>	ROJECTED EX	PENDITURES	
P-P-28	THE FARM PA	RK (194933)		\$79,491		\$0				
				\$79,491		\$3,432				

# 2020/21 Capital Improvement Program County of Santa Cruz

**Unprogrammed Projects** 





### COUNTY OF SANTA CRUZ 2020/21 CAPITAL IMPROVEMENT PROGRAM PUBLIC WORKS UNPROGRAMMED PROJECTS

	APTOS - UNPROGRAMMED ROAD IMPROVEMENTS	ROADWAY TYPE	E	STIMATED COST
CIP#	<u>DESCRIPTION</u>			
R-U-49	CATHEDRAL DRIVE FROM TROUT GULCH ROAD TO BURNS AVENUE - Widen shoulders	COLLECTOR	\$	1,500,000
R-U-59	SUMNER AVENUE AT RIO DEL MAR BOULEVARD INTERSECTION - Improvements SPRECKELS DRIVE AND TREASURE ISLAND DRIVE	ARTERIAL	\$	505,163
R-U-60	FROM SOQUEL DRIVE TO APTOS BEACH DRIVE - Widen for bike lanes and pedestrian improvement	COLLECTOR	\$	449,034
R-U-61	RIO DEL MAR BOULEVARD FROM BEACH DRIVE TO CLIFF DRIVE - Overlay	ARTERIAL	\$	785,809
R-U-62	VALENCIA ROAD FROM TROUT GULCH ROAD TO COX ROAD - Overlay	COLLECTOR	\$	898,067
R-U-63	CLUBHOUSE DRIVE FROM RIO DEL MAR BOULEVARD TO SUMNER AVENUE - Overlay	COLLECTOR	\$	449,034
R-U-64	TROUT GULCH ROAD FROM VALENCIA ROAD TO LARSEN ROAD - Overlay	ARTERIAL	\$	673,550
R-U-65	CLIFF DRIVE FROM MARTIN DRIVE TO THE END - Overlay	SELECT LOCAL	\$	280,646
R-U-66	MOOSEHEAD DRIVE FROM WINFIELD ROAD TO THE ESPLANADE - Overlay	COLLECTOR	\$	280,646
R-U-67	SUMNER AVENUE FROM CLUBHOUSE DRIVE TO SEASCAPE BOULEVARD - Overlay	ARTERIAL	\$	336,775
R-U-68	CLIFF DRIVE FROM RIO DEL MAR BOULEVARD TO MARTIN DRIVE - Overlay	SELECT LOCAL	\$	168,388
R-U-69	POLO AVENUE FROM SOQUEL DRIVE TO NORTH DRIVE - Improvements	SELECT LOCAL	\$	1,400,000
		2018 Estimated Cost	\$	7,727,113
		2023 Escalated Cost	\$	8,499,824
		2028 Escalated Cost	\$	9,349,807

	APTOS HILLS - UNPROGRAMMED ROAD IMPROVEMENTS	ROADWAY TYPE	E	STIMATED COST
CIP#	<u>DESCRIPTION</u>			
R-U-70	LARKIN VALLEY ROAD - Overlay, widen shoulders	COLLECTOR	\$	1,683,876
R-U-71	VALENCIA ROAD FROM COX ROAD TO FREEDOM BOULEVARD - Overlay	COLLECTOR	\$	673,550
R-U-72	CALABASAS ROAD FROM WHITE ROAD TO MILE POST 3.0 - Overlay	COLLECTOR	\$	841,938
R-U-73	VALENCIA SCHOOL ROAD FROM TROUT GULCH ROAD TO VALENCIA ROAD - Overlay	SELECT LOCAL	\$	561,292
R-U-74	LARKIN VALLEY ROAD FROM HIGHWAY 1 TO BUENA VISTA DRIVE - Overlay	COLLECTOR	\$	673,550
R-U-75	LARKIN VALLEY ROAD FROM BUENA VISTA DRIVE TO MANFRE ROAD - Overlay	COLLECTOR	\$	561,292
		2018 Estimated Cost	\$	4,995,499
		2023 Escalated Cost	\$	5,495,049
		2028 Escalated Cost	\$	6,044,553

	BONNY DOON - UNPROGRAMMED ROAD IMPROVEMENTS	ROADWAY TYPE	E	STIMATED COST
CIP#	<u>DESCRIPTION</u>			
R-U-76	EMPIRE GRADE ROAD, 0.79 miles north of Heller Drive to Pine Flat Road - Overlay	ARTERIAL	\$	4,490,337
R-U-77	EMPIRE GRADE ROAD, FROM PM 1.7 to ALBA ROAD - Overlay	ARTERIAL	\$	673,550
R-U-78	EMPIRE GRADE ROAD FROM ALBA ROAD TO PM 5.7 - Overlay	ARTERIAL	\$	561,292
R-U-79	EMPIRE GRADE ROAD FROM PM 15.4 TO URBAN LIMITS - Overlay	ARTERIAL	\$	673,550
R-U-80	SMITH GRADE FROM PM 1.17 to BONNY DOON ROAD - Overlay	COLLECTOR	\$	1,010,326
		2018 Estimated Cost	\$	7,409,055
		2023 Escalated Cost	_	8.149.961
		2028 Escalated Cost	*	8,964,957

### COUNTY OF SANTA CRUZ 2020/21 CAPITAL IMPROVEMENT PROGRAM PUBLIC WORKS UNPROGRAMMED PROJECTS

	CARBONERA - UNPROGRAMMED ROAD IMPROVEMENTS	ROADWAY TYPE	E	STIMATED COST
CIP#	<u>DESCRIPTION</u>			
R-U-81	EL RANCHO DRIVE, Entire Length - Overlay, Bike lanes	ARTERIAL	\$	1,683,876
R-U-82	BRANCIFORTE DRIVE FROM VINE HILL ROAD TO PM 1.50 - Overlay	ARTERIAL	\$	673,550
R-U-83	LOCKHART GULCH ROAD FROM SCOTTS VALLEY CITY LIMIT TO NELSON ROAD - Overlay	COLLECTOR	\$	392,904
R-U-84	LOCKHART GULCH FROM NELSON ROAD TO END - Overlay	COLLECTOR	\$	449,034
R-U-85	LOCKEWOOD LANE FROM GRAHAM HILL ROAD TO SCOTTS VALLEY CITY LIMIT - Overlay	COLLECTOR	\$	112,259
		2018 Estimated Cost	\$	3,311,623
		2023 Escalated Cost	\$	3,642,786
		2028 Escalated Cost	\$	4,007,064

E	UREKA CANYON - UNPROGRAMMED ROAD IMPROVEMENTS	ROADWAY TYPE	ES	STIMATED COST
CIP#	<u>DESCRIPTION</u>			
R-U-86	EUREKA CANYON ROAD FROM PM 0.40 TO RIDER ROAD - Overlay	ARTERIAL	\$	545,473
R-U-87	BUZZARD LAGOON ROAD, ENTIRE LENGTH - Overlay	SELECT LOCAL	\$	654,568
R-U-88	RIDER ROAD, ENTIRE LENGTH - Overlay	SELECT LOCAL	\$	545,473
R-U-89	CORRALITOS ROAD AT FREEDOM BOULEVARD - Northbound right turn lane	COLLECTOR	\$	218,189
		2018 Estimated Cost	\$	1,963,703
		2023 Escalated Cost	\$	2,160,073
		2028 Escalated Cost	\$	2,376,081

L	A SELVA BEACH - UNPROGRAMMED ROAD IMPROVEMENTS	ROADWAY TYPE	ES	STIMATED COST
<u>CIP #</u> R-U-90	DESCRIPTION  MAR MONTE AVENUE, HIGHWAY 1 TO SAN ANDREAS ROAD - Improve shoulders	COLLECTOR	\$	2,500,000
		2018 Estimated Cost	\$	2,500,000
		2023 Escalated Cost	\$	2,750,000
		2028 Escalated Cost	\$	3,025,000

	LIVE OAK - UNPROGRAMMED ROAD IMPROVEMENTS	ROADWAY TYPE	E	STIMATED COST
CIP#	<u>DESCRIPTION</u>			
R-U-91	30TH AVENUE/BROMMER STREET INTERSECTION - Signalization	ARTERIAL	\$	392,904
R-U-92	MISSION DRIVE, SOQUEL DRIVE TO END - Overlay	COLLECTOR	\$	392,904
R-U-93	7TH AVENUE AT BROMMER STREET - Intersection signalization	ARTERIAL	\$	336,775
R-U-94	WINKLE AVENUE FROM PARKER STREET TO SOQUEL DRIVE - Widen (also reconstruct existing asphalt concrete)	COLLECTOR	\$	1,500,000
R-U-95	COMMERCIAL WAY FROM EAST TO MISSION DRIVE - Improvements	SELECT LOCAL	\$	449,034
R-U-96	FLORAL DRIVE FROM 34th AVENUE TO 38th AVENUE - Improvements	SELECT LOCAL	\$	800,000
R-U-97	HARPER STREET FROM EL DORADO AVENUE TO END - Improvements	SELECT LOCAL	\$	1,500,000
R-U-98	MATTISON LANE FROM CHANTICLEER AVENUE TO MACIEL AVENUE - Improvements	SELECT LOCAL	\$	673,550
R-U-99	MATTISON LANE FROM SOQUEL DRIVE TO END - Improvements	SELECT LOCAL	\$	1,500,000
R-U-100	MISSION DRIVE, UPPER END - Improvements	SELECT LOCAL	\$	500,000
R-U-101	35TH AVENUE FROM PORTOLA DRIVE TO ROLAND DRIVE - Improvements	SELECT LOCAL	\$	750,000
R-U-102	32ND AVENUE FROM PORTOLA DRIVE TO ROLAND DRIVE - Improvements	SELECT LOCAL	\$	550,000
R-U-103	ROLAND DRIVE FROM 30TH AVENUE TO 35TH AVENUE - Improvements	SELECT LOCAL	\$	750,000
R-U-104	36TH AVENUE FROM PORTOLA DRIVE TO EAST CLIFF DRIVE - Improvements	SELECT LOCAL	\$	1,200,000
R-U-105	FRESNO STREET FROM 26th AVENUE TO END - Improvements	SELECT LOCAL	\$	1,000,000
R-U-106	LODE STREET FROM 26th AVENUE TO END - Improvements	SELECT LOCAL	\$	550,000
R-U-107	THURBER LANE FROM SOQUEL DRIVE TO TWIN HILLS DRIVE - Improvements	SELECT LOCAL	\$	898,067
R-U-108	,	ARTERIAL	\$	449,034
R-U-109	COMMERCIAL WAY AT SOQUEL DRIVE/THURBER LANE	ARTERIAL	\$	274,605
	Modify intersection and signal			

### COUNTY OF SANTA CRUZ 2020/21 CAPITAL IMPROVEMENT PROGRAM PUBLIC WORKS UNPROGRAMMED PROJECTS

LIVE OAK - UNPROGRAMMED ROAD IMPROVEMENTS CONT.	ROADWAY TYPE	E	STIMATED COST
R-U-110 CAPITOLA ROAD EXTENSION FROM CAPITOLA ROAD TO SOQUEL AVENUE - Pedestrian Improvements	SELECT LOCAL	\$	109,842
R-U-111 30TH AVENUE - Scriver Street to Portola Drive Sidewalk Infill	SELECT LOCAL	\$	500,000
R-U-112 38TH AVENUE - Portola Drive to Railroad Crossing Infill	SELECT LOCAL	\$	300,000
R-U-113 COMMERCIAL WAY - 17th Avenue to Soquel Drive	SELECT LOCAL	\$	350,000
R-U-114 HOWE STREET / WINKLE AVENUE - Crosswalks and Sidewalks	SELECT LOCAL	\$	300,000
	2018 Estimated Cost	\$	16,026,716
	2023 Escalated Cost	\$	17,629,387
	2028 Escalated Cost	\$	19,392,326

	NORTH COAST - UNPROGRAMMED ROAD IMPROVEMENTS	ROADWAY TYPE	ES	STIMATED COST
<u>CIP #</u> R-U-115	DESCRIPTION  EMPIRE GRADE ROAD FROM JAMISON CREEK ROAD TO END - Overlay	ARTERIAL	\$	43,851
		2018 Estimated Cost	\$	43,851
		2023 Escalated Cost	\$	48,236
		2028 Escalated Cost	\$	53,060

F	PAJARO VALLEY - UNPROGRAMMED ROAD IMPROVEMENTS	ROADWAY TYPE	E	STIMATED COST
CIP#	<u>DESCRIPTION</u>			
R-U-116	PAULSEN ROAD FROM GREEN VALLEY ROAD TO CREEK - Improvements	SELECT LOCAL	\$	1,683,876
R-U-117	AMESTI ROAD FROM PINTO STREET TO VARNI ROAD - Improve shoulders	COLLECTOR	\$	3,500,000
R-U-118	COLLEGE ROAD, ENTIRE LENGTH - Improvements per Freedom Traffic Study	ARTERIAL	\$	1,500,000
R-U-119	GREEN VALLEY ROAD FROM AMESTI ROAD TO PAULSEN ROAD - Improvements per approved Plan Line	ARTERIAL	\$	3,500,000
R-U-120	GREEN VALLEY ROAD FROM PAULSEN ROAD TO CASSERLY ROAD - Improvements per approved Plan Line	ARTERIAL	\$	4,000,000
R-U-121	BUENA VISTA DRIVE AT BRADFORD ROAD INTERSECTION - Improvements	ARTERIAL	\$	561,292
R-U-122	CASSERLY ROAD FROM GREEN VALLEY ROAD TO HIGHWAY 152 - Widen Shoulder	COLLECTOR	\$	4,000,000
		ARTERIAL	\$	303,098
	CUTTER DRIVE FROM COLLEGE ROAD TO END - Improvements	SELECT LOCAL	\$	1,908,394
	CASSERLY ROAD FROM WHEELOCK ROAD TO 1.1 MILES EAST - Overlay	COLLECTOR	\$	449,034
R-U-126	CASSERLY ROAD FROM HIGHWAY 152 TO 1.1 MILES WEST - Overlay	COLLECTOR	\$	898,067
R-U-127	CALABASAS ROAD FROM WHITE ROAD TO BRADFORD ROAD - Improve shoulders	SELECT LOCAL	\$	1,683,876
	GREEN VALLEY ROAD FROM HASTINGS LANE TO MELODY LANE - Overlay	ARTERIAL	\$	392,904
	CASSERLY ROAD FROM WHEELOCK ROAD TO GREEN VALLEY ROAD - Overlay	COLLECTOR	\$	1,122,584
R-U-130	COLLEGE ROAD FROM HIGHWAY 152 TO LAKEVIEW DRIVE - Improve shoulders	ARTERIAL	\$	449,034
R-U-131	FREEDOM BOULEVARD FROM BUENA VISTA DRIVE TO WATSONVILLE CITY LIMIT - Improve shoulders	ARTERIAL	\$	2,806,461
R-U-132	WHEELOCK ROAD - Rehabilitation	COLLECTOR	\$	841,938
R-U-133	GREEN VALLEY ROAD - Pedestrian Improvements	SELECT LOCAL	\$	2,700,000
		2018 Estimated Cost	\$	32,300,558
		2023 Escalated Cost	\$	35,530,614
		2028 Escalated Cost	\$	39,083,675

	SALSIPUEDES - UNPROGRAMMED ROAD IMPROVEMENTS	ROADWAY TYPE	E	STIMATED COST
CIP#	<u>DESCRIPTION</u>			
R-U-134	COWARD ROAD, ENTIRE LENGTH - Reconstruct	ARTERIAL	\$	898,067
R-U-135	CARLTON ROAD FROM HIGHWAY 129 TO LAKEVIEW ROAD - Widen shoulders	COLLECTOR	\$	3,000,000
		2018 Estimated Cost	\$	3,898,067
		2023 Escalated Cost	\$	4,287,874
		2028 Escalated Cost	\$	4,716,661

### COUNTY OF SANTA CRUZ 2020/21 CAPITAL IMPROVEMENT PROGRAM PUBLIC WORKS UNPROGRAMMED PROJECTS

	SAN ANDREAS - UNPROGRAMMED ROAD IMPROVEMENTS	ROADWAY TYPE	E	STIMATED COST
CIP#	<u>DESCRIPTION</u>			
R-U-136	HARKINS SLOUGH ROAD FROM BUENA VISTA DRIVE TO WATSONVILLE CITY LIMIT - Improvements	COLLECTOR	\$	1,683,876
R-U-137	SHELL DRIVE, ENTIRE LENGTH - Bikeway	SELECT LOCAL	\$	224,516
R-U-138	LEE ROAD, COUNTY PORTION - Overlay	COLLECTOR	\$	280,646
R-U-139	RANCHO ROAD FROM BUENA VISTA DRIVE TO END - Overlay	SELECT LOCAL	\$	280,646
R-U-140	BEACH ROAD AND SHELL ROAD - Roadway and drainage improvements	ARTERIAL	\$	3,000,000
		2018 Estimated Cost	\$	5,469,685
		2023 Escalated Cost	\$	6,016,654
		2028 Escalated Cost	\$	6,618,319

SAN	LORENZO VALLEY - UNPROGRAMMED ROAD IMPROVEMENTS	ROADWAY TYPE	Ε	ESTIMATED COST	
CIP#	<u>DESCRIPTION</u>				
R-U-141	SAN LORENZO AVENUE FROM FELTON QUARRY TO HIGHWAY 9 - Widen shoulders	SELECT LOCAL	\$	449,034	
R-U-142	QUAIL HOLLOW ROAD FROM GLEN ARBOR ROAD TO EAST ZAYANTE ROAD - Improve shoulders	ARTERIAL	\$	1,500,000	
R-U-143	BEAR CREEK ROAD FROM HIGHWAY 9 TO DEER CREEK ROAD - Shoulder widening	ARTERIAL	\$	5,000,000	
R-U-144	IRWIN WAY, ENTIRE LENGTH- Overlay	COLLECTOR	\$	392,904	
R-U-145	QUAIL HOLLOW ROAD FROM GLEN ARBOR ROAD TO EAST ZAYANTE ROAD - Overlay	ARTERIAL	\$	1,347,101	
R-U-146	WEST ZAYANTE ROAD FROM EAST ZAYANTE ROAD TO QUAIL HOLLOW ROAD - Overlay	SELECT LOCAL	\$	1,010,326	
R-U-147	BEAR CREEK ROAD FROM HIGHWAY 9 TO 2 MILES EAST - Overlay	ARTERIAL	\$	1,347,101	
R-U-148	SCENIC WAY FROM HIGHWAY 9 TO END - Overlay	COLLECTOR	\$	336,775	
	MEMORY LANE FROM CHINA GRADE TO END - Overlay	SELECT LOCAL	\$	280,646	
	DEBBIE DRIVE FROM FAIRMONT DRIVE TO FAIRMONT DRIVE - Overlay	SELECT LOCAL	\$	280,646	
R-U-151	ALBA ROAD FROM HIGHWAY 9 TO EMPIRE GRADE ROAD - Overlay	ARTERIAL	\$	898,067	
R-U-152	RANCHO RIO ROAD FROM NEWELL CREEK ROAD TO END - Overlay	COLLECTOR	\$	336,775	
	DEBBIE COURT FROM DEBBIE WAY TO END - Overlay	SELECT LOCAL	\$	280,646	
R-U-154	MADRONA ROAD FROM HIGHWAY 9 TO SEQUOIA ROAD - Overlay	COLLECTOR	\$	336,775	
R-U-155	LOMPICO ROAD FROM LAKE BOULEVARD TO END - Overlay	ARTERIAL	\$	617,422	
R-U-156	BOULDER CREEK FROM HIGHWAY 9 TO BIG BASIN WAY - Construct 3 town entry markers	TOWN PLAN	\$	168,388	
R-U-157	KINGS CREEK ROAD - Overlay 0.67 miles of unpaved road	COLLECTOR	\$	898,067	
R-U-158	SYLVAN WAY ENTIRE LENGTH - Reconstruct	COLLECTOR	\$	449,034	
R-U-159	WEST DRIVE FROM SEQUOIA DRIVE TO END - Overlay	COLLECTOR	\$	280,646	
R-U-160	DOUBLE BOGEY AND WEST HILTON - Resurface	SELECT LOCAL	\$	514,500	
		2018 Estimated Cost		16,724,854	
		2023 Escalated Cost		18,397,339	
		2028 Escalated Cost	\$	20,237,073	

	SKYLINE - UNPROGRAMMED ROAD IMPROVEMENTS	ROADWAY TYPE	ESTIMATED COST	
CIP#	<u>DESCRIPTION</u>			
R-U-161	GLENWOOD DRIVE - Overlay, install guardrail	ARTERIAL	\$	500,000
R-U-162	BEAR CREEK ROAD FROM DEER CREEK ROAD TO SUMMIT - Shoulder widening	ARTERIAL	\$	898,067
R-U-163	MT CHARLIE ROAD - Overlay	ARTERIAL	\$	1,010,326
		2018 Estimated Cost	\$	2,408,393
		2023 Escalated Cost	\$	2,649,232
		2028 Escalated Cost	\$	2,914,155

	SOQUEL - UNPROGRAMMED ROAD IMPROVEMENTS	ROADWAY TYPE	ES	STIMATED COST
CIP#	<u>DESCRIPTION</u>			
R-U-164	NORTH RODEO GULCH ROAD FROM 0.5 MILES NORTH OF URBAN LIMIT TO PM 0.6 - Overlay	COLLECTOR	\$	280,646
R-U-165	NORTH RODEO GULCH ROAD FROM PM 0.6 TO PM 2.0 - Overlay	COLLECTOR	\$	841,938
R-U-166	NORTH RODEO GULCH ROAD FROM PM 2.0 TO Soquel Drive - Overlay	COLLECTOR	\$	841,938
R-U-167	SOUTH RODEO GULCH ROAD FROM SOQUEL DRIVE TO END - Overlay	COLLECTOR	\$	336,775
R-U-168	ORCHARD STREET FROM SOQUEL DRIVE TO END - Improvements	SELECT LOCAL	\$	900,000
R-U-169	CENTER STREET FROM E WALNUT STREET TO SOQUEL DRIVE - Improvements	SELECT LOCAL	\$	750,000
R-U-170	CENTER STREET FROM SOQUEL DRIVE TO BRIDGE STREET - Improvements	SELECT LOCAL	\$	800,000
R-U-171	MONTEREY AVENUE FROM SOQUEL DRIVE TO END - Improvements	SELECT LOCAL	\$	785,809
R-U-172	FAIRWAY DRIVE FROM SOQUEL DRIVE TO HAZZARD STREET - Improvements	SELECT LOCAL	\$	785,809
		2018 Estimated Cost	\$	6,322,916
		2023 Escalated Cost	\$	6,955,208
		2028 Escalated Cost	\$	7,650,729

	SUMMIT - UNPROGRAMMED ROAD IMPROVEMENTS	ROADWAY TYPE	E	STIMATED COST
CIP#	<u>DESCRIPTION</u>			
R-U-173	NORTH RODEO GULCH ROAD FROM PM 1.1 TO PM 2.1 - Overlay	ARTERIAL	\$	673,550
R-U-174	NORTH RODEO GULCH ROAD FROM MOUNTAIN VIEW ROAD TO PM 1.1 - Overlay	ARTERIAL	\$	673,550
R-U-175	NORTH RODEO GULCH ROAD FROM PM 2.1 TO PM 4.37 - Overlay	ARTERIAL	\$	1,010,326
R-U-176	OLIVE SPRINGS ROAD FROM SOQUEL SAN JOSE ROAD TO END - Overlay	SELECT LOCAL	\$	898,067
R-U-177	SUMMIT ROAD FROM SOQUEL SAN JOSE ROAD TO END - Overlay	ARTERIAL	\$	1,234,843
R-U-178	EVERGREEN LANE FROM DEERFIELD ROAD TO SUNSET LANE - Overlay	SELECT LOCAL	\$	168,388
R-U-179	SKYVIEW TERRACE FROM EVERGREEN LANE TO END - Overlay	SELECT LOCAL	\$	280,646
R-U-180	LOMA PRIETA ROAD FROM MAYMENS FLAT TO END - Widen to 16 feet and pave road	SELECT LOCAL	\$	1,683,876
		2018 Estimated Cost	\$	6,623,247
		2023 Escalated Cost	\$	7,285,572
		2028 Escalated Cost	\$	8,014,129

	2018 Estimated Cost	\$ 117,725,280
	2023 Escalated Cost	\$ 129,497,808
	2028 Escalated Cost	\$ 142,447,589

APTOS - UNPROGRAMMED ROADSIDE IMPROVEMENTS*	ROADWAY TYPE	ESTIMATED COST
CIP # DESCRIPTION		
R-U-181 SUMNER AVENUE	ARTERIAL	\$ 2,155,362
R-U-182 FREEDOM BOULEVARD	ARTERIAL	\$ 628,647
R-U-183 BONITA DRIVE	COLLECTOR	\$ 538,840
R-U-184 PINEHURST DRIVE	COLLECTOR	\$ 404,130
R-U-185 APTOS BEACH DRIVE	COLLECTOR	\$ 62,865
R-U-186 CATHEDRAL DRIVE	COLLECTOR	\$ 1,250,109
R-U-187 CLIFF DRIVE	COLLECTOR	\$ 592,725
R-U-188 CLUBHOUSE DRIVE	COLLECTOR	\$ 1,077,681
R-U-189 DOLPHIN DRIVE	COLLECTOR	\$ 197,575
R-U-190 E LEDYARD WAY	COLLECTOR	\$ 215,536
R-U-191 MAR VISTA DRIVE	COLLECTOR	\$ 269,420
R-U-192 MCGREGOR DRIVE	COLLECTOR	\$ 1,217,780
R-U-193 MESA DRIVE	COLLECTOR	\$ 474,180
R-U-194 RIO DEL MAR BOULEVARD	COLLECTOR	\$ 505,163
R-U-195 SEARIDGE ROAD	COLLECTOR	\$ 127,975
R-U-196 SPRECKELS DRIVE	COLLECTOR	\$ 121,239
R-U-197 TOWNSEND DRIVE	COLLECTOR	\$ 581,948
R-U-198 TREASURE ISLAND DRIVE	COLLECTOR	\$ 143,691
R-U-199 VALENCIA ROAD	COLLECTOR	\$ 657,385
R-U-200 VIENNA DRIVE	COLLECTOR	\$ 614,278

APTOS - UNPROGRAMMED ROADSIDE IMPROVEMENTS CONT.*	ROADWAY TYPE	ESTIMATED COST
R-U-201 TROUT GULCH ROAD	COLLECTOR	\$ 797,484
R-U-202 APTOS STREET	SELECT LOCAL	\$ 80,826
R-U-203 APTOS SCHOOL ROAD	SELECT LOCAL	\$ 202,065
R-U-204 VALENCIA STREET	SELECT LOCAL	\$ 101,032
R-U-205 BERNAL STREET	SELECT LOCAL	\$ 67,355
R-U-206 POLO DRIVE FROM SOQUEL DRIVE TO END	LOCAL	\$ 1,122,584
R-U-207 CENTER AVENUE FROM BROADWAY TO SPRECKLES DRIVE	LOCAL	\$ 1,683,876
	2018 Estimated Cost	\$ 15,891,751
	2023 Escalated Cost	\$ 17,480,927
	2028 Escalated Cost	\$ 19,229,019

Α	PTOS HILLS - UNPROGRAMMED ROADSIDE IMPROVEMENTS*	ROADWAY TYPE	E	STIMATED COST
CIP#	<u>DESCRIPTION</u>			
R-U-208	FREEDOM BOULEVARD	ARTERIAL	\$	629,175
		2018 Estimated Cost	\$	629,175
		2023 Escalated Cost	\$	692,092
		2028 Escalated Cost	\$	761,302

CA	ARBONERA - UNPROGRAMMED ROADSIDE IMPROVEMENTS*	ROADWAY TYPE	ESTIMATE COST	D
<u>CIP #</u> R-U-209	DESCRIPTION SIMS ROAD - Pedestrian Facilities	COLLECTOR	\$ 1,347,1	101
		2018 Estimated Cost	\$ 1,347,1	01
		2023 Escalated Cost	\$ 1,481,8	311
		2028 Escalated Cost	\$ 1,629,9	992

	LA SELVA - UNPROGRAMMED ROADSIDE IMPROVEMENTS*	ROADWAY TYPE		TIMATED COST
CIP#	<u>DESCRIPTION</u>			
R-U-210	MAR MONTE AVENUE FROM SAN ANDREAS ROAD TO ALTIVO AVENUE	COLLECTOR	\$	336,775
R-U-211	SAN ANDREAS ROAD	ARTERIAL	\$	305,361
			_	
		2018 Estimated Cost	\$	642,136
		2023 Escalated Cost	\$	706,350
		2028 Escalated Cost	\$	776,985

	LIVE OAK - UNPROGRAMMED ROADSIDE IMPROVEMENTS*	ROADWAY	E	STIMATED
	LIVE OAK - ON KOOKAMMED KOADOIDE IMI KOVEMENTO	TYPE		COST
CIP#	<u>DESCRIPTION</u>			
R-U-212	SOQUEL AVENUE	ARTERIAL	\$	1,481,811
R-U-213	SOQUEL DRIVE	ARTERIAL	\$	571,171
R-U-214	CAPITOLA ROAD EXTENSION	COLLECTOR	\$	425,684
R-U-215	EL DORADO AVENUE	COLLECTOR	\$	754,376
R-U-216	15TH AVENUE	COLLECTOR	\$	323,305
R-U-217	5TH AVENUE	COLLECTOR	\$	150,875
R-U-218	40TH AVENUE	COLLECTOR	\$	258,643
R-U-219	MACIEL AVENUE	COLLECTOR	\$	452,625
R-U-220	PAUL MINNIE AVENUE	COLLECTOR	\$	193,983
R-U-221	RODRIGUEZ STREET FROM CAPITOLA ROAD EXTENSION TO 7TH AVENUE	COLLECTOR	\$	878,310
R-U-222	38TH AVENUE	COLLECTOR	\$	581,948
R-U-223	THURBER LANE FROM SOQUEL DRIVE TO SEQUOIA DRIVE	COLLECTOR	\$	242,479
R-U-224	26TH AVENUE	COLLECTOR	\$	511,899
R-U-225	WINKLE AVENUE	COLLECTOR	\$	474,180
R-U-226	WEBSTER STREET	COLLECTOR	\$	204,760
R-U-227	OPAL CLIFFS DRIVE	COLLECTOR	\$	905,252
R-U-228	EAST CLIFF DRIVE FROM 9TH AVENUE TO 13TH AVENUE	ARTERIAL	\$	472,320

LIVE OAK - UNPROGRAMMED ROADSIDE IMPROVEMENTS CONT.*	ROADWAY TYPE	ESTIMATED COST
R-U-229 EAST CLIFF DRIVE FROM 17th AVENUE TO PALISADES AVENUE	ARTERIAL	\$ 724,956
R-U-230 BROMMER FROM 7TH TO CAPITOLA CITY LIMIT - Feasibility study for bikeway	ARTERIAL	\$ 205,800
R-U-231 SIDEWALK INFILL PROJECTS - Various Locations		TBD
	2018 Estimated Cost	\$ 9,814,378
	2023 Escalated Cost	\$ 10,795,815
	2028 Escalated Cost	\$ 11,875,397

PAJ	ARO VALLEY - UNPROGRAMMED ROADSIDE IMPROVEMENTS*	ROADWAY TYPE	Е	STIMATED COST
CIP#	<u>DESCRIPTION</u>			
R-U-232	BRADFORD ROAD FROM CALABASAS ROAD TO BUENA VISTA DRIVE	SELECT LOCAL	\$	1,122,584
R-U-233	GREEN VALLEY ROAD - Improvements per approved Plan Line	ARTERIAL	\$	673,550
R-U-234	AIRPORT BOULEVARD FROM GREEN VALLEY ROAD TO WATSONVILLE CITY LIMIT	ARTERIAL	\$	673,550
R-U-235	LAKEVIEW DRIVE FROM CRESTWOOD DRIVE TO MEREDITH WAY	ARTERIAL	\$	729,679
R-U-236	HOLOHAN ROAD FROM COLLEGE ROAD TO LAKEN DRIVE	HIGHWAY	\$	785,809
R-U-237	FREEDOM BOULEVARD FROM WATSONVILLE CITY LIMITS TO URBAN SERVICES LINE	ARTERIAL	\$	1,683,876
R-U-238	LAKEVIEW DRIVE, AT END - Improve access to levee	ARTERIAL	\$	224,516
	COFFEY LANE, ENTIRE LENGTH	SELECT LOCAL	\$	308,710
R-U-240	EMME LANE, ENTIRE LENGTH	SELECT LOCAL	\$	336,775
R-U-241	LONE PINE AVENUE, ENTIRE LENGTH	SELECT LOCAL	\$	392,904
R-U-242	MANFRE ROAD, ENTIRE LENGTH	SELECT LOCAL	\$	1,347,101
R-U-243	MEMORIAL AVENUE, ENTIRE LENGTH	SELECT LOCAL	\$	336,775
R-U-244	MONUMENT AVENUE, ENTIRE LENGTH	SELECT LOCAL	\$	392,904
R-U-245	MINTO ROAD, SOUTH SIDE, ENTIRE LENGTH	SELECT LOCAL	\$	673,550
R-U-246	AMESTI ROAD	COLLECTOR	\$	280,646
		2018 Estimated Cost		9,962,933
		2023 Escalated Cost	\$	10,959,227
		2028 Escalated Cost	\$	12,055,149

	SAN LORENZO VALLEY - UNPROGRAMMED ROADSIDE IMPROVEMENTS*	ROADWAY TYPE	Ë	STIMATED COST
CIP#	<u>DESCRIPTION</u>			
R-U-247	MARION AVENUE, Quail Hollow Road to school	COLLECTOR	\$	392,904
R-U-248	LAUREL STREET and LOMOND STREET, Highway 236 to Highway 9	SELECT LOCAL	\$	505,163
R-U-249	FELTON, downtown - Improvements per town plan	TOWN PLAN	\$	3,367,752
R-U-250	BOULDER CREEK, downtown - Improvements per town plan	TOWN PLAN	\$	2,806,461
R-U-251	GLEN ARBOR ROAD AND QUAIL HOLLOW ROAD FROM HIGHWAY 9 TO MARION AVENUE	ARTERIAL	\$	449,034
R-U-252	MAIN STREET FROM MILL STREET TO HIGHWAY 9	COLLECTOR	\$	449,034
R-U-253	MAIN STREET FROM HIGHWAY 9 TO POST OFFICE	COLLECTOR	\$	449,034
R-U-254	FELTON, three locations - Install Felton entry signs per town plan	TOWN PLAN	\$	56,129
R-U-255	GRAHAM HILL ROAD, East Zayante Road to Roaring Camp - Sidewalks, bike lanes and new bridge	ARTERIAL	\$	2,806,461
		2018 Estimated Cost	\$	11,281,971
		2023 Escalated Cost	\$	12,410,169
		2028 Escalated Cost	\$	13,651,185

	SOQUEL - UNPROGRAMMED ROADSIDE IMPROVEMENTS*	ROADWAY TYPE	E	STIMATED COST
CIP#	<u>DESCRIPTION</u>			
R-U-256	41ST AVENUE, north of Hwy 1	ARTERIAL	\$	436,379
R-U-257	PORTER STREET	ARTERIAL	\$	654,568
R-U-258	SOQUEL SAN JOSE ROAD	ARTERIAL	\$	818,210
R-U-259	MAIN STREET, south of Soquel Drive	COLLECTOR	\$	610,930
R-U-260	RODEO GULCH ROAD	COLLECTOR	\$	436,379
R-U-261	PORTER GULCH ROAD	COLLECTOR	\$	436,379
R-U-262	CENTER STREET	SELECT LOCAL	\$	654,568
R-U-263	SOQUEL DRIVE FROM OCEAN HONDA TO 41ST AVENUE	ARTERIAL	\$	200,000
R-U-264	SOQUEL DRIVE AT VARIOUS LOCATIONS	ARTERIAL	\$	1,000,000
R-U-265	SOQUEL DRIVE FROM MATTISON LANE TO 41ST AVENUE	ARTERIAL	\$	750,000
		2018 Estimated Cost	\$	5,997,413
		2023 Escalated Cost	\$	6,597,154
		2028 Escalated Cost	\$	7,256,870

	SUMMIT - UNPROGRAMMED ROADSIDE IMPROVEMENTS*	ROADWAY TYPE	E	STIMATED COST
<u>CIP #</u> R-U-266	DESCRIPTION  BRANCIFORTE DRIVE FROM GRANITE CREEK ROAD TO HAPPY VALLEY ROAD - Improve shoulders	ARTERIAL	\$	2,000,000
		2018 Estimated Cost	\$	2,000,000
		2023 Escalated Cost	\$	2,200,000
		2028 Escalated Cost	\$	2,420,000

	2018 Estimated Cost	\$ 57,566,859
COUNTYWIDE UNPROGRAMMED ROAD IMPROVEMENTS	2023 Escalated Cost	\$ 63,323,545
	2028 Escalated Cost	\$ 69,655,899

<sup>\*</sup>Roadside Improvements may include curb, gutter, sidewalk, street trees, and drainage improvements.

Unprogrammed Road and Roadside Improvements last updated by CPI in 2018.

	FREEDOM COUNTY SANITATION DISTRICT UNPROGRAMMED PROJECTS	JURISDICTION	E	STIMATED COST
CIP # SW-U-5 SW-U-9 SW-U-10	DESCRIPTION  Behlar Road Sewer Replacement Freedom Sewer Manhole Rehabilitation Pauline Pump Station Generator	4TH DISTRICT 2ND/4TH DISTRICT 2ND DISTRICT	\$ \$ \$	1,220,000 260,000 200,000
		2020 Estimated Cost	\$	1,680,000
		2025 Escalated Cost	\$	1,848,000
		2030 Escalated Cost	\$	2,032,800

	RECYCLING AND SOLID WASTE UNPROGRAMMED PROJECTS	JURISDICTION	ESTIMATED COST
CIP#	<u>DESCRIPTION</u>		
RL-U-6	Transfer Station at Buena Vista	2ND DISTRICT	\$26,000,000
RL-U-7	Buena Vista Storm Water Pond(s)	2ND DISTRICT	\$2,000,000
RL-U-8	Buena Vista Various Stormwater Improvements	2ND DISTRICT	\$1,200,000
RL-U-9	Ben Lomond Various Stormwater Improvements	5TH DISTRICT	\$500,000
RL-U-10	Buena Vista Facility Maintenance (Various)	2ND DISTRICT	\$1,000,000
RL-U-11	Ben Lomond Facility Maintenance (Various)	5TH DISTRICT	\$1,000,000
		2020 Estimated Cost	\$31,700,000
		2025 Escalated Cost	\$35,480,000
		2030 Escalated Cost	\$39,638,000

DAVENPORT COUNTY SANITATION DISTRICT UNPROGRAMMED PROJECTS	JURISDICTION	ESTIMATED COST
CIP # DESCRIPTION SW-U-11 Davenport Water Tank Rehabilitation Project	3RD DISTRICT	\$ 138,500
	2020 Estimated Cost	\$ 138,500
	2025 Escalated Cost	\$ 152,350
	2030 Escalated Cost	\$ 167,585

	UNPRO	OGRAMMED PARKS PROJECTS: PARKS FUT	URE NEE	DS LIST		
AREA PARK		DESCRIPTION	CIP#	CATEGORY	E	STIMATED COST
Aptos	Aptos Beaches	Aptos Area Beaches - Regional Park Development	P-U-34	Improvements	\$	564,000
Aptos	Aptos Creek Park	Aptos Creek Park - Neighborhood Park Planning And Development	P-U-35	New Park Development	\$	541,000
Aptos	Aptos Jr High School Park	Aptos Junior High School Park - Neighborhood Park Development	P-U-36	New Park Development	\$	79,000
Aptos	Jennifer/Haas Park	Jennifer/Haas Park - Land Acquisition	P-U-37	Acquisition	\$	2,255,900
Aptos	Jennifer/Haas Park	Jennifer/Haas Park - Park Development	P-U-38	New Park Development	\$	789,600
Aptos	Mar Vista School Park	Mar Vista School Park - Park Development	P-U-39	New Park Development	\$	169,200
Aptos	Polo Ground Park	Complete Parking Lot	P-U-40	Improvements	\$	54,100
Aptos	Polo Ground Park	Polo Grounds - Neighborhood Park Development	P-U-41	Future Phase Park Development	\$	564,000
Aptos	Polo Ground Park	Polo Grounds - Community Park Development	P-U-42	Future Phase Park Development	\$	7,218,900
Aptos	Porter Sesnon Park	Porter Sesnon Park - Land Acquisition	P-U-43	Acquisition	\$	1,945,700
Aptos	Porter Sesnon Park	Porter Sesnon Park - Land Acquisition	P-U-44	Acquisition New Park	\$	3,891,400
Aptos	Porter Sesnon Park	Porter Sesnon Park - Park Development	P-U-45	Development	\$	676,800
Aptos	Porter Sesnon Park	Porter Sesnon Park - Park Development	P-U-46	New Park Development	\$	1,128,000
Aptos Hills	Aptos High School Park	Aptos High School Park - Community Park Development	P-U-47	New Park Development	\$	77,300
Aptos Hills	Bert Scott Estate	Bert Scott Park - Neighborhood Park Development	P-U-48	New Park Development	\$	441,500
Aptos Hills	Castro Adobe	Castro Adobe	P-U-49	Improvements	\$	551,800
Aptos Hills	Freedom Blvd Park	Freedom Blvd Park - Land Acquisition	P-U-50	Acquisition New Park	\$	2,207,400
Aptos Hills	Freedom Blvd Park	Freedom Blvd Park - Park Development	P-U-51	Development New Park	\$	772,600
Aptos Hills	Freedom Lake	Freedom Lake - Park Development	P-U-52	Development	\$	551,800
City of Santa Cruz	Emeline Campus- Lot Next To Bldg K	Clean Up & Repurpose	P-U-53	Improvements	\$	64,900
City of Santa Cruz	Government Center	Repurpose South Lawn	P-U-54	Improvements	\$	324,600
City of Santa Cruz	Government Center & Emeline	Replace Irrigation & Improve Landscape	P-U-55	Improvements	\$	216,400
City of Watsonville	Freedom Campus	Tree Work - Remove Stone Pine Trees (Prior To Parking Lot Work)	P-U-56	Deferred Maintenance	\$	37,900
City of Watsonville	Freedom Campus	Parking Lot: Lighting, Ada, Drainage, Paving	P-U-57	Improvements	\$	324,600
Eureka Canyon	Aldridge Lane Park	Complete Phase 2	P-U-58	Future Phase Development	\$	541,000
Eureka Canyon	Bert Scott Estate	Bert Scott Estate - Community Park Development	P-U-59	New Park Development	\$	441,500
La Selva	Place De Mer Park	Place De Mer Park - Park Development	P-U-60	New Park Development	\$	441,500
Live Oak	7th/Brommer Park	7th Avenue and Brommer Street Park - Park Development	P-U-61	New Park Development	\$	1,324,400
Live Oak	Brommer Park	Restroom & Irrigation Improvements	P-U-62	Improvements	\$	54,100
Live Oak	Cabrillo Avenue Park	Cabrillo Avenue Park - Land Acquisition	P-U-63	Acquisition New Park	\$	1,103,700
Live Oak	Cabrillo Avenue Park	Cabrillo Avenue Park - Park Development	P-U-64	Development	\$	551,800
Live Oak	Chaminade Uplands	Chaminade Uplands - Land Acquisition	P-U-65	Acquisition	\$	6,622,100
Live Oak	Chaminade Uplands	Chaminade Uplands - Park Development	P-U-66	New Park Development	\$	1,765,900
Live Oak	Coastview Drive Park	Coastview Drive Park - Land Acquisition	P-U-67	Acquisition	\$	375,300
Live Oak	Coastview Drive Park	Coastview Drive Park - Park Development	P-U-68	New Park Development	\$	143,500

UNPROGRAMMED PARKS PROJECTS: PARKS FUTURE NEEDS LIST						
AREA	PARK	DESCRIPTION	CIP#	CATEGORY	Е	STIMATED COST
Live Oak	Corcoran Beach	Corcoran Beach - Access Improvements	P-U-69	Improvements	\$	441,500
Live Oak	Floral Park	Play Area & Turf Renovation	P-U-70	Improvements or Deferred Maintenance	\$	162,300
Live Oak	Harper Street East Park	Harper Street East - Park Development	P-U-71	New Park Development	\$	662,200
Live Oak	Jose Avenue Park	Misc Fence & Bridge Repairs, Expand Gardens	P-U-72	Improvements, Deferred Maintenance	\$	43,300
Live Oak	Live Oak Beaches	Live Oak Area Beaches (Incl Corcoran, E. Cliff & Johann's Beaches) - Land Acquisition	P-U-73	Acquisition	\$	551,800
Live Oak	Live Oak School Park	Live Oak School - Land Acquisition	P-U-74	Acquisition	\$	189,800
Live Oak	Live Oak School Park	Live Oak School - Park Development	P-U-75	New Park Development	\$	55,200
Live Oak	Lode Street Park	Lode Street Park - Park Development	P-U-76	New Park Development	\$	231,800
Live Oak	Mattison Lane Park	Mattison Lane - Land Acquisition	P-U-77	Acquisition	\$	2,207,400
Live Oak	Mattison Lane Park	Mattison Lane - Park Development	P-U-78	New Park Development	\$	772,600
Live Oak	Moran Lake Park	Beach & Roadway Repairs	P-U-79	Improvements	\$	59,500
Live Oak	Portola Drive/Rodeo Gulch Park	Portola Drive/Rodeo Gulch Park - Land Acquisition	P-U-80	Acquisition	\$	551,800
Live Oak	Portola Drive/Rodeo Gulch Park	Portola Drive/Rodeo Gulch Park - Park Development	P-U-81	New Park Development	\$	717,400
Live Oak	Santa Cruz Garden Park	Katherine Lane - (Santa Cruz Garden) Park Development	P-U-82	Future Phase Park Development	\$	165,600
Live Oak	Simpkins Family Swim Center	Install Exercise Equipment	P-U-83	Improvements	\$	54,100
Live Oak	Simpkins Family Swim Center	Replace Roof	P-U-84	Deferred Maintenance	\$	324,600
Live Oak	Simpkins Family Swim Center	Winter Cover Warm Water Pool	P-U-85	Improvements	\$	1,082,000
Live Oak Live Oak	Sunny Cove Beach Twin Hills Park	Sunny Cove Beach - Access Improvements Twin Hills Park - Land Acquisition	P-U-86 P-U-87	Improvements Acquisition	\$ \$	1,103,700 220,700
Live Oak	Twin Hills Park	Twin Hills Park - Park Development	P-U-88	New Park Development	\$	220,700
Live Oak	Twin Lakes Park	Drainage and Fencing	P-U-89	Improvements	\$	21,600
Live Oak	Winkle Farm Park	Rental Houses Repairs (Roof/Paint/Windows) and Demolish Barn	P-U-90	Deferred Maintenance	\$	54,100
Live Oak	Winkle Farm Park	Winkle Farm - (Phase II) Park Development	P-U-91	Future Phase Park Development	\$	441,500
multiple	_Multiple Sites	Install Exercise Equipment	P-U-92	Improvements	\$	108,200
multiple	Tree Inventory & Maintenance Plan	Create Tree Inventory & Maintenance Plan For All Parks	P-U-93	Improvements	\$	108,200
North Coast	North Coast Beaches	Northcoast Beaches Plan Implementation (Scott Creek Restroom, Etc.)	P-U-94	Improvements	\$	1,103,700
North Coast	Greyhound Rock Beach Access	Site Improvements and Coastal Trail Development	P-U-33	Improvements, New Trail Development	\$	1,460,000
Pajaro Valley	Misc. School Sites	Misc. School Sites	P-U-95	Improvements	\$	1,103,700
Pajaro Valley	Pinto Lake Park	Pinto Lake - Park Development	P-U-96	Future Phase Park Development	\$	2,759,200
Pajaro Valley	South County Park (Assume 3 Acres)	Acquisition, Design, Development	P-U-97	Acquisition, New Park Development	\$	6,816,800
Salsipuedes	Salsipuedes Park	Neighborhood/Community Park - Land Acquisition	P-U-98	Acquisition	\$	2,207,400
Salsipuedes	Salsipuedes Park	Neighborhood/Community Park - Park Development	P-U-99	New Park Development	\$	2,207,400

	UNPRO	OGRAMMED PARKS PROJECTS: PARKS FUT	TURE NEE	DS LIST		
AREA	PARK	DESCRIPTION	CIP#	CATEGORY	E	STIMATED COST
San Lorenzo	Ben Lomond Library & Wilder Hall	Buildings Repairs	P-U-100	Deferred Maintenance	\$	431,100
San Lorenzo	Ben Lomond Park	River Access Project	P-U-101	Improvements	\$	811,500
San Lorenzo	Ben Lomond Park	Ben Lomond River Park - Neighborhood Park Expansion Land Acquisition	P-U-102	Acquisition	\$	242,800
San Lorenzo	Ben Lomond Park	Ben Lomond River Walk - Neighborhood Park Land Acquisition	P-U-103	Acquisition	\$	27,600
San Lorenzo	Boulder Creek Junction Park	Boulder Creek Junction Park - (Downtown, Boulder Creek Recreation District)	P-U-104	New Park Development	\$	27,100
San Lorenzo	Felton Covered Bridge Park	Restroom	P-U-105	Improvements	\$	270,500
San Lorenzo	Felton Covered Bridge Park	Felton - Equestrian Improvements Per Village Plan	P-U-106	Improvements	\$	5,500
San Lorenzo	Highlands Park	Highlands Park - Reconfigure Fields, Ada, Bleachers, Extend Road, Remove Pool, Reroof Restroom	P-U-107	Improvements	\$	1,082,000
San Lorenzo	Lompico Community Center	Lompico Community Center - Development	P-U-108	New Park Development	\$	441,500
San Lorenzo	Miller Property	Miller Property - Master Plan and Improvements	P-U-109	New Park Development	\$	551,800
San Lorenzo	Pace Family Wilderness	Pace Family Wilderness - Park Development	P-U-110	New Park Development	\$	441,500
San Lorenzo	Quail Hollow Ranch	Replace Bridge Across Q.H. Brook	P-U-111	Deferred Maintenance	\$	432,800
San Lorenzo	Quail Hollow Ranch	Pond Dam Upgrades	P-U-112	Improvements	\$	70,300
San Lorenzo	Quail Hollow Ranch	Quail Hollow Ranch - Park Development	P-U-113	Future Phase Park Development	\$	3,311,000
San Lorenzo San Lorenzo	Wilder Hall Zayante Park	Access & Building Improvements Zayante Community Park - Land Acquisition	P-U-114 P-U-115	Improvements Acquisition	\$ \$	32,500 993,300
San Lorenzo	Zayante Park	Zayante Community Park - Development	P-U-116	New Park Development	\$	662,200
Skyline	Skyline Park	Community Park - Land Acquisition	P-U-117	Acquisition	\$	662,200
Skyline	Skyline Park	Community Park - Park Development	P-U-118	New Park Development	\$	993,300
Soquel	Anna Jean Cummings Park	Water Re-Charge Facility Improvements	P-U-119	Improvements	\$	54,100
Soquel	Anna Jean Cummings Park	Renovate Athletic Fields, Drainage, Irrigation	P-U-120	Improvements or Deferred Maintenance	\$	189,400
Soquel	The Farm Park - Future Phase	Farm Park & Community Center - Park Development	P-U-121	Future Phase Development	\$	10,878,000
unknown	Maintenance Yard	Maintenance Yard - Land Acquisition	P-U-122	Acquisition	\$	3,311,000
unknown	Maintenance Yard	Maintenance Yard - Development	P-U-123	New Park Development	\$	1,324,400
		ТО	TAL PARK	(S FUTURE NEEDS	\$	94,270,400

\*Increased by California Construction Cost Index CCCI of 3.6%

## COUNTY OF SANTA CRUZ 2020/21 CAPITAL IMPROVEMENT PROGRAM SECTION VI

# 2020/21 Capital Improvement Program County of Santa Cruz

Appendix





#### COUNTY OF SANTA CRUZ 2020/21 CAPITAL IMPROVEMENT PROGRAM

#### The County of Santa Cruz Strategic Plan 2018-2024

#### **OUR VISION**

Santa Cruz County is a healthy, safe and more affordable community that is culturally diverse, economically inclusive and environmentally vibrant.

#### **OUR MISSION**

An open and responsive government, the County of Santa Cruz delivers quality, data-driven services that strengthen our community and enhance opportunity.

#### **OUR VALUES**

The County of Santa Cruz provides services and supports partnerships built on:

Accountability Effectiveness Support Collaboration Innovation Transparency

Compassion Respect Trust

#### **FOCUS AREAS**

#### 1. Comprehensive Health & Safety

- A. HEALTH EQUITY: Promote a safe and healthy community that nurtures body and mind across all ages and social conditions.
- B. COMMUNITY SUPPORT: Provide access to food and basic support through integrated health care and social services.
- C. LOCAL JUSTICE: Increase public safety through practices, partnerships and transformative opportunities that respect victims and reduce recidivism.
- D. BEHAVIORAL HEALTH: Support residents and improve community impacts through increased access to integrated mental health, substance use disorder and health care services.

#### 2. Attainable Housing

- A. AFFORDABLE HOUSING: Partner to develop affordable housing, lower barriers to housing solutions, and access new funding sources.
- B. COMMUNITY DEVELOPMENT: Sustain and rejuvenate communities by integrating places to live, work and play.
- C. LOCAL INVENTORY: Increase and diversify housing options through smart growth programs, adaptive reuse and innovation.
- D. HOMELESSNESS: Expand services to reduce homelessness and increase housing stability.

#### 3. Reliable Transportation

- A. REGIONAL MOBILITY: Improve road infrastructure and intra-county connectivity, and enhance commuting solutions.
- B. COMMUNITY MOBILITY: Grow alternative transportation networks, and lower barriers to mobility.
- C. LOCAL ROADS: Upgrade pavement conditions and road safety for everyone.
- D. PUBLIC TRANSIT: Work to enhance functionality and promote use of public transit.

#### COUNTY OF SANTA CRUZ 2020/21 CAPITAL IMPROVEMENT PROGRAM

#### 4. Sustainable Environment

- A. OUTDOOR EXPERIENCE: Ensure access to and enhance experience in parks, open spaces, water areas and outdoor activities.
- B. NATURAL RESOURCES: Protect and restore natural resources, including water, air, forests, coastline and agricultural lands.
- C. LOCAL CONSERVATION: Support and strengthen efforts for clean air and water, conservation, renewable energy, recycling and reuse.
- D. CLIMATE CHANGE: Increase resilience to climate change impacts, including sea-level rise and changing weather patterns.

#### 5. **Dynamic Economy**

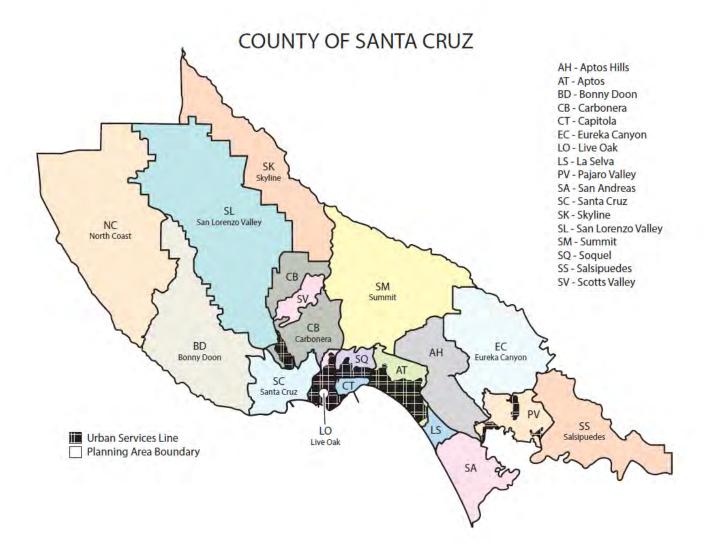
- A. REGIONAL WORKFORCE: Create opportunities to develop a quality workforce and increase family-wage jobs in support of the regional economy.
- B. COMMUNITY VITALITY: Stimulate vibrant and inclusive economies offering robust shopping, dining, cultural and gathering spaces.
- C. LOCAL BUSINESSES: Strengthen and retain small businesses and key sectors through innovation, flexibility and technology.
- D. EDUCATIONAL OPPORTUNITY: Support partnerships that promote early learning, higher education, and vocational and lifelong studies.

#### 6. Operational Excellence

- A. CUSTOMER EXPERIENCE: Provide our customers with equitable access to efficient, effective and culturally responsive services.
- B. COUNTY WORKFORCE: Attract, grow and retain a diverse, engaged and high performing County workforce that reflects our community.
- C. COUNTY INFRASTRUCTURE: Maximize and responsibly maintain County assets in support of community goals.
- D. CONTINUOUS IMPROVEMENT: Embrace innovation and continuous improvement to optimize County operations and maintain fiscal stability.

https://www.santacruzcounty.us/VisionSantaCruz.aspx

#### **COUNTY PLANNING AREAS MAP**



## COUNTY OF SANTA CRUZ FINAL 2020/21 CAPITAL IMPROVEMENT PROGRAM CIP NUMBERING SYSTEM

The 2020/21 Capital Improvement Program (CIP) project numbering system has been revised to provide easier identification of improvement projects. The new numbering system uses a three-part identifier sequence as follows:

1. Part one is the project type identifier.

Project Type	Project Identifier
County Facilities and Projects	С
County Service Areas	CSA
Flood Control and Drainage	FD
Parks	Р
Recycling and Landfill	RL
Road/Transportation	R
Sewer and Water	SW
Storm Damage Public Works	
2011 Storm Damage	S2011
2016 Storm Damage	S2016
2017 Storm Damage	S2017

2. Part two shows whether the project is currently programmed (project is included in the current budget cycles) or unprogrammed (project is not currently included due to limited or no funding available).

Project Type	Project Identifier
Programmed	Р
Unprogrammed	U

3. Part three is the unique number that is assigned to the project based on project type. This number will never change regardless of whether the project is programmed or unprogrammed.

Using the project Buena Vista Landfill Organics Processing Facility as an example, the project type is Recycling and Landfill. The project is also a programmed project. The CIP number for this project is as shown below. This project will always have the number "3" assigned to it as the third Recycling and Landfill project of the CIP numbering system.

RL-P-3

## COUNTY OF SANTA CRUZ 2020/21 CAPITAL IMPROVEMENT PROGRAM GLOSSARY

#### **DRAINAGE IMPROVEMENTS**

F & G Fish & Game F & W Fish & Wildlife

ZONE 5 Flood Control and Water Conservation District Zone 5
 ZONE 6 Flood Control and Water Conservation District Zone 6
 ZONE 7 Flood Control and Water Conservation District Zone 7
 ZONE 7A Flood Control and Water Conservation District Zone 7A
 ZONE 8 Flood Control and Water Conservation District Zone 8

RSA Redevelopment Successor Agency Funds

USDA US Department of Agriculture - Emergency Watershed Protection

#### **IMPROVEMENT TYPES**

AW Asphalt Walkway
CS Concrete Sidewalk

CCGS/W Concrete Curb, Gutter and Sidewalk

CCGS/WST Concrete Curb, Gutter, Sidewalk and Street Trees

#### **PARK IMPROVEMENTS**

**APDF** Aptos Park Dedication Fund **AHPDF** Aptos Hills Park Dedication Fund **BDPDF** Bonny Doon Park Dedication Fund Carbonera Park Dedication Fund CPDF Eureka Canyon Park Dedication Fund **ECPDF LSPDF** La Selva Beach Park Dedication Fund **LOPDF** Live Oak Park Dedication Fund **NCPDF** North Coast Park Dedication Fund

PVPDF Pajaro Valley Park Dedication Fund
SPPDF Salsipuedes Park Dedication Fund
SAPDF San Andreas Park Dedication Fund
SLPDF San Lorenzo Park Dedication Fund
SKPDF Skyline Park Dedication Fund
SOPDF Soquel Park Dedication Fund
SUPDF Summit Park Dedication Fund

APP Art in Public Places
CERTS Certificates of Participation
CSA 11 County Service Area 11

FEMA Federal Emergency Management Agency Funds

FUND 42 Fund 42

ME County Measure E Earthquake Repair Funds

ORV Off Road Vehicle Fund
PDF Park Dedication Funds
PLT Plant Acquisition Fund - Parks

RSA Redevelopment Successor Agency Funds

R-Z Roberti Z'Berg Funds

SBW State Boating and Waterways
SCC State Coastal Conservancy
SCS U. S. Soil Conservation Service

SPB State Park Bond Funds

SWCB State Wildlife Conservation Board

#### ROAD IMPROVEMENTS

300

AB2766 Air Pollution Control Grant Funds - Assembly Bill 2766
ARRA Federal American Recovery and Reinvestment Act

## COUNTY OF SANTA CRUZ 2020/21 CAPITAL IMPROVEMENT PROGRAM GLOSSARY

ATIF Aptos Transportation Improvement Fund

ATP Active Transportation Program
B&W Boating and Waterways Funding

BTA Caltrans Bicycle Transportation Account CALTRANS California Department of Transportation

CBTP Community Based Transportation Planning Funds
CSA 9 County Service Area 9 - Highway Safety and Lighting

ER Federal Emergency Relief Funds

EXCH State Match Exchange Funds Thru Caltrans
FAS Federal Aid to Secondary Road Systems
FAU Federal Aid to Urban Road Systems

FEMA Federal Emergency Management Agency Funds

FUND 42 Fund 42

HPB Highway Bridge Program

HBRR Federal Highway Bridge Reconstruction and Rehabilitation Funds

HSIP Federal Highway Safety Improvement Program

INS Insurance

IWRPIntegrated Watershed Restoration ProgramLOTIFLive Oak Transportation Improvement FundOESState Office of Emergency Services FundsPVTIFPajaro Valley Transportation Improvement FundPUCPublic Utilities Commission (Railway crossings)

ROAD (RD) County Road Fund

RSA Redevelopment Successor Agency Funds

RSTP Regional Surface Transportation Program Funds

RSTPX Regional Surface Transportation Program Exchange Funds

SR2S State Safe Routes to School Funds
SRTS Federal Safe Routes to School Funds
STIF Soquel Transportation Improvement Fund
STIP State Transportation Improvement Program
STP Federal Surface Transportation Program Funds
TDA Transportation Development Act (Bikeways)

#### **ROADSIDE IMPROVEMENTS**

ARIF Aptos Roadside Improvement Fund
CRIF Carbonera Roadside Improvement Fund

FUND 42 Fund 42

LORIF Live Oak Roadside Improvement Fund
PVRIF Pajaro Valley Roadside Improvement Fund
SRIF Soquel Roadside Improvement Fund

CRA Coastal Resources Agency

RSA Redevelopment Successor Agency Funds

PROJECT NAME	PAGE
2018 Full Depth Recycle and Overlay Project	52
2018 Measure D Resurfacing Project	35 - 36
2019 Measure D Resurfacing Project	37 - 38
2020 Measure D Resurfacing Project	39 - 40
2020 RSTP-STIP Resurfacing Projects	42
2021 Measure D Resurfacing Project	41
Agricultural Weights and Measures, Mosquito and Vector Control Office Remodel	9
Aldridge Lane Park - Park Improvements	122
Aptos Village Park Deferred Maintenance	123
Aptos Village Plan Improvements Phase I and II	62
Ben Lomond Sediment Pond Repair	85
Ben Lomond Transfer Station Lighting Retrofit Project	84
Bert Scott Estate Deferred Maintenance	124
Boulder Creek Wastewater Treatment Plant Equalization Tank and Mixer Replace	86
Brimblecom Road at San Lorenzo River Bridge Replacement	87
Brommer Park - Park Improvements	125
Buena Vista Drive Road Rehabilitation Project	63
Buena Vista Landfill Mini-Flare	64
Buena Vista Landfill Organics Processing Facility	65
Buena Vista Landfill Transfer Station	66
Capital Projects: Animal Services - Animal Shelter Renovation Project	10
Capital Projects: Highway 1 Mar Vista Bicycle and Pedestrian Overcrossing	11
Capital Projects: Library Project - Aptos Branch Library	13
Capital Projects: Library Project - Boulder Creek Branch Library	14
Capital Projects: Library Project - Felton Branch Library	15
Capital Projects: Library Project - La Selva Beach Branch Library	16
Capital Projects: Library Project - Live Oak Branch Library	17
Capital Projects: Library Project - Live Oak Library Annex	18
Capital Projects: Monterey Bay Scenic Sanctuary Trail Segments 10-11	12
Carmichael Trail Park Improvements	126
Chanticleer Park Phase 1 Improvements	127
Chanticleer Park Phase 2 Improvements	128
Coastal Ecosystem Resiliency Project for the Lower Watsonville Slough USACE Cap	67
Conference Drive at Zayante Creek Bridge Scour Mitigation	88
Davenport Drinking Water Improvements Phase III	76
Davenport Landing Restroom Replacement	129
Davenport Recycled Water Project	77
East Cliff 17th Avenue to Palisades Avenue Pedestrian Improvements	54
East Cliff Drive from 7th Avenue to 14th Avenue Pedestrian Improvements	53

PROJECT NAME	PAGE
East Zayante Road at Zayante Creek Concrete Bridge Spall repair	89
Either Way at San Lorenzo River Bridge Replacement	90
Enhanced Rainfall Monitoring Equipment X-Band Radar Facility	43
Felton Discovery Park - Park Development	130
Fern Drive at San Lorenzo River Bridge Replacement	91
Forest Hill Drive at Bear Creek Bridge Replacement	92
Freedom Lake Restoration	131
Freedom Sewer Rehabilitation Phase I	44
Freedom Sewer Rehabilitation Phase II	45
General Services Department: County Office Building Improvements	19
General Services Department: Solar Installation Project	20
Green Valley Road at Casserly Creek Tributary Bridge Replacement	46
Health Services Agency: 1060 Emeline and 1430 Freedom Blvd, Ste B Window Replace	22
Health Services Agency: 1060/1070 Emeline Various - Emeline Campus	21
Health Services Agency: 1080 Emeline Remodel - Emeline Campus	23
Health Services Agency: 1430 Freedom Boulevard, Suite D Reception	24
Health Services Agency: Behavioral Health Office Building - Freedom Campus Watsonv	25
Health Services Agency: Front Street	26
Health Services Agency: Harbor Vet Remodel (Behavioral Health Unit)	27
Health Services Agency: Various Buildings	28
Heart of Soquel Phase 2 and 3 Improvements	132
Hidden Beach Playground Replacement	133
Highland Parks Deferred Maintenance	134
Holohan Road at Highway 152 Intersection Improvements	80
La Madrona Drive Guardrail Replacement	93
La Madrona Drive, El Rancho Road and Swanton Road Guardrail Replacement	47
Larkspur Street at San Lorenzo River Bridge Replacement	94
Lompico Road at Lompico Creek Bridge Replacement	95
Los Arboles Pump Station Drainage Improvements	81
Main Street Improvements	55
Merk Road Property Roof Replacement	135
Mesa Village Park Deferred Maintenance and Park Improvements	136
Monument Avenue Sewer Extension	68
Moran Lake Park - Park Improvements	137
Ocean Street Extension Trail	138
Pajaro River Flood Risk Reduction Project Design and Construction	48
Parks 2016 and 2017 Storm Disasters	121
Pinehurst and Greenbrier Pedestrian Improvements	69
Pinto Lake Park Bike Pump Track	139

PROJECT NAME	PAGE
Pinto Lake Park Deferred Maintenance and Improvements	140
Place De Mer (CSA 2) Stair Repair	70
Pleasant Way at San Lorenzo River Bridge Replacement	96
Public Safety and Justice: Juvenile Hall Multi-Use Recreation Building	29
Public Safety and Justice: Juvenile Hall Renovation and Upgrades (Seed to Table)	30
Public Safety and Justice: Rountree Rehabilitation and Re-Entry Project	31
Public Works 2016 Storm Damage Various Projects	103
Public Works Financing Summary for Various Funds	115 - 119
Public Works March 2011 Storm Damage Various Projects	102
Public Works Storm Damage Individual Project Lists	105 - 114
Public Works Winter 2017 Storm Damage Various Projects	104
Quail Hollow Ranch Deferred Maintenance	141
Quail Hollow Road at Zayante Creek Bridge Replacement	97
Rancho Rio Avenue at Newell Creek Bridge Replacement	98
Redwood Road at Brown's Creek Tributary Bridge Replacement	71
Rio Del Mar Flats Drainage Project	72
Rockview Coastal Access Improvements	142
San Lorenzo Way at San Lorenzo River Bridge Replacement	99
Scott Park Deferred Maintenance and Improvements	143
Seacliff Village Park Phase 2 Improvements	144
Seacliff Village Park Phase 3 Improvements	145
Seascape Beach Coastal Access (via Palo Alto Stairway) Deferred Maintenance	146
Shore Trail / Beach Island Pathway Access Improvements	147
Simpkins Family Swim Center Deferred Maintenance and Improvements	148
Soquel Drive at Robertson Street Intersection Signalization	58
Soquel Drive to 41st Avenue Dedicated Right Turn Lane	56
Soquel Drive to Soquel Avenue Dedicated Right Turn Lane	57
Soquel Lions Park - Park Improvements	149
South County Parks	150
State Park Drive Improvements Seacliff Village	73
Striping and Guardrail Improvements	49
Swanton Road and Old Santa Cruz Highway Clean / Paint Steel Bridge Members	50
Swanton Road at Big Creek Bridge Replacement	78
The Farm Park Phase 2 Improvements	151
Trembley Lane Lift Station Pump Replacement/Relocation	82
Two Bar Road at Two Bar Creek Bridge Rehabilitation	100
Valencia Road at Valencia Creek and Spreckels Drive at Aptos Creek Bridge Embank	74
Veteran's Memorial Building Deferred Maintenance	152
Widen Capitola Road from 7th Avenue to 17th Avenue from Two Lanes to Four Lanes	59

PROJECT NAME	PAGE
Widen Capitola Road from Chanticleer Avenue to 30th Avenue from Two Lanes to Four	60
Willowbrook Park - Park Improvements	153

## BEFORE THE PLANNING COMMISSION OF THE COUNTY OF SANTA CRUZ, STATE OF CALIFORNIA

RESOLUTION NO. 2021-02

On the motion of Commissioner Dann duly seconded by Commissioner Shepherd the following Resolution is adopted:

A RESOLUTION OF THE PLANNING COMMISSION OF THE COUNTY OF SANTA CRUZ RECOMMENDING ADOPTION OF PROPOSED AMENDMENTS AND ADDITIONS TO THE SANTA CRUZ COUNTY CODE REGARDING PARKLAND DEDICATION, INLIEU FEES, AND TRAIL AND COASTAL ACCESS DEDICATION, DETERMINING THAT SAID AMENDMENTS AND ADDITIONS ARE CONSISTENT WITH THE GENERAL PLAN AND LOCAL COASTAL PROGRAM, AND RECOMMENDING THAT A NOTICE OF EXEMPTION BE FILED AND THAT STAFF SUBMIT THE LOCAL COASTAL PROGRAM AMENDMENTS TO THE CALIFORNIA COASTAL COMMISSION FOR CERTIFICATION

WHEREAS, the County of Santa Cruz ("County") has maintained a parkland dedication ordinance since 1973; and

WHEREAS, in 1965, the California State Legislature passed legislation to introduce Government Code Section 66477 (the Quimby Act), permitting jurisdictions to impose a requirement on developers to dedicate land and/or pay a fee in lieu of dedication for neighborhood or community park improvements; and

WHEREAS, in 1987, the Legislature introduced Government Code Sections 66000–66008, permitting jurisdictions to adopt parks and recreation development impact fees on new development to fund the associated, additional costs of providing parks and recreation capital facilities; and

WHEREAS, the County proposes to amend Santa Cruz County Code ("SCCC" or "County Code") Chapter 15.01 and Section 13.03.050 and add Chapters 15.03 and 15.05 to bring the County Code into compliance with Government Code Sections 66477 and 66000–66008, update the County's park dedication and in-lieu fees, and adopt parks and recreation development impact fees; and

WHEREAS, SCCC Chapter 15.01, Section 13.03.050, and the proposed new Chapter 15.05 are Local Coastal Program implementing ordinances; and

WHEREAS, the Planning Commission has reviewed the County's proposed County Code amendments and additions and finds that they are necessary to maintain compliance with state law, they are consistent with all elements of the County's General Plan and Local Coastal Program, and they comply with the California Coastal Act; and

WHEREAS, the adoption of these amendments and additions is not a "project" within the meaning of the California Environmental Quality Act ("CEQA") because it involves organizational or administrative activities of the County that will not result in direct or indirect physical changes in the environment under CEQA Guidelines section 15378(b)(5). Further, insofar as the proposed changes to the County Code are amendments to the Local Coastal Program Implementation Plan, the application of the proposed amendments in the coastal zone is statutorily exempt from CEQA review pursuant to CEQA Guidelines Section 15265 and the California Public Resources Code Section 21089.9;

NOW, THEREFORE, BE IT RESOLVED that the Planning Commission of the County of Santa Cruz hereby finds and determines that the foregoing recitals are adopted as findings as though set forth within the body of this resolution.

BE IT FURTHER RESOLVED that the Planning Commission recommends that proposed amendments to Santa Cruz County Code Chapter 15.01 and Section 13.03.050 and the addition of Chapter 15.05, as presented on this date, be adopted by the Board of Supervisors.

BE IT FURTHER RESOLVED that the Planning Commission determines that the proposed amendments and additions to the Santa Cruz County Code are consistent with the County General Plan and Local Coastal Program.

BE IT FURTHER RESOLVED that the Planning Commission recommends that the Board of Supervisors confirm that a Notice of Exemption is appropriate under the California Environmental Quality Act and direct staff to file a Notice of Exemption with the Clerk of the Board.

BE IT FURTHER RESOLVED that the Planning Commission recommends that the Board of Supervisors direct staff to submit the Local Coastal Program amendments to the California Coastal Commission for certification.

PASSED AND ADOPTED by the Planning Commission of the County of Santa Cruz, State of California, this <u>28th</u> day of <u>April</u>, 2021 by the following vote:

AYES:

COMMISSIONERS: Dann, Shepherd, Lazenby, Shaffer Freitas

NOES:

COMMISSIONERS: Gordin

ABSENT:

COMMISSIONERS: None

ABSTAIN:

COMMISSIONERS: None

Chairperson

ATTEST:

EST: <u>Jocslyn Drak</u>e

APPROVED AS TO FORM:

ASSISTANT COUNTY COUNSEL

cc:

County Counsel

Planning Department Parks Department